



Mariners Weather Log

Vol. 44, No. 3

December 2000



Giant rogue wave as seen from the bridge wing aboard the *SS Spray* in February 1986. The height of eye was 56 feet and the wave broke over the head of the photographer. It bent the foremast (shown) back 20 degrees. The vessel was in the Gulf Stream off Charleston, South Carolina. A long 15-foot swell was moving south from a gale over Long Island.

See http://www.ifremer.fr/metocean/conferences/freak/_waves.htm. Courtesy Captain Andy Chase, Maine Maritime Academy



Mariners Weather Log

Mariners Weather Log





U.S. Department of Commerce Norman Y. Mineta, Secretary

National Oceanic and Atmospheric Administration Dr. D. James Baker, Administrator

National Weather Service John J. Kelly, Jr., Assistant Administrator for Weather Services

> Editorial Supervisor Martin S. Baron

Editor Mary Ann Burke

The Secretary of Commerce has determined that the publication of this periodical is necessary in the transaction of the public business required by law of this department. Use of funds for printing this periodical has been approved by the director of the Office of Management and Budget through December 2000.

The Mariners Weather Log (ISSN: 0025-3367) is published by the National Weather Service, Office of Meteorology, Integrated Hydrometeorological Services Core, Silver Spring, Maryland, (301) 713-1677, Ext. 134. Funding is provided by the National Weather Service. Data is provided by the National Climatic Data Center.

Articles, photographs, and letters should be sent to:

Mr. Martin S. Baron, Editorial Supervisor Mariners Weather Log National Weather Service, NOAA 1325 East-West Highway, Room 14108 Silver Spring, MD 20910

Phone: (301) 713-1677 Ext. 134 Fax: (301) 713-1598 E-mail: martin.baron@noaa.gov

From the Editorial Supervisor

Publication of the Mariners Weather Log is coming under the National Data Buoy Center (NDBC) in Bay St. Louis, Mississippi, and my role as Editorial Supervisor will end during early 2001. I am leaving the marine program to serve as the new NOAA Weather Wire Program Leader. My successor will be announced in the next issue (April 2001). There should be no interruption to the printing schedule.

Managing the production effort for the past six years has been very rewarding. I am particularly gratified at having brought the Log back under direct National Weather Service (NWS) control. Although the Log started out in 1957 as an NWS publication, it had been produced by the National Oceanographic Data Center (another NOAA agency) for many years. As a restored NWS publication, I wanted to include more meterological information and related support materials to make it more useful. I hope this effort has been of value.

I thank the many people who contributed manuscripts, photographs, and other materials for publication. Special thanks go to Dr. Jack Beven, Dr. Bruce Parker, George Bancroft, Skip Gilham, Ramona Schreiber, Rick Kenney, and Robert Wagner, who provided articles for just about every issue. The gold medal is reserved for Mary Ann Burke, who provides editing and layout services. The production effort these past six years would not have been possible without her dedication and outstanding support.

Martin S. Baron&

Some Important Webpage Addresses

NOAA National Weather Service AMVER Program VOS Program SEAS Program Mariners Weather Log

Marine Dissemination

http://www.noaa.gov http://www.nws.noaa.gov http://www.amver.com http://www.vos.noaa.gov http://seas.nos.noaa.gov/seas/ http://www.nws.noaa.gov/om/ mwl/mwl.htm http://www.nws.noaa.gov/om/ marine/home.htm

See these webpages for further links.



Table of Contents

Our Earth and Our Sky—NOAA Celebrates 30 Years of Service
Waves and the Mariner 7
Olympia: Symbol of an Age
We Routinely Observe the Tropical Pacific
A Guide to Surface Analysis Charts

Departments:

Great Lakes Wrecks	
AMVER	
Marine Weather Review	
Technical Terms	
North Atlantic, May–August 2000	
North Pacific, May-August 2000	
Tropical Atlantic and Tropical East Pacific, May-August 2000	
Climate Prediction Center, May-August 2000	
Coastal Forecast Office News	71
VOS Program	73
VOS Cooperative Ship Reports	
Buoy Climatological Data Summary	92
Meteorological Services Observations Forecasts	



Our Earth and Our Sky-NOAA Celebrates 30 Years of Service

Dave Miller Office of Public Affairs NOAA Washington, D.C.

ctober 1970: President Richard M. Nixon was on his way to the Middle East when Egyptian President Nassar died. The Pittsburgh Steelers were putting a lot of faith in their new rookie quarterback, Terry Bradshaw. The top grossing movie of the month was Tora! Tora! Tora! And the National Oceanic and Atmospheric Administration, a new federal agency to observe, predict, and protect our environment, was born.

In a July 1970 statement to Congress, President Nixon proposed creating NOAA to serve a national need "...for better protection of life and property from natural hazards...for a better understanding of the total environment...[and] for exploration and development leading to the intelligent use of our marine resources..." On October 3, NOAA was established under the Department of Commerce. Thirty years later, NOAA still works for America every day. From providing timely and precise weather, water, and climate forecasts, to monitoring the environment, to managing fisheries and building healthy coastlines, to making our nation more competitive through safe navigation, and examining changes in the oceans, NOAA is on the front lines for America.

In hours of crisis, NOAA employees have been found issuing the tornado warnings that saved hundreds of lives from a deadly storm, flying into the eyes of hurricanes to gather information about possible landfall, fighting to free three grey whales trapped in the ice, fielding a massive scientific operation on the shores to guide the comeback from an oil spill, and monitoring by satellites the movement of hurricanes and other severe storms, volcanic ash, and wildfires that threaten communities.

NOAA is most proud of its people. "The people of NOAA make it a great, great agency!" said D. James Baker, NOAA's seventh administrator. "We cannot accomplish our mission without the creative energies of all people who bring with them different approaches, solutions, and innovations."

19th Century Beginnings

Separate pieces, each with a rich history, joined together to make NOAA the original whole earth agency. In fact, many of NOAA's components have 19th century origins.

NOAA's charting piece, which evolved into the National Ocean Service, began at the turn of the 19th century when President Thomas Jefferson, a true NOAA pioneer, established the first science agency of the United States: the Survey of the Coast. The Survey of the Coast changed



Our Earth and Our Sky *Continued from Page 4*

its name to the Coast and Geodetic Survey in 1878 to reflect the role of geodesy. Today NOS still helps people find their position on the planet by managing the National Geodetic Survey, which specifies latitude, longitude, height, scale, gravity, and orientation throughout the nation. Aviation safety, in particular the orientation of runways, depends on this system. When the Washington Monument was covered in scaffolding for renovations in 1999, NGS surveyors confirmed the height and stability of the structure. NOS has been a leader in the introduction of electronic nautical charts which, together with GPS, has enhanced the safety and efficiency of navigation on the nation's waterways.

More than a century later, NOS has evolved into the nation's principal advocate for coastal and ocean stewardship. As the trustee for 12 marine protected areas, NOAA protects National Marine Sanctuaries, which are akin to national underwater parks. Each sanctuary has a unique goal. While one may protect the breeding ground of humpback whales, for example, another preserves the remains of historical shipwrecks, and still another protects thriving coral reef colonies. Through the sanctuary program, a growing number of partners and volunteers embrace NOAA's ocean ethic-to preserve, protect, and respect our nation's marine environment.

Environmental Data and Satellite Images

Before the Revolutionary War, Thomas Jefferson acted as an unofficial weather bureau, collecting records from such distant points as Quebec and from as far west as the Mississippi. Perhaps Jefferson's data collection work inspired the Surgeon General of the Army to order hospital surgeons during the War of 1812 to take observations and keep climatological records.

OUR SEAS AND OUR SKIES



OF EXCELLENCE AT NOAA

Today, NOAA's cooperative weather observers, comprising a network of more than 10,000 National Weather Service volunteers across the country, continue the tradition of taking daily weather measurements that become part of our climate records. These records, along with other records from the NWS, U.S. Navy, U.S. Air Force, the Federal Aviation Administration, and meteorological services around the world, are housed at the National Climatic Data Center in Asheville. North Carolina. The center, the largest active archive of climate data in the world, is part of NOAA's National Environmental Satellite, Data, and Information

Service. In addition to the climate center, NESDIS also operates the National Geophysical Data Center in Boulder, Colorado, and the National Oceanographic Data Center in Silver Spring, Maryland. Scientists from around the world use data from these centers to study our environment.

NOAA's satellite operations grew out of the space program and the desire to study our earth from a vantage point high in the sky. As NOAA entered its 30th year, its satellite program celebrated the 40th anniversary of Tiros-1, the first weather satellite. In the past 40 years, NOAA's satellites have evolved from weather satellites to environmental satellites. Data are used for applications related to the oceans, coastal regions, agriculture, detection of forest fires. detection of volcanic ash, monitoring the ozone hole over the South Pole, and the space environment.

From Weather Bureau to Weather Service

When Congress transferred weather services from the Army to the new Department of Agriculture in 1890, the Weather Bureau, a new civilian weather service and ancestor of NOAA's NWS, was born. By the end of the century, the Weather Bureau published its first Washington, D.C., weather map (1895), established the first hurricane warning service (1896), and began regular kite observations (1898). Today's NWS uses complex technologies such as weather satellites, Doppler radar, automated surface observing



NOAA's 30th Anniversary

Our Earth and Our Sky Continued from Page 5

systems, sophisticated computer models, high-speed communications systems, flying meteorological platforms, and a highly-trained and skilled workforce to issue more than 734,000 weather and 850,000 river and flood forecasts, and between 45,000 and 50,000 potentially life-saving severe weather warnings annually. Last summer, the weather service deployed the Advanced Weather Interactive Processing System, the final piece of technology in a \$4.5 billion modernization program to improve climate, water, and weather products and services that help protect life and property and enhance the economy. One estimate is that the NWS's highly accurate long-range predictions for the 1997-98 El Niño episode helped California avert about \$1 billion in losses.

NWS data is a national resource. Government agencies, private companies, the media, universities, and the public all use NWS data.

Protecting Fisheries and Marine Mammals

The fishing industry has been important to the United States since its earliest days. NOAA's National Marine Fisheries Service, or NOAA Fisheries, is the direct descendant of the U.S. Commission of Fish and Fisheries, the nation's first federal conservation agency, initiated in 1871 to protect, study, manage, and restore fish. Woods Hole, Massachusetts, became home to the first marine fisheries research lab and is still home to one of NOAA's five fisheries science centers.

More than a century later, NOAA Fisheries is committed to taking a rational, scientific approach to the difficult, contentious issues of living marine resource management. As stewards, NOAA Fisheries manages for the sustainable use of living marine resources, striving to balance competing public needs and interests in the use and enjoyment of those resources while preserving their biological integrity. Two recent examples include international and domestic actions to rebuild swordfish stocks, working with both industry and conservationists; and developing an innovative, long-term strategy for restoring threatened and endangered salmon in the Pacific Northwest.

NOAA Research

In 1882 the U.S.S. Albatross, the first government research vessel built exclusively for fisheries and oceanographic research, launched both a future for NOAA's research programs and a fleet of research vessels. Today, the scientists of NOAA's Office of Oceanic and Atmospheric Research, or NOAA Research, along with their university partners, work to better understand the world in which we live. NOAA Research is where much of the work is done that results in better weather forecasts, longer warning lead times for natural disasters, new products from the sea, and a greater understanding of our climate, atmosphere, and oceans. NOAA research is done not only in what many would consider traditional laboratories, but also aboard ships, aloft in planes, and beneath the sea in the world's only undersea habitat. NOAA research tools can be as high-tech as supercomputers or as basic as rain gauges. Officers of the NOAA Corps, the smallest of the seven uniformed services of the United States, operate NOAA's fleet of research vessels and aircraft.

Legacy Continues

NOAA 30th birthday celebrations began in January at the 80th AMS Annual Meeting in Long Beach, California, and have continued throughout the year. From 19th century beginnings to 30 years as a Federal agency, NOAA has evolved into a science agency with conservation management and regulatory responsibilities. The agency looks forward to the challenges ahead while continuing to observe, monitor, and collect information about our world in a quest to both protect the environment and improve the human condition.

"As NOAA celebrates its 30th anniversary, we are thinking globally, providing the sound science and service essential to measuring, managing, and solving many of the nation's and the world's difficult environmental challenges. The choices made by society and our agency today will profoundly shape America's economic and environmental future," said Baker.\$



Waves and the Mariner

Lee S. Chesneau Marine Meteorologist Marine Prediction Center (MPC) Camp Springs, Maryland

Captain Michael Carr Faculty Maritime Institute of Technology and Graduate Studies (MITAGS) Heavy Weather Avoidance, Routing and Satellite Imagery Training Linthicum Heights, Maryland

everal famous ocean storms in the last decade have inflicted serious tragic loss of lives and ships. They have a common denominator: Waves! In the Halloween storm of 1991. made famous in the "Perfect Storm" saga, the loss of the F/V Andrea Gail and its six-man crew was from massive waves verified to be near 100 feet. In 1998, two simultaneous late October storms, one known as the APL China "Bomb" in the north Pacific. involved serious damage and loss of hundreds of containers impacting five commercial ships and was

also attributed to extreme waves. Damage estimates were in the hundreds of millions of dollars. At the same time, Category 5 Hurricane Mitch in the Caribbean caused the capsizing of the tall sailing ship **Fantome** and the loss of its 31 hands on board.

Oceanic waves fall into three categories: ripples, seas, and swells.

Waves form from energy imparted to the sea from wind force. They do not undergo deflecting forces such as the earth's rotation or the Coriolis effect. They begin as ripples when wind begins blowing across the ocean's surface. Wind force, direction, and length of time determine how waves will evolve and how large they become. As ripples form, they disappear if wind ceases, or grow into seas (wind energy producing waves that will continue even if the wind drops off). Seas will then mature as swells (seas that have moved away from their area of origin and are not related to local wind effects). Thus, wave formation and growth are dependent on:



Waves and the Mariner

Waves and the Mariner Continued from Page 7

1. Wind Strength, measured in knots using the Beaufort scale.

2. Duration, the time in hours that wind blows over an area of the ocean.

3. Fetch, the distance in nautical miles over which the wind blows.

There is a maximum wave height for each combination of wind strength, duration, and fetch. These wave conditions, when reached, are called "Fully Developed Seas" or FDS. The largest waves are frequently found in the Southern Hemisphere Oceans, where strong winds can blow over vast expanses of exposed ocean for extended periods.

Waves have four components: height, length, period, and velocity (or speed). These components are directly or indirectly related to one another.

See Figure 1 for typical wave shape. Wave tops are called crests and bottoms are called troughs. Thus wave height is the distance from trough to crest and wavelength is the distance from crest to crest or five times its period squared. The wave period is the time interval between the passage of successive crests in seconds. Wave velocity (or speed) is three times its period. Waves are not symmetrical in shape. Crests are by nature steeper and narrow than troughs, with normal sea level slightly below one-half a wave's height. For an FDS, there is a relationship between wavelength, period, and velocity (or speed). For example, an individual wave with a period of 5 seconds will have a length of 125 feet (5x5x5=125) and a speed of 15 knots (3x5=15).

Wave height is not specifically related to wave period or speed; however, its steepness (wave height divided by length or its rise over the run) is an important factor in understanding wave height. Waves will typically break when its steepness exceeds 1/7 in the open ocean. This is even more critical in ocean currents such as the Gulf Stream or the Kuroshio Current. As all mariners are aware, wave heights are not uniform. The most visible waves that the naked eye observes are Significant Wave Height (SWH). SWH is the average height of the highest one-third of the waves present in any given area. SWH for a given value in open ocean conditions allows determination or other critical wave heights:

Average Wave Height = 0.64% of SWH

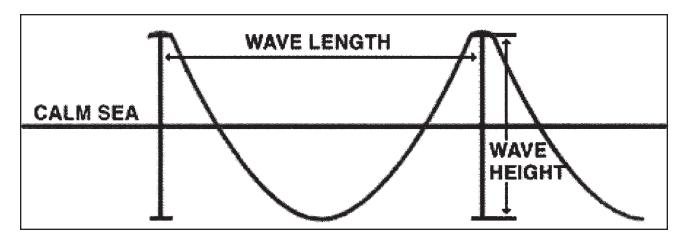


Figure 1. The four components of a wave: length, height, period, and speed. As winds produce waves over the open ocean, the larger waves will continue to grow until a Fully Developed Sea (FDS) is produced.

Fetch		BEAUFORT NUMBER																										
	3				4			5			6			7			8			9			10			11		
	т	н	Р	т	н	Р	Т	н	Р	т	н	Р	Т	н	Р	т	н	Р	·T	н	Р	т	п	Р	т	н	P .	
10 20 30 40 50	4.4 7.1 9.8 12.0 14.0	1.8 2.0 2.0 2.0 2.0 2.0	2. 1 2. 5 2. 8 3. 0 3. 2	3.7 6.2 8.3 10.3 12.4	2.6 3.2 3.8 3.9 4.0	2.4 2.9 3.3 3.6 3.8	3.2 5.4 7.2 8.9 11.0	3.5 4.9 5.8 6.2 6.5	2.8 3.3 3.7 4.1 4.4	2.7 4.7 6.2 7.8 9.1	5.0 7.0 8.0 9.0 9.8	3.1 3.8 4.2 4.6 4.8	2.5 4.2 5.8 7.1 8.4	6.0 8.6 10.0 11.2 12.2	3.4 4.3 4.6 4.9 5.2	2.3 3.9 5.2 6.5 7.7	7.3 10.0 12.1 14.0 15.7	3, 9 4, 4 5, 0 5, 4 5, 6	2.0 3.5 4.7 5.8 6.9	8.0 12.0 15.8 17.7 19.8	4. 1 5. 0 5. 5 5. 9 6. 3	1.9 3.2 4.4 5.4 6.4	10. 0 14. 0 18. 0 21. 0 23. 0	4. 2 5. 2 6. 0 6. 3 6. 7	1.8 3.0 4.1 5.1 6.1	10, 0 16, 0 19, 8 22, 5 25, 0	5.0 5.9 6.3 6.7 7.1	10 20 30 40 50
60 70 80 90 100	16, 0 18, 0 20, 0 23, 6 27, 1	2.0 2.0 2.0 2.0 2.0 2.0 2.0	3.5 3.7 3.8 3.9 4.0	14.0 15.8 17.0 18.8 20.0	4.0 4.0 4.0 4.0 4.0	4.0 4.1 4.2 4.3 4.4	12.0 13.5 15.0 16.5 17.5	6.8 7.0 7.2 7.3 7.3	4.6 4.8 4.9 5.1 5.3	10. 2 11. 9 13. 0 14. 1 15. 1	10. 3 10. 8 11. 0 11. 2 11. 4	5.1 5.4 5.6 5.8 6.0	9, 6 10, 5 12, 0 13, 0 14, 0	13. 2 13. 9 14. 5 15. 0 15. 5	5.5 5.7 6.0 6.3 6.5	8.7 9.9 11.0 12.0 12.8	17.0 18.0 18.9 20.0 20.5	6.0 6.4 6.6 6.7 6.9	8.0 9.0 10.0 11.0 11.9	21. 0 22. 5 24. 0 25. 0 26. 5	6.5 6.8 7.1 7.2 7.6	7.4 8.3 9.3 10.2 11.0	$\begin{array}{c} 25.\ 0\\ 26.\ 5\\ 28.\ 0\\ 30.\ 0\\ 32.\ 0\end{array}$	7.0 7.3 7.7 7.9 8.1	7.0 7.8 8.6 9.5 10.3	$\begin{array}{r} 27.5\\ 29.5\\ 31.5\\ 34.0\\ 35.0 \end{array}$	7.5 7.7 7.9 8.2 8.5	60 70 80 90 100
120 140 160 180 200	31, 1 36, 6 43, 2 50, 0	2.0 2.0 2.0 2.0 2.0	4.2 4.5 4.9 4.9	22. 4 25. 8 28. 4 30. 9 33. 5	4.1 4.2 4.2 4.3 4.3	4.7 4.9 5.2 5.4 5.6	20.0 22.5 24.3 27.0 29.0	7.8 7.9 7.9 8.0 8.0 8.0	5.4 5.8 6.0 6.2 6.4	17.0 19.1 21.1 23.1 25.4	11.7 11.9 12.0 12.1 12.2	6.2 6.4 6.6 6.8 7.1	15.9 17.6 19.5 21.3 23.1	16. 0 16. 2 16. 5 17. 0 17. 5	6.7 7.0 7.3 7.5 7.7	14.5 16.0 18.0 19.9 21.5	21.5 22.0 23.0 23.5 23.5	7.3 7.6 8.0 8.3 8.5	13. 1 14. 8 16. 4 18. 0 19. 3	27.5 29.0 30.5 31.5 32.5	7.9 8.3 8.7 9.0 9.2	12.3 13.9 15.1 16.5 18.1	33.5 35.5 37.0 38.5 40.0	8.4 8.8 9.1 9.5 9.8	11.5 13.0 14.5 16.0 17.1	37.5 40.0 42.5 44.5 46.0	8.8 9.2 9.6 10.0 10.3	$120 \\ 140 \\ 160 \\ 180 \\ 200$
220 240 260 280 300				36.5 39.2 41.9 44.5 47.0	4.4 4.4 4.4 4.4 4.4 4.4	5.8 5.9 6.0 6.2 6.3	31. 1 33. 1 34. 9 36. 8 38. 5	8.0 8.0 8.0 8.0 8.0 8.0	6.6 6.8 6.9 7.0 7.1	27. 2 29. 0 30. 5 32. 4 34. 1	12.3 12.4 12.6 12.9 13.1	7.2 7.3 7.5 7.8 8.0	$\begin{array}{c} 25.\ 0\\ 26.\ 8\\ 28.\ 0\\ 29.\ 5\\ 31.\ 5\end{array}$	17.9 17.9 18.0 18.0 18.0	8.0 8.2 8.4 8.5 8.7	22. 9 24. 4 26. 0 27. 7 29. 0	24.0 24.5 25.0 25.0 25.0	8.8 9.0 9.2 9.4 9.5	20. 9 22. 0 23. 5 25. 0 26. 3	34. 0 34. 5 34. 5 35. 0 35. 0	9.6 9.8 10.0 10.2 10.4	19. 1 20. 5 21. 8 23. 0 24. 3	41. 5 43. 0 44. 0 45. 0 45. 0	10, 1 10, 3 10, 6 10, 9 11, 1	18. 2 19. 5 20. 9 22. 0 23. 2	47.5 49.0 50.5 51.5 53.0	10.6 10.8 11.1 11.3 11.6	220 240 260 280 300
320 340 360 380 400							40. 5 42. 4 44. 2 46. 1 48. 0	8.0 8.0 8.0 8.0 8.0 8.0	7.2 7.3 7.4 7.5 7.7	36, 0 37, 6 38, 8 40, 2 42, 2	13, 3 13, 4 13, 4 13, 5 13, 5	8.2 8.3 8.4 8.5 8.6	33. 0 34. 2 35. 7 37. 1 38. 8	18.0 18.0 18.1 18.2 18.4	8.9 9.0 9.1 9.3 9.5	30, 2 31, 6 33, 0 34, 2 35, 6	$\begin{array}{c} 25.0\\ 25.0\\ 25.0\\ 25.5\\ 26.0\end{array}$	9.6 9.8 9.9 10.0 10.2	27.6 29.0 30.0 31.3 32.5	35.5 36.0 36.5 37.0 37.0	10.6 10.8 10.9 11.1 11.2	$\begin{array}{c} 25.5\\ 26.7\\ 27.7\\ 29.1\\ 30.2 \end{array}$	45.5 46.0 46.5 47.0 47.5	11. 2 11. 4 11. 6 11. 8 12. 0	24.5 25.5 26.6 27.7 28.9	54, 0 55, 0 55, 0 55, 5 56, 0	11, 8 12, 0 12, 2 12, 4 12, 6	320 340 360 380 400
420 440 460 480 500							50, 0 52, 0 54, 0 56, 0 58, 0	8.0 8.0 8.0 8.0 8.0 8.0	7.8 7.9 8.0 8.1 8.2	43, 5 44, 7 46, 2 47, 8 49, 2	$\begin{array}{c} 13.\ 6\\ 13.\ 7\\ 13.\ 7\\ 13.\ 7\\ 13.\ 7\\ 13.\ 8\end{array}$	8.7 8.8 8.9 9.0 9.1	40.0 41.3 42.8 44.0 45.5	18.7 18.8 19.0 19.0 19.1	9.6 9.7 9.8 9.9 10.1	36, 9 38, 1 39, 5 41, 0 42, 1	$\begin{array}{c} 26.5\\ 27.0\\ 27.5\\ 27.5\\ 27.5\\ 27.5\\ 27.5\end{array}$	10. 3 10. 4 10. 6 10. 8 10. 9	33.7 34.8 36.0 37.0 38.3	37, 5 37, 5 37, 5 37, 5 37, 5 38, 0	11.4 11.5 11.7 11.8 11.9	31, 5 32, 5 33, 5 34, 5 35, 5	47.5 48.0 48.5 49.0 49.0	12. 212. 312. 512. 612. 7	$\begin{array}{c} 29.\ 6\\ 30.\ 9\\ 31.\ 8\\ 32.\ 7\\ 33.\ 9\end{array}$	56, 5 57, 0 57, 5 57, 5 57, 5 58, 0	$12.7 \\ 12.9 \\ 13.1 \\ 13.2 \\ 13.4$	420 440 460 480 500
550 600 650 700 750										53.0 56.3	13.8 13.8	9.3 9.5	48.5 51.8 55.0 58.5	19.5 1977 19.8 19.8	10. 3 10. 5 10. 7 11. 0	44. 9 47. 7 50, 3 53. 2 56. 2	27.5 27.5 27.5 27.5 27.5 27.5	$ \begin{array}{c} 11. 1 \\ 11. 3 \\ 11. 6 \\ 11. 8 \\ 12. 1 \end{array} $	41.0 43.6 46.4 49.0 51.0	38.5 39.0 39.5 40.0 40.0	12. 212. 512. 813. 113. 3	38. 2 40. 3 43. 0 45. 4 48. 0	50.0 50.0 50.0 50.5 51.0	13.0 13.3 13.7 14.0 14.2	36, 5 38, 7 41, 0 43, 5 45, 8	59, 060, 060, 060, 561, 0	13, 7 14, 0 14, 2 14, 5 14, 8	550 600 650 700 750
800 860 900 950 1000		•														59. 2	27.5	12, 3	53, 8 56, 2 58, 2	40. 0 40. 0 40. 0	13, 5 13, 8 14, 0	50, 6 52, 5 54, 6 57, 2 59, 3	51, 5 52, 0 52, 0 52, 0 52, 0 52, 0	14, 5 14, 6 14, 9 15, 1 15, 3	47.8 50.0 52.0 54.0 56.3	$\begin{array}{c} 61.5\\ 62.0\\ 62.5\\ 63.0\\ 63.0 \end{array}$	15. 0 15. 2 15. 5 15. 7 16. 0	800 850 900 950 1000

Figure 2. Table for calculating variables for wave height: the time in Hours (T) that wind must blow to generate waves of Significant Wave Height (SWH) or (H) in feet and Period (P) in seconds. Fetch is area is in nautical miles (NM).



Waves and the Mariner

Waves and the Mariner Continued from Page 8

Highest 10% of Waves = 1.29% of SWH

Extreme or Highest Waves = 1.87% of SWH

For example if SWH is 10 feet in a given area, the Average Wave Height is 6.4 feet, the highest 10% of the waves is 12.9 feet, and the Extreme or Highest Waves will be 18.7 feet.

Waves generally develop slowly and for any given wind speeds it take hours for an SWH to develop. For example, in Figure 2 (from Marine Weather, Nathaniel Bowditch, Ocean Waves section p. 116 Beaufort number), Beaufort force 8 wind (34-40 knots) requires 40 hours to generate its SWH, with unlimited fetch, of 27.5 feet. Changing any combination of wave components will increase or decrease wave height proportionally. If, for example, a Beaufort force 8 has a fetch less than 10 nautical miles, the SWH will be 7.3 feet, regardless how long the wind blows. It becomes apparent that limiting fetch is a key to limiting wave height. It is also important to note that waves rarely obtain their FDS because of

the changing wind direction and speed at any given fixed point from a moving ocean storm system. The 1991 "Halloween Storm" was an exception, as it was essentially stationary for days at a time. Normal time for a wind speed and direction coming from the same direction is 27 hours. However, a change in wind direction does not alter waves already in motion to change their direction. A wave will continue along the same path until it is refracted by shoaling (see below) or perhaps an island.

Continued on Page 19

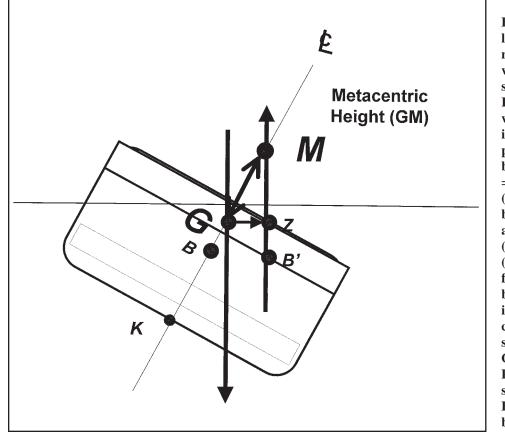


Figure 3. Waves are the limiting factor in ship motion when integrated with physical aspects of ship stability. These are Roll Period (seconds), which is a ship's stability indicator, determined prior to heading out to sea by the formula: **P** (period) $= .44 \times B \text{ (ships beam)/}$ (square root of GM). GM being the distance between a vessel's center of gravity (G) and its metacenter (M). Both G and M can be found in a ship's stability book. However, it is important to note that any change in ballasting, cargo shift, or rigging will effect GM, which in turn effects P, and a vessel's overall stability. (Reference: **Formulae for the Mariner** by Richard Plant)

The Six Degrees of Freedom for Ship Motion

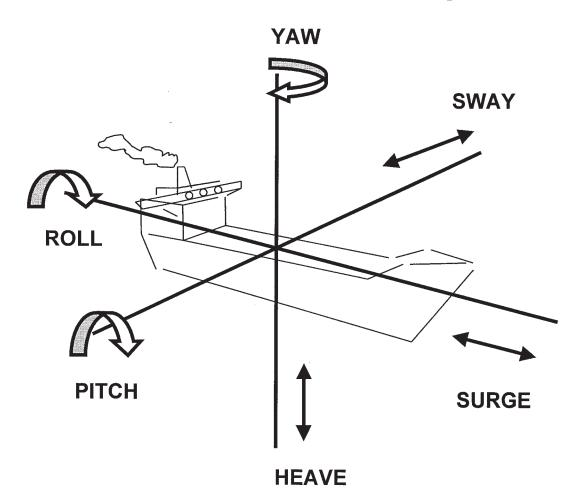
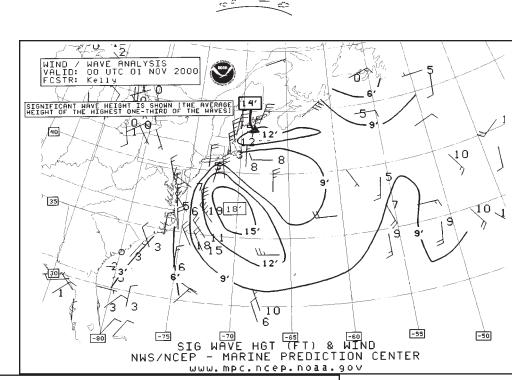


Figure 4. There are six degrees of motion for a vessel as shown. The one motion most critical is roll because it is largely influenced by cargo loading and shifting, as well as Sea State conditions. Excessive rolling will overload fittings and cause containers to be lost overboard and quickly fatigue a crew. A ship's rolling period, measured in seconds, is a direct indicator of stability. When wave period is half of a ship's roll period, synchronous rolling may occur and in rough seas this extreme rolling, in combination with a loss of water plane area and surfing, may lead to excessive vessel motion such as snap rolling or capsizing.



Waves and the Mariner

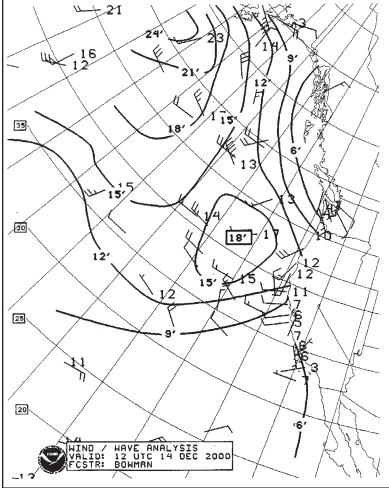


Figure 5. Regional Sea State Analysis -The Regional Seat State Analysis is broadcast on the High Frequency (HF) and Single Side Band (SSB) radiofacsimile program twice a day per ocean at 0315 UTC and 1515 UTC for the Western Atlantic and 1510 UTC and 2149 UTC for the eastern Pacific Oceans. This product is issued every three hours and available for Internet viewing. For example, the top figure is for the 0000 UTC 01 NOV 2000 western Atlantic ([TIF|GIF|B/W GIF] for Internet access) with analysis of ship synoptic reports and automated weather stations such as CMANs or buoys for sea state coded in "feet" and observed wind speed in "knots." The Regional Sea State Analysis analyzes significant wave heights (approximately 1/3 the highest waves present) as solid three feet "isopleth" or significant wave height contour intervals. Relative maximum and minimum significant wave height values are centrally depicted inside the highest "isopleth" or wave height contour.

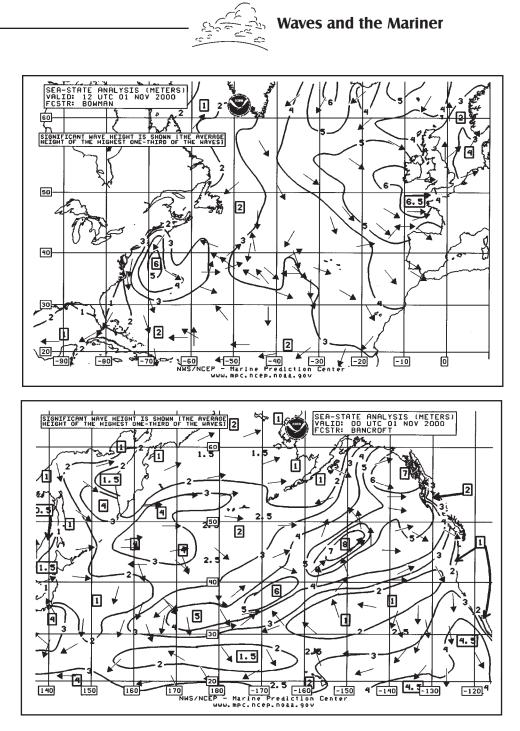


Figure 6 A and B. Sea State Analysis - This product is produced twice a day per ocean at 0310 UTC and 1759 UTC for the North Atlantic, and 0310 UTC and 1500 UTC for the North Pacific Oceans. Transmission is via HF and SSB from the U.S. Coast Guard Communications Stations at Boston, MA and Pt Reyes, CA, respectively (TIF|GIF|B/W GIF for Internet access). These products are full oceanic coverage with analysis of ship synoptic reports and automated weather stations such as CMANs for significant wave height in "meters" (the highest one-third of the waves present). The sea state analysis product depicts solid "one" meter significant wave height "isopleths" or wave height contour intervals of significant wave height. Relative maximum and minimum significant wave height values are centrally depicted and inside or adjacent to the highest "isopleth" or significant wave height contour. Primary swell direction arrows are also depicted as reported from ships participating in the Voluntary Observation Program. When viewed together with the surface analyses, the user should have a complete picture of surface weather conditions in a very timely manner.



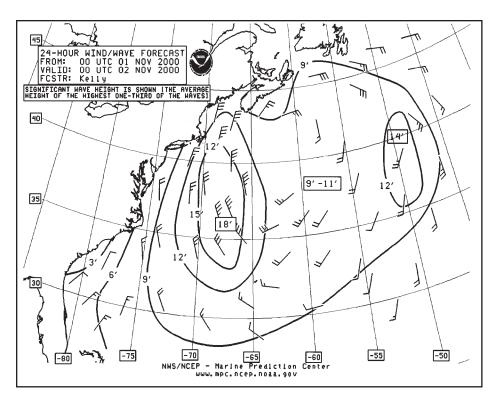


Figure 7 A and B. 24 Hour Wind/Wave Forecast - These Charts are produced twice a day from 0000 UTC and 1200 UTC forecast models for both the Atlantic and Pacific Oceans. The products are broadcast at 0815 UTC and 1915 UTC in the Atlantic and 0818 and 1943 UTC in the Pacific Oceans via HF and SSB from the U.S. Coast Guard **Communications Stations at** Boston, Massachusetts, and and Pt. Reyes, California, respectively (TIF|GIF|B/W GIF for Internet access). The products depict 24-hour forecasts of wind (increments of 5 knots) superimposed over significant wave heights depicted as "isopleths" of or

wave height contours of "3 feet" intervals. Relative maximum and minimum significant wave height values are centrally depicted and inside or adjacent to the highest "isopleth" or significant wave height contour. During appropriate weather conditions, such as "North Wall" episodes occurring along the northern wall of the Gulf Stream in the western Atlantic, substantially higher wind/wave height values are highlighted. Arrows will point to a superimposed hatched area of the Gulf Stream. The "North Wall" event is normally confined to the adjacent areas of the northern edge of the Gulf Stream. Another item that may be highlighted on the forecast is "Swell fronts" which may originate from tropical systems. These "Swell fronts" can be hazardous conditions to marine operations and those in coastal areas. A scalloped line is used to depict the front and is labeled appropriately such as "SWELL FRONT FROM HURRICANE "DEBBY." Arrows will be from the text to the leading edge of the "Swell front." Additionally, depiction of superstructure icing, displayed by a half moon with one or two lines crossing through the center, will depend on the forecast for light or heavy accumulation.

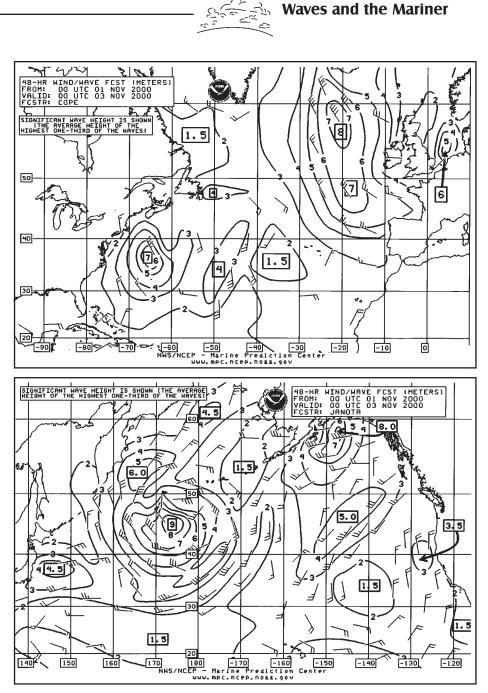


Figure 8 A and B. 48 Hour Wind/Wave Forecasts - These forecast products are generated twice daily for both the Atlantic and Pacific Oceans. The forecasts are valid at 0000 UTC and 1200 UTC for each respective forecast cycle. They are transmitted at 0905 UTC and 2005 UTC for the Atlantic and 0848 UTC and 2013 UTC for the Pacific Oceans from the U.S. Coast Guard Communications Stations at Boston, Massachusets, and Pt. Reyes, California, respectively (TIF|GIF|B/W GIF for Internet access). The products are based on the significant wave height forecast model runs from NCEP (WaveWATCH 111) and the U.S. Navy. The significant wave heights (the highest one-third of the highest waves present) are forecast cycle. The wave heights are depicted in "isopleths" or solid contours of one meter increments with relative maximum or minimum significant sea state values enclosed inside under or adjacent to the highest wave height contour. Also, the ice edge is displayed as a bold jagged line during the winter months. These products will provide a complete picture of forecast surface conditions when used in conjunction with the 48-hour surface forecasts. The 48-hour wind/wave forecasts highlight where the most significant combined sea heights prevail. Also, forecast wind speeds in five-knot increments are plotted on this chart.



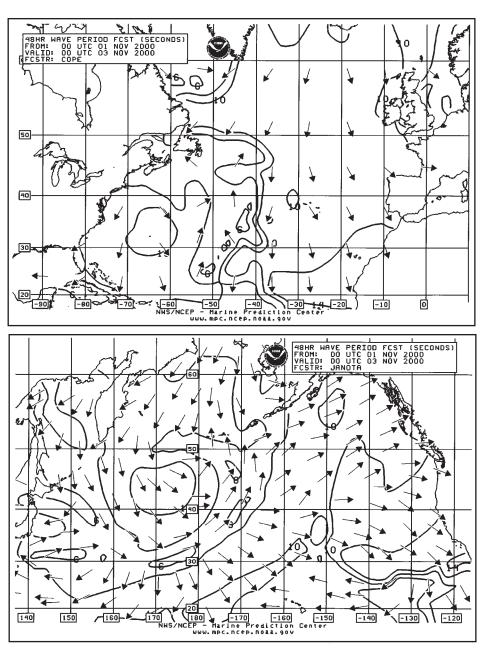


Figure 9 A and B. 48 Hour Wave Period Forecasts - These are computer-generated products and are issued twice a day from the 0000 UTC and 1200 UTC WaveWATCH 111 model forecast for both the Atlantic and Pacific Oceans. These products are transmitted at 0915 UTC and 2015 UTC in the Atlantic and 0848 UTC and 2023 UTC in the Pacific Oceans respectively via HF and SSB broadcasts (TIF|GIF|B/W GIF for Internet access). The 48hour Wave Period and Direction (Peak Period and Direction) Forecasts are manually edited, and represent "peak period" from either locally generated "wind wave" (" sea," in cases with strong local winds) or the dominant wave system ("swell") that are generated elsewhere as a "wind wave." Note that the peak period field shows discontinuities. These discontinuities can loosely be interpreted as swell fronts, although in reality many swell systems overlap at most locations and times. A swell front is the leading edge of wave periods with higher energy that typically originates and moves away from a storm center. Arrows on the 48 Hour Wave Period Forecast chart point toward the prevailing or dominate swell direction. Swell fronts that can also originate from individual wave trains that can converge along a narrow band of differing periods. The wave trains themselves travel at different speeds and thus can converge from different directions.

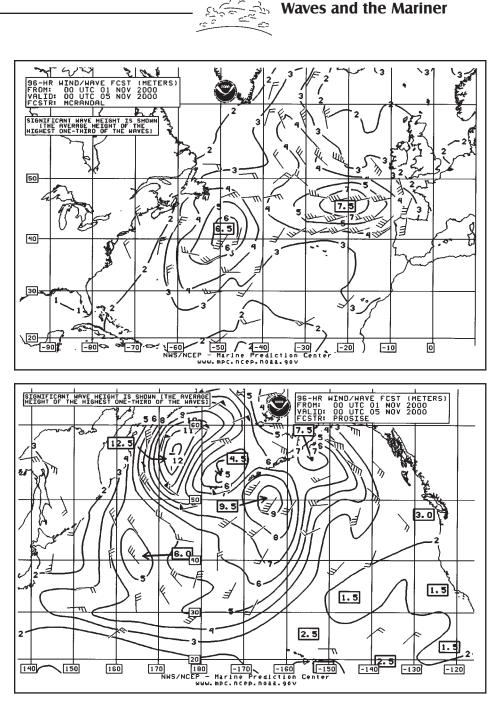


Figure 10 A and B. 96 Hour Wind/Wave Forecasts - These forecast products are generated once daily for both the Atlantic and Pacific Oceans. They are transmitted at 2055 UTC for the Atlantic and 2053 UTC for the Pacific Oceans from the U.S. Coast Guard Communications Stations at Boston, Massachusetts, and Pt. Reyes, California, respectively (TIF|GIF|B/W GIF for Internet access). The products are based on the significant wave height forecast model runs from NCEP (WaveWATCH 111) and the U.S. Navy. The "isolpleths" or wave height contours of significant wave (the average one-third of the highest waves present) are depicted in solid contours of one-meter increments with relative maximum or minimum sea state values enclosed inside or adjacent to the area of interest. Forecast wind speed in five-knot increments of 25 knots or more are superimposed on the significant wave height "isopleths" or wave height contours on this chart. Also, the ice edge is displayed as a bold jagged line during the winter months. These products will provide a complete picture of forecast surface conditions when used in conjunction with the 96-hour surface forecasts. The 96-hour wind/wave forecasts highlight where the most significant sea state heights prevail.

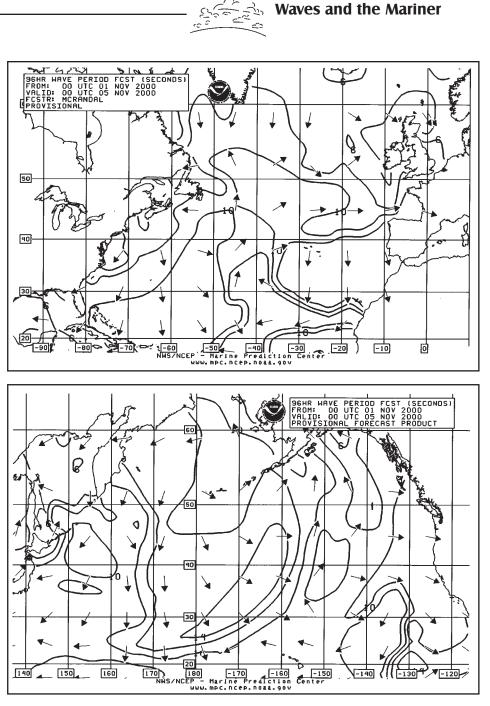


Figure 11 A and B. 96 Hour Wave Period Forecasts - These peak period and direction products are produced directly from the same computer output as the 48 Hour Wave Period Forecasts with no manual editing. The 96-hour products are experimental products. As of 20 December 2000 this 96-hour product will be produced operationally from the 1200 UTC NCEP (WaveWATCH 111) forecast model for both the Atlantic and Pacific Oceans. These forecast products are generated once daily for both the Atlantic and Pacific Oceans. They are transmitted at 2105 UTC for the Atlantic and 2103 UTC for the Pacific Oceans from the U.S. Coast Guard Communications Stations at Boston, Massachusetts and Pt. Reyes, California, respectively (TIF|GIF|B/W GIF for Internet access).



Waves and the Mariner Continued from Page 10

When waves enter shallow water. which is defined as a depth less than one-half of a wave's length, movement is slowed by contact with the bottom, thus increasing its height. This is called shoaling, and when a wave is slowed it becomes unstable and breaks. The normal ratio is 5/3 for waves to break (three feet of seas in five feet of water). A continual line of breakers is called surf. Ocean waves will often pass over a shoal and increase dramatically in size without breaking. These are called ground swells and often occur after the passage of large storms. If waves encounter an island, then its refractive effects can lead to confused, steep, and breaking waves on its lee side. It is believed that the tall ship Fantome experienced such waves in the lee of Roaton Island, off the coast of Honduras, while trying to shelter from Mitch. It is important also to note that a ship's stability and motion and response issues factor very much for safety and performance decision making (Figures 3 and 4).

MPC produces Wind and Wave Analyses and Forecasts charts available via radio facsimile High Frequency (HF) or Single Side Band (SSB) radio broadcasts from the U.S Coast Guard, Boston Massachusetts, and Point Reyes, California, as well as the website: (http://www.mpc.ncep.noaa.gov). The wave heights depicted by the

MPC are SWH (Figures 5 A/B, 6 A/B, 7 A/B, 8 A/B, and 10 A/B). These are the core products available for mariners. However, in open water it is important to remember that waves and swells travel in Great Circle paths (following the earth's curvature, not straight lines or Rhumblines). Thus waves or swells will arrive at angles that are as much as 30 degrees from a direct Rhumbline from it origins. Hurricane waves are difficult to forecast because their initiating wind fields are often not well known and they frequently have a changing fetch and direction of movement (Steve Lyons, Wave Relationship Notes: Western Region National Weather Service Workshop, Naval Postgraduate School, Monterey CA, May 2000). Thus, a mariner should realize that the direction of swells arriving at his location does not mean the direction to the storm that caused them. Wave systems often travel in wave trains or groups, which travel at half the speed of their individual waves. This is because leading waves tend to slow as they propagate out from their origins, thus allowing wave trains behind them to catch up and absorb their energy. The MPC Peak Wave Period and Direction charts (Figures 9 A/B and 11 A/B) will sometimes depict "wave front" regions. This is significant because the potential for waves in the one-tenth of the highest Waves or Extreme Waves range could possibly occur. This would not be depicted on the MPC Wind and Wave Forecast Charts

(Figures 8 A/B and 10 A/B) for the same period, as it would show SWH only.

There is also a website for National Data Buoy Center Marine Observations (http://www.ndbc. noaa.gov) which can provide real time buoy information via a telephone service called Dial-A-Buov (1-228-688-1948). Data taken within the last hour is available for some 119 moored and Coastal-Marine Automated Network (C-MAN) buoys and stations inside and nearby offshore and territorial waters of U.S. Buoys provide SWH. Period information for each buoy is also available. Using SWH and period, it is possible to determine wavelength, velocity (or speed), average wave height, the highest 10 percent, and the highest or extreme waves. Buoy reports provide additional information such as swell height, swell period, wind wave height, wind wave period, wave steepness, and average period. Steep and very steep waves have the potential of damaging or capsizing vessels. Important safety decisions can be made using this real-time accurate information. Mariners who have an interest in further improving their skills in wave height analysis and forecasting and integrating their safety decision-making are invited to inquire about the Heavy Weather Avoidance course at MITAGS with Michael Carr at 443-989-3254 or mcarr@ mitags.org. J





Olympia: Symbol of an Age

Paul DeOrsay Vice-President of Operations Independence Seaport Museum Philadelphia, Pennsylvania

lympia epitomizes the emergence of the United States and its Navy as a significant global force, at the dawn of the "American Century." Like the Statue of Liberty, she is an icon of this nation's history and present strength.

Launched in November 5, 1892, the Cruiser **Olympia** was one of the nation's first steel warships. **Olympia** played a pivotal role in many crucial world events, but she is perhaps best remembered for her role in the Battle of Manila Bay. It was onboard **Olympia** that Commodore Dewey gave the famous order, "You may fire when you are ready, Gridley."

Olympia's active career came to a close in 1921 when she sailed to France and brought the body of the Unknown Soldier home to its final resting place at Arlington National Cemetery. **Olympia** is the only vessel remaining from the

Spanish-American War and the nation's "New Navy" of the 1880s and 1890s.

More than a century later, **Olympia** remains in its original 1890s condition. The careful and responsible preservation of this uniquely important piece of history is a noble and worthwhile goal; the Independence Seaport Museum considers it a privilege to have been entrusted with the preservation of **Olympia**.

Olympia lay at the Philadelphia Naval Shipyard from 1923 until 1958, when a group of Philadelphians created the Cruiser Olympia Association to turn the ship into a museum and memorial, available to the visiting public. By 1995, the Association was experiencing financial difficulties and asked the Independence Seaport Museum to assume responsibility for the continued preservation of the ship. Independence Seaport Museum (formerly Philadelphia Maritime Museum) had just completed a \$15 million capital campaign, culminating in its major expansion and move to the banks of the Delaware River. In 1996, the Museum assumed responsibility for **Olympia** and **Becuna**, a World War II vintage submarine. The Museum, a private, non-profit corporation, receives no financial support for the ships from the Navy or any other branch of government.

Initial assessment showed **Olympia** to be amazingly complete and authentic in many ways, but also seriously deteriorated in critical areas. An additional problem presented itself in the form of numerous "restorations" carried out over the years without adequate documentation or research. The Museum has found it necessary to examine all aspects of the



Independence Seaport Museum

Olympia Continued from Page 20

ship carefully to differentiate between authentic historic fabric and sometimes fanciful reconstruction. Toward this end, a comprehensive Historic Structure Report was completed in 1999. Further, more detailed surveys of structure, fittings, furnishings, plans, photographs, and artifacts are ongoing.

The Museum's highest priority to date has been the protection of the ship: prevention of fire and flooding, new electrical and alarm systems, mooring improvements, stopping deck leaks, visitor safety measures, and the like. Artifacts have been removed from the ship to the Museum for protection and cataloging. Spaces have been cleaned and painted, and clearly alien elements (such as plywood partitions) removed. An interim interpretive program has been installed aboard, consistent with the philosophy "let the ship be the ship;" i.e., the visitor experience should be of the ship herself, not exhibitry or artifacts which were not aboard during her active career. She is again attracting and hosting visitors at the rate of nearly 100,000 per year.

Olympia needs significant repairs. Her hull plates are dangerously thin in places (she was last drydocked in 1946.) Her wood decks are completely deteriorated, and must be replaced. Her deck structures and rig are wasted, and must at the least be strengthened in order to survive. Her boilers



Admiral Dewey's 1892 cruiser *Olympia*, the sole survivor of the Spanish American War fleets and of the "New Navy" of the 1880s and 1890s. Photo courtesy of Paul DeOrsay.

and fire rooms are in very bad shape and their preservation will be problematic and expensive. The Museum is now developing estimates and defining the scope of these projects, so that the search for funding can begin.

Once the critical preservation of structure has been completed, work will proceed on the interior spaces. It is here that **Olympia** truly shines; extraordinary amounts of original equipment and fittings remain intact. It is the ultimate goal of the Museum to preserve and repair the ship so that she can truly be presented as **Olympia**, the cruiser of 1895; not a reconstruction or restoration. Current, incomplete estimates indicate that the full preservation and repair process will cost in excess of \$20 million and take nearly a decade to complete. Happily, the Independence Seaport Museum is sincerely committed to this project and fully capable of achieving these ambitious goals.

For more information on **Olympia** contact:

Independence Seaport Museum 211 S. Columbus Blvd. Philadelphia, PA 19106

Tel: 215-925-5439

www.Libertynet.org/seaport (Museum website.)

www.spanam.simplenet.com (Website with virtual tour of **Olympia.**) ໍ



Idaho Was the Worst Loss of 1897

Skip Gillham Vineland, Ontario, Canada

n hindsight, the wooden steamer **Idaho** had no business being out on Lake Erie during a fall storm. It was old and had only recently been reactivated and should have been in a sheltered location.

The ship had been built at Cleveland in 1863 and operated for many years in the package freight trade for the Western Transit Company, a subsidiary of the New York Central and Hudson Railroad. It is shown earlier in its career in a photo from the collection of the Milwaukee Public Library.

Idaho had survived many previous storms and a grounding near the Portage Ship Canal on June 8, 1891. A lack of business left her tied up at Buffalo in 1893 and the hull was reconditioned in 1897 to serve as a floating hotel for an area convention.

Due to the upgrading, **Idaho** sailed later in the year and on November 5, 1897, departed Buffalo on what proved to be the final voyage. On board was a crew of 21 sailors and about \$100,000 worth of freight for Milwaukee.



Winds of close to 60 miles per hour whipped up 25 foot waves, but the Captain pushed the old carrier past the shelter of Long Point Bay and down the lake.

Some twelve miles past the last refuge, the ship began to leak and the pumps were activated. This was only a short-term solution and, when they cut out, a bucket brigade had to keep the rising water in check. This was not the answer.

The Captain tried to turn back but was caught in the vicious trough of the seas and this put great stress on the hull, opening the seams. The anchors failed to hold the doomed laker and it drifted ashore, eventually sinking stern first.

Most of the crew abandoned ship or were washed overboard. Two elected to climb to the safety of the Crow's Nest and when the hull settled on the bottom, they remained above water. A superb display of seamanship by the crew of the passing steamer **Mariposa** plucked the two tired sailors from their perch the next afternoon. All others were lost in what proved to be the worst Great Lakes tragedy of 1897.

Skip Gillham is the author of 22 books, most related to Great Lakes ships and shipping.



We Routinely Observe the Tropical Pacific

To Forecast El Niño/La Niña and Their Influence on Climate

Dr. W. Stanley Wilson Deputy Chief Scientist, NOAA Danica Starks Office of the Chief Scientist, NOAA


Argo is the name being used for a proposed program which will depoloy a global array of 3,000 profiling floats to observe the ocean's upper layer. The name Argo stresses the close connection between observations from the floats and the Jason-1 satellite. Jason was a mythological Greek hero and Argo his ship. Together, the modern Argo and Jason will improve the scientific basis for climate observation and forecasting.

orecasting the strength and duration of El Niño and La Niña requires advance knowledge of conditions in the Tropical Pacific, particularly sea surface temperatures. Since changes in sea surface temperature depend not only on surface atmospheric conditions (such as the wind field), but also on the ocean's subsurface characteristics (such as currents, temperature, and salinity), it is necessary to have advance knowledge of those oceanic variables. The ENSO Observing System, illustrated in

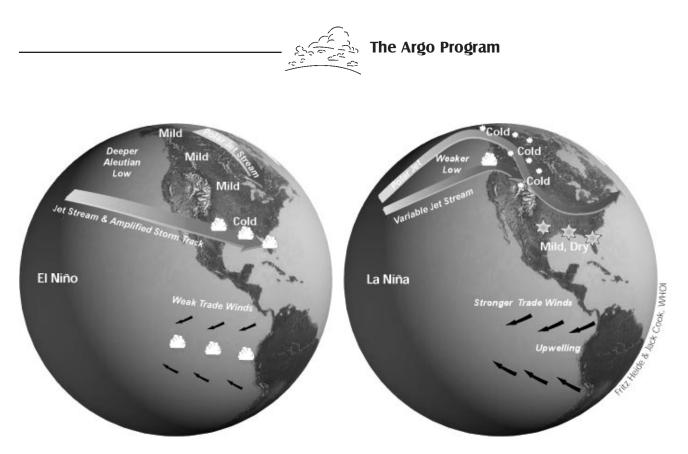
the chart on the next page, collects such data.

Collated and fed into computer models of the ocean, these data enabled NOAA's Climate Prediction Center to forecast the temperature of the sea surface in the Eastern Pacific half a year ahead. These predicted surface temperatures were key to the Center's corresponding forecasts of extreme weather conditions associated with the 1997/98 El Niño event. While El Niño caused losses of \$15 billion in the U.S., the advance warning helped to save an estimated \$1 billion in California alone.

The U.S. is not alone in experiencing such extreme weather. El Niño's effects in 1997/98 ranged from violent hurricanes off Mexico's West Coast to cropdestroying rains in East Africa and widespread fires in Indonesia. Worldwide, more than \$30 billion in damage occurred during the 1997/98 event. Thus, a reliable means of predicting El Niños and La Niñas has global implications. A global monitoring network that includes Argo will enable scientists not only to extend their El Niño/La Niña forecasts, but also to predict the effects of other phenomena. This will improve the overall accuracy of climate forecasts, and thus will contribute to the economic well-being of the world.↓



Jason 1, an altimetric satellite scheduled for launch in 2000, will measure global sea level, continuing the observations begun by TOPEX/ Poseidon in 1992. These data will complement measurements collected by the ENSO Observing System. Both are joint NASA/CNES missions.



El Niño, La Niña, and American winters. A typical El Niño involves a weakening of the Trade Winds and warming of the waters of the eastern Tropical Pacific with associated heavy rainfall. There is a more intense Aleutian Low, and the Pacific Jet Stream directs storms toward Southern California, bringing wetter, colder than normal conditions to the southern tier of the states. The region from the Great Lakes to Alaska experiences a milder winter than usual. La Niña, on the other hand, involves stronger Trade Winds, cooler waters in the eastern Tropical Pacific, and a weakened Aleutian Low. The Jet Stream crosses into the U.S. farther north, bringing wetter than normal weather to the Pacific Northwest. The region from the prairie states to Alaska experiences colder weather, while the southern tier states are warmer and drier than usual.



The ENSO Observing System collects observations of the atmosphere, the sea surface, and the upper ocean to help forecast short-term climate changes associated with El Niño and La Niña. It consists of moored buoys, coastal sea level stations, surface drifting buoys, and expendable bathythermographs deployed along the routes take by volunteer observing ships.



Marine Effects of the Memorial Day 2000 Storm in Virginia and the Northern Outer Banks of North Carolina

Neil A. Stuart Meteorologist NOAA/National Weather Service Wakefield, Virginia

n unexpectedly intense storm affected the Virginia and North Carolina coasts on 29-30 May 2000. Upper-level energy dropped southeast from the Ohio Valley on 28 May, tracking offshore Virginia and North Carolina on 29 May. As the upperlevel and surface system tracked southeast, offshore Virginia and North Carolina, the surface low pressure deepened rapidly. The rapid cyclogenesis was not forecast by computer models or area National Weather Service Forecast Offices until the evolution became apparent during the morning of 29 May, when the deepening of the surface low pressure was already occurring, and the winds were rapidly increasing.

This storm was very unusual because it rapidly strengthened while tracking southeast, through Virginia and the southern Chesapeake Bay, not northeast along the Gulf Stream, which is more typical of strong nor'easters. At 1215 UTC 28 May, water vapor satellite imagery showed the center of the upper-level energy in the Midwest U.S. (Figure 1). By 1815 UTC 28 May, visible imagery showed a comma-shaped cloud mass, associated with the upper-level energy, had tracked east to the Ohio Valley (Figure 2). Water vapor imagery indicated the upper-level energy crossed the Appalachians by 1215 UTC 29 May (Figure 3), tracked southeast and was centered over eastern Virginia and North Carolina by 1815 UTC 29 May (Figure 4).

Visible Imagery showed a welldeveloped comma-shaped system at 1815 UTC 29 May just offshore Duck, North Carolina (Figure 5). By 1215 UTC 30 May, the storm was well east of Cape Hatteras, North Carolina, seen in water vapor imagery (Figure 6).

The storm produced a wide range of effects along the coast of Virginia and northern Outer Banks of North Carolina, including tidal flooding, high seas, and stormforce winds, gusting to near hurricane force. Two fatalities were attributed to the storm, both in the James River. A 17-foot fishing boat capsized east of Hopewell, resulting in one drowning and one injury. A 16-foot fishing boat off Isle of Wight County capsized, resulting in one



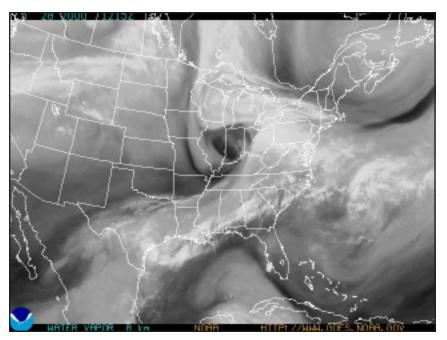


Figure 1. 28 May 2000 1215 UTC water vapor.



Figure 2. 28 May 2000 1815 UTC visible.



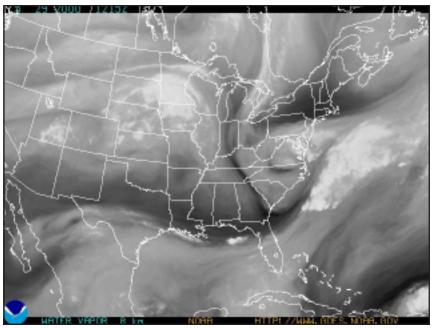


Figure 3. 29 May 2000 1215 UTC water vapor.




Figure 4. 29 May 2000 1815 UTC water vapor.






Figure 5. 29 May 2000 1815 UTC visible.




Figure 6. 30 May 2000 1215 UTC water vapor.



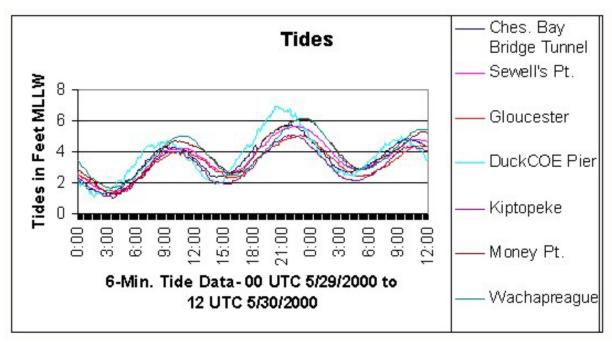


Figure 7. Tides.

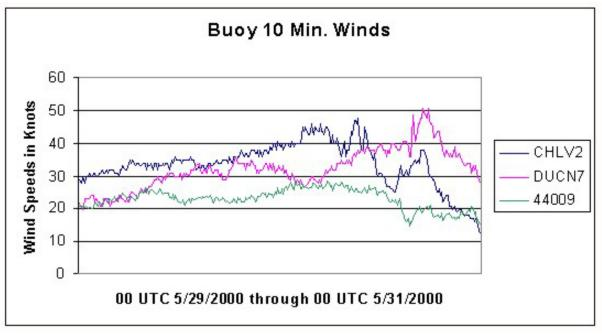


Figure 8. Buoy 10 minute winds.



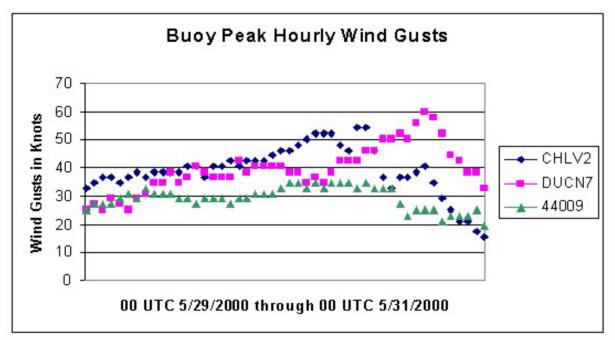


Figure 9. Buoy peak hourly winds.

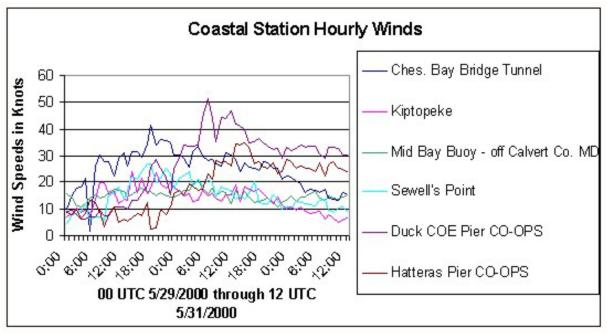


Figure 10. Coastal station hourly winds.



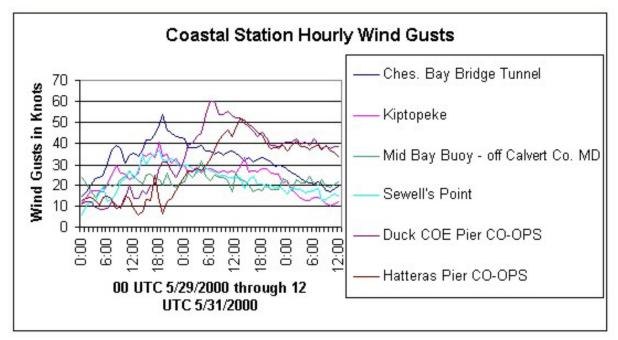


Figure 11. Coastal station hourly wind gusts.

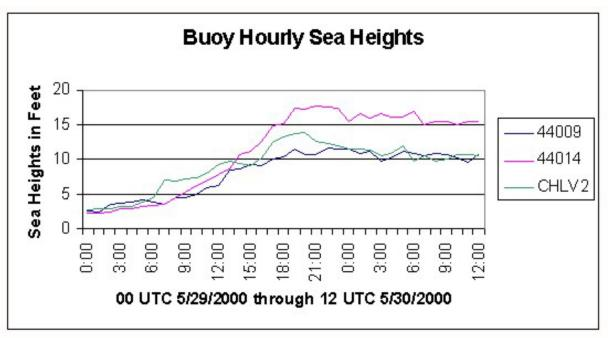


Figure 12. Buoy hourly sea heights.



Memorial Day 2000 Storm Continued from Page 25

drowning, and three treated for hypothermia. In Virginia Beach, a tree fell onto a house trailer, missing the occupant by only a few feet.

Tides across southeastern Virginia and the northern Outer Banks of North Carolina peaked between 5.1 ft MLLW at Gloucester, Virginia and 7.0 ft MLLW at Duck COE Pier (C-MAN DUCN7), North Carolina. Flood stage at Hampton Roads (5 ft MLLW) was exceeded, with Chesapeake Bay Bridge Tunnel, Sewell's Point, and Money Point peaking at 5.8 ft MLLW, 5.7 ft MLLW, and 6.1 ft MLLW, respectively (Figure 7). Wave Heights observed at Chesapeake Light Tower, Virginia Beach Buoy (44014 - False Cape), and Fenwick Island, Delaware (44009), peaked at 17.7 ft, 13.8 ft, and 11.7 ft respectively (Figure 8).

Winds associated with the storm were unusually strong. Peak 10 minute winds equaled or exceeded

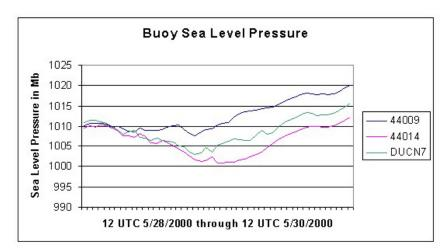


Figure 13. Buoy sea level pressure.

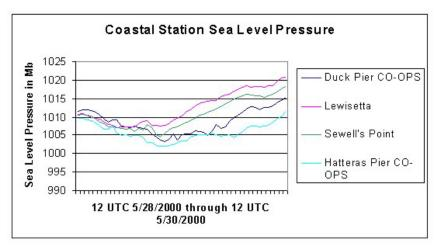


Figure 14. Coastal station sea level pressure.

storm force (48 kts) at Chesapeake Light Tower (48 kts) and Duck COE Pier (C-MAN DUCN7), North Carolina (51 kts), but not Fenwick Island, Delaware, which peaked at 28 kts (Figure 9). Peak Gusts at the buoys were 54 kts, 60 kts and 35 kts, respectively (Figure 10). Sustained hourly winds along the coast ranged from 20 kts at Mid Bay Buoy, just off Calvert County, Maryland, to 42 kts and 52 kts at Chesapeake Bay Bridge Tunnel and Duck Pier (NOS CO-OPS), North Carolina, respectively (Figure 11). Peak hourly wind gusts at coastal locations ranged from 32 kts at Mid Bay Buoy, to 52 kts at Hatteras Pier (NOS CO-OPS), North Carolina. 54 kts at Chesapeake Bay Bridge Tunnel, and 60 kts at Duck Pier (NOS CO-OPS), North Carolina (Figure 12).

The center of the storm tracked closest to the Virginia Beach Buoy (44014 - False Cape), and Duck COE Pier (C-MAN DUCN7), North Carolina; hence, the lowest sea level pressures (Figure 13) were observed at these two buoys (1001mb and 1003 mb, respectively). Hatteras Pier (NOS CO-OPS), North Carolina, observed the lowest sea-level pressure at a coastal station, with 1,002 mb (Figure 14).

Diamond Shoals Light Tower (C-MAN DSLN7) was reporting winds and sea level pressure every three hours, hence, it was not used in this storm summary. Peak 3 hourly winds were 50 kts, with gusts over 55 kts. Sea level pressure reached a minimum of 1,002 mb.↓



An Exchange in the Weather?

AMVER Looks to International Seakeepers Society for "Eyes And Ears" and a Hand on the Oceans



Rick Kenney AMVER Maritime Relations Officer United States Coast Guard

he International SeaKeepers Society was established (in cooperation with ShowBoats International Magazine) as a nonprofit organization to actively involve the vachting community in monitoring and protecting the health of the world's oceans. It has assisted in the development and deployment on private yachts, cruise ships, and other vessels of an autonomous ocean sensing and weather monitoring module to provide scientific organizations, government agencies, and vessel captains with critically important, real-time data, and to provide early detection and warning of potentially hazardous marine and weather conditions.

In partnership with the University of Miami's Rosenstiel School of Marine and Atmospheric Science (RSMAS), SeaKeepers has constructed an unobtrusive ocean and meteorological monitoring console to provide data on: current weather conditions, sea surface temperature, salinity, phytoplankton levels (ocean color), water clarity, and emerging climactic change (such as El Niño or La Niña phenomena). The equipment can also monitor and provide early warning of toxic algae blooms.

The benefits to mankind are obvious: more timely and accurate weather forecasting; improved monitoring and detection of climate change, particularly in light of global warming; improved management of global fisheries; and a comprehensive assessment of the health of the oceans. The International SeaKeepers Society has signed a formal Memorandum of Understanding with the National Oceanic and Atmospheric Administration (NOAA). Pursuant to this agreement, ocean data gathered by SeaKeepers member vachts will be transmitted to NOAA, and through NOAA to weather forecasters, government agencies, and research institutes around the world (such as the International Ocean Commission [IOC] and World Meteorological Organization [WMO]).

By the same token, participating yacht owners enjoy such benefits as: exclusive access to the SeaKeepers website with updated ocean conditions (e.g., wave heights and currents, weather forecasts, and recent marine life observations) to plan safe routes and enjoyable recreational activities; feedback on data collection activities; invitations to SeaKeepers social gatherings and scientific conferences; priority in volunteering for research voyages to areas where critical ocean data is needed; and assistance in gaining entry to marine reserves and sanctuaries.

In the never-ending quest to add even "just one more ship," and increase the effectiveness of the U.S. Coast Guard's Automated Mutual-assistance VEssel Rescue (AMVER) System, Maritime Relations Officer Rick Kenney, on a recent trip to Miami, met with the Chief Scientist on the Seakeepers Project, Professor Rod G. Zika, Ph.D., Chairman of the Marine and Atmospheric Chemistry Department at RSMAS.

Dr. Zika provided a brief on the SeaKeepers Program. He pointed out how the United Nations' designation of 1998 as the International Year of the Ocean sent a clear signal to people everywhere that government agencies and the professional scientific community alone can not reverse the deterioration of the seas. The SeaKeepers Society was established to harness the extraordinary power and vast



An Exchange in the Weather? *Continued from Page 33*

resources of the world's yachtsmen to provide a virtual armada of support to agencies and scientists in every corner of the world. The yachts provide a highly accurate, relatively low cost source of data, downloaded and transmitted via satellite, to verify the existing stream of information now being obtained by a multi-billion-dollar network of research and monitoring satellites.

Mr. Kenney could not help but to comment on the parallel situation in the realm of search and rescue (SAR), where the magnitude of the millions of square miles of ocean, assigned to the responsibility of individual nations for maritime and aviation SAR, taxes the finite resources of ships, helicopters and fixed-wing aircraft of any government. AMVER-participating ships fill in those sea areas not routinely patrolled by national SAR agencies. SeaKeeper Society yachts provide a particular bonus in that they often travel in areas even further away from the normal shipping lanes, especially during research operations, thus enhancing their value in the case of a ship or aircraft in distress.

Participation by the world's major yachts, Mr. Kenney continued, would provide rescue coordinators around the world with that many more "eyes and ears on scene," to verify the authenticity of electronic distress alerts (in view of an almost 97% accidental activation rate), thus allowing rescue coordinators to hold precious search and rescue assets in reserve for "the real thing!" The yachts themselves become ideal rescue assets in an emergency, due to their size, professional crews, excellent communications, and comprehensive medical supplies and equipment routinely carried on board.

Dr. Zika explained the SeaKeepers shipboard module, a high-tech, state-of-the-art device for accurately measuring and transmitting data on ocean conditions. It is capable of carrying a variety of sensors, including those deployed in a detached MET station to gather weather conditions (air temperature, wind speed and direction, barometric pressure, and humidity) and those encased in a "wet box" to gather data on ocean temperature, salinity, pH, oxygen, water clarity, water color, pollution levels, etc. The actual sensors deployed in any given module depend upon such factors as the size of the vessel, its cruising areas, its preexisting MET sensors, the shape and design of its hull and decks, and the scientific need for data in certain regions of the world.

The three components (sensor box, electronics box, and MET station), operating autonomously, are rack-mounted in modular design (for future upgrades), usually in the engine room. Aesthetics, of necessity, play an important role in the design and location of the equipment on the yacht. The system uses low power and voltage and a saltwater through-hull fitting. Collected data is displayed on the ship's computer and the information is sent in data bursts via Inmarsat-C satellite transmissions through COMSAT Mobile Communications earth stations. NOAA pays the cost of the satellite transmissions. Readings are used by scientists to verify groundtruth and calibrate satellite data. Ultimately, the collated data from SeaKeepers, in addition to many other sources, is used to prepare the annual, worldwide "State of the Oceans" report.

Dr. Zika noted that Tom Houston, President of the SeaKeepers Society, likes to describe the program as "one of the most dynamic public/private partnerships in the world to protect our imperiled oceans." Mr. Kenney opined that the role of the worldwide AMVER program in protecting lives and property at sea is a similarly successful public/private partnership that dates back over 40 years!

Mr. Kenney made an impassioned plea to Dr. Zika to bring AMVER's proposal for participation by the SeaKeeper Society Yachts to its Board of Directors for consideration. Position report information needed by AMVER is already contained in the data bursts provided by the member vachts, and could be extracted and routed electronically by NOAA to AMVER in a similar fashion to the AMVER/SEAS program used by merchant vessels. The lyrics of an old song say: "There'll be a change in the weather, and a change in the sea..." An exchange of SeaKeepers data with AMVER would be a positive change for everyone out on the seas. Stay tuned for developments!



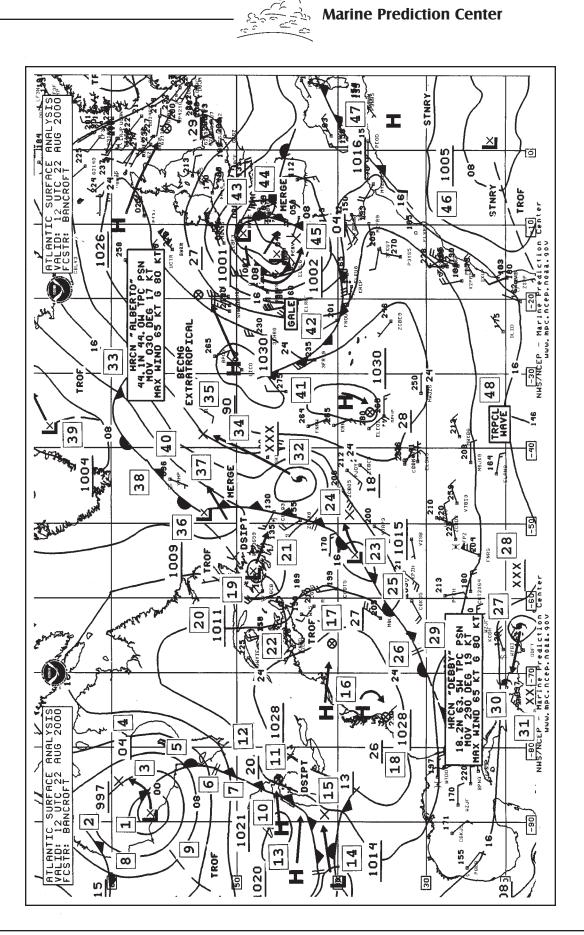
A Guide to Surface-Analysis Charts

George P. Bancroft Marine Prediction Center

The surface analysis is perhaps the most widely used chart in the marine community. Since these analyses show both the current weather situation and also serve as a forecast tool for the user, it is vitally important that the mariner understand the symbols and terminology that MPC uses on the charts.

In the example pictured here, the North Atlantic analysis is prepared for the area from 15N to 65N latitude and between 10E and 100W longitude, but is broadcast over HF radiofacsimile and posted to the Internet in two parts with 10 degrees of longitude overlap between the eastern and western parts (Parts 1 and 2). The two parts were meshed together for display. Note that MPC also issues an oceanic surface analysis for the North Pacific in two parts. The boxes in the upper left and upper right show the chart's valid time and date: 1200 UTC (noon, Greenwich time) 22 August 2000. The forecaster's name is on the line below: George Bancroft. The chart below was chosen for its variety of symbols and combination of tropical and extratropical cyclone activity.

Analyses of surface isobars (lines of equal atmospheric pressure at sea level) are shown in 4-millibar increments, with the isobars labeled every 8 mb (last two whole digits of pressure in millibars). Low and high pressure systems are depicted as "L" and "H" with an underlined pressure label nearby given in whole millibar units of 3 or 4 digits. The Marine Prediction Center also includes forecast tracks for pressure systems (denoted by arrows) and forecast positions valid 24 hours after the chart's valid time ("X" for lows and circled X's for highs, and tropical cyclone symbols). The 24-hour forecast pressures are shown near the forecast positions as the last two whole digits of pressure, underlined, or undetermined pressure "XX" for tropical cyclones. The first two digits, the 9 or 10, of the forecast pressure are left out to distinguish forecast positions from actual (synoptic) positions. If there is a 24-hour forecast of a pressure system that





Surface-Analysis Charts Continued from Page 35

was not present at analysis time, it would be labeled as "NEW".

Fronts (warm, cold, occluded, stationary) and low-pressure troughs are also shown. If a front is dissipating, it is broken into alternating pips (filled triangles or half-circles) and line segments. Fronts that are forming are depicted as broken lines of pips, without the alternating line segments. A pair of parallel line segments ("=") appears at a junction between one type of front and another. Troughs are shown as dashed lines labeled as "TROF".

As an example, the North Atlantic surface analysis is shown here. Boxed numbers have been placed adjacent to various features, and are organized as increasing from west to east. The same numbers appear below with accompanying explanations. This example follows a format similar to that found in the article *An Introduction to Surface-Analysis Charts* found in Cruising World magazine (November 2000), by Michael Carr and Lee Chesneau.

- 1. Inland low ("L") is over Hudson Bay near 57N 89.5W.
- 2. The central pressure is <u>997</u> mb.
- 3. The low has a forecast track (arrow) that takes it NE to a position near 59.5N 85W 24 hours later, marked by an "X".
- 4. The 24-hour forecast pressure is "<u>04</u>" (1004 mb).
- 5. An occluded front extends SE from the low center.

- 6. The "=" marks the transition from an occluded front to a cold front.
- 7. The cold front extends SW to near 42N 97W.
- 8. Another cold front is shown entering the NW corner of the chart.
- A low-pressure trough (labeled as "TROF") extends SW from the Hudson Bay low. This is an elongated area of relatively low pressure often accompanied by clouds, precipitation, and shifting winds.
- 10. A high-pressure center appears farther to the south ("H") near 46N 91W and has a central pressure of <u>1021</u> mb.
- 11. The high is forecast to be near 46N 84W 24 hours later, marked by a "circled X".
- The 24-hour forecast of central pressure of the high is "<u>20</u>" (1020 mb).
- 13. Another high to the west with central pressure <u>1020</u> mb is forecast to move east and dissipate ("DSIPT") within 24 hours.
- 14. Another inland low is on the west edge of the chart near 40N 98W with a central pressure of <u>1014</u> mb and a stationary front extending E from the center to 39N 85W.
- 15. The low is forecast to be near 41N 89W ("X") 24 hours later, with a forecast pressure of "<u>13</u>" (1013 mb).
- 16. Near the coast, a complex area of high pressure has centers near 41N 75W and 38N 76W, both with pressures of <u>1028</u> mb.
- 17. The northern high-pressure center is forecast to be near

40.5N 67W ("circled X") 24 hours later, with a forecast pressure of "<u>27</u>" (1027 mb).

- The southern high-pressure center is forecast to move SE initially, then curve SW, to a 24-hour forecast position near Cape Hatteras with a pressure of "<u>26</u>" (1026 mb).
- 19. A low-pressure center is shown over the island of Newfoundland.
- 20. Its central pressure is <u>1011</u> mb.
- 21. The low is forecast to move ESE and dissipate ("DSIPT") within 24 hours.
- 22. A low-pressure trough ("TROF") extends SW from the low.
- 23. Another low to the south is near 38N 54W, with a central pressure of <u>1015</u> mb.
- 24. The low is forecast to move ENE to near 39N 49W 24 hours later, with a forecast central pressure of "<u>18</u>" (1018 mb).
- 25. A stationary front extends southwest from the low to 30.5N 67W and northeast from the low center to 42N 50W.
- 26. The symbol ("=") marks the transition from a stationary front to a dissipating stationary front, which extends southwest to near Florida.
- 27. Hurricane Debby is centered near 18.2N 63.5W.
- The central pressure of Debby is shown as "<u>XXX</u>", which stands for the central pressure of any named tropical cyclone. These pressures are so low that drawing all the isobars



Marine Prediction Center

Surface-Analysis Charts Continued from Page 37

would make the chart illegible. Beginning in the 2001 Atlantic hurricane season, MPC will begin showing estimated central pressures of tropical cyclones instead of "<u>XXX</u>".

- 29. Information about Debby's synoptic position, motion and maximum winds is contained in the rectangle above Debby's hurricane symbol.
- 30. Debby is forecast to move WNW to a 24-hour forecast position near 20N 71W, and remain a hurricane.
- 31. The "<u>XX</u>" represents an undetermined 24-hour forecast of central pressure located near the forecast hurricane symbol.
- 32. Hurricane Alberto is centered near 44.1N 44.0W with central pressure "XXX".
- 33. Information about Alberto's synoptic position, motion and winds is in the rectangle above and to the right of Alberto's hurricane symbol.
- 34. Alberto is forecast to move NE and lose tropical characteristics, becoming an extratropical low-pressure system (typically associated with fronts) near 53N 38W, marked by an "X", 24 hours later.
- 35. Since Alberto will be extratropical in 24 hours, its forecast central pressure is shown ("<u>90</u>") or 990 mb.
- 36. The low-pressure center north of Alberto near 53N 49W has a central pressure of <u>1009</u> mb. A low-pressure trough

("TROF") extends SW from the center to the island of Newfoundland.

- 37. The low is forecast to merge with Alberto within 24 hours.
- 38. A stationary front extends NE from the low center to 59N 30W. A cold front trails SW from the low to 42N 50W, where the "=' symbol marks the change to a stationary front.
- 39. A weak low centered near Greenland, with central pressure <u>1004</u> mb, is forecast to move NE, to a 24-hour forecast position north of the chart area. A trough ("TROF") extends south from the center.
- 40. A ship, call sign "Y4HP", near 55N 44W, reports a pressure of 1009.6 mb ("096") and a SSW wind of 5 kt (onehalf of a wind barb). Each full wind barb is 10 kt, and a pennant is 50 kt. A weather symbol appears to the left of the ship's location (dense fog).
- 41. An elongated area of high pressure dominates this portion of the Atlantic and contains 3 centers. The northern center, near 59.5N 10W with a 1026 mb center, is forecast to move SE, to be near 56N 3E with a pressure of "29" (1029 mb) 24 hours later. The central highpressure center at 50N 30W with pressure label 1030 mb is forecast to move NE to a 24hour position near 53N 19.5W with pressure "27" (1027 mb). The southern center near 39.5N 34W with pressure

1030 mb is forecast to be near 36N 35W with a pressure of "28" (1028 mb) 24 hours later.

- 42. The area near the European coast is dominated by a primary gale-force low near 46N 14W with pressure <u>1002</u> mb and a secondary center at 49N 11W with a central pressure of <u>1001</u> mb. A dying occluded front surrounds the primary low center.
- 42. A short occluded front extends SE from the secondary low center.
- 43. From the frontal change symbol ("=") near 47N 9W, a warm front extends E and a cold front curves SW and then NW.
- 44. The secondary low center is forecast to move SW and then SE to 44N 12W by 24 hours with the 24-hour forecast pressure label "<u>04</u>" (1004 mb). The primary low is forecast to merge with it ("MERGE" label).
- 45. This part of North Africa is dominated by a <u>1005</u> mb low centered at 21N 1E and a <u>1016</u> mb high near 34N 4E. Both are stationary ("STNRY"). A low-pressure trough extends SW from the low.
- 46. A cold front extends SW across the western Mediterranean Sea.
- 47. A tropical wave, or trough embedded in the trade-wind easterlies, is depicted with a trough symbol and the label "TRPCL WAVE". A tropical wave is often accompanied by showers and a small wind shift.↓



Some Technical Terms Used in This Month's Marine Weather Reviews

Isobars: Lines drawn on a surface weather map which connect points of equal atmospheric pressure.

Trough: An area of low pressure in which the isobars are elongated instead of circular. Inclement weather often occurs in a trough.

Short Wave Trough: Specifies a moving low or front as seen in upper air (constant pressure) weather charts. They are recog-nized by characteristic short wavelength (hence short wave) and wavelike bends or kinks in the constant pressure lines of the upper air chart.

Digging Short Wave: Upper air short waves and waves of longer wavelength (long waves) interact with one another and have a major impact on weather systems. Short waves tend to move more rapidly than longer waves. A digging short wave is one that is moving into a slower moving long wave. This often results in a develop-ing or strengthening low pressure or storm system.

Closed Low: A low which has developed a closed circulation with one or more isobars encircling the low. This is a sign that the low is strengthening.

Cutoff Low: A closed low or trough which has become detached from the prevailing flow it had previously been connected to (becoming cutoff from it).

Blocking High Pressure: A usually well developed, stationary or slow moving area of high pressure which can act to deflect or obstruct other weather systems. The motion of other weather systems can be impeded, stopped completely, or forced to split around the blocking High Pressure Area.

Frontal Low Pressure Wave: refers to an area of low pressure which has formed along a front.

Tropical Wave or Depression: An area of low pressure that originates over the tropical ocean and may be the early stage of a hurricane. Often marked by thunderstorm or convective cloud activity. Winds up to 33 knots.

Wind Shear: Refers to sharp changes in wind speed and/or direction over short distances, either vertically or horizontally. It is a major hazard to aviation. Wind shear above Tropical depressions or storms will impede their development into hurricanes.

Closed off Surface Circulation: Similar to a closed low. Refers to a surface low with one or more closed isobars. When there are falling pressures, the low is considered to be strengthening.



Marine Weather Review North Atlantic Area—May through August 2000

George P. Bancroft Meteorologist Marine Prediction Center

he most active portion of the four-month period was during the first six weeks when the area appeared to be in a transition from a winter to a more summerlike pattern. The main track of low-pressure systems was from the Canadian Maritimes northeastward toward Greenland and Iceland, with a few going north into the Davis Strait. Later in May and in early June some of the action shifted to the U.S. East Coast as a mean upper level trough formed there. Most of the events described here came from this active period and are considered significant because they

produced gale to storm force winds and occurred in areas of considerable ship traffic.

Figure 1 shows two significant weather events in the same figure. A front extended from southwest to northeast across the Atlantic. Low pressure formed on the front south of Newfoundland on 29 May, with much of the development occurring during the first 12 hours. The third part, or surface analysis, in Figure 1 shows the storm in mid-ocean at maximum development with a 983 mb central pressure. From 0000 UTC 31 May to 1200 UTC 31 May, the ship WQVY was just north of the center, reporting north to northeast winds of 55 kts. The ship SFRZ encountered southwest winds of 50 kts near 46N 32W at 0600 UTC 31 May. This system subsequently moved east and weakened before reaching the European coast. Figure 2 is the MPC North Atlantic sea state analysis valid 1200 UTC 31 May, or 12 hours after the valid time of the third analysis in Figure 1, showing a maximum of 9 m (30 ft) with this storm. The other storm in Figure 1 formed near Cape Hatteras on the same front. Cut off from the



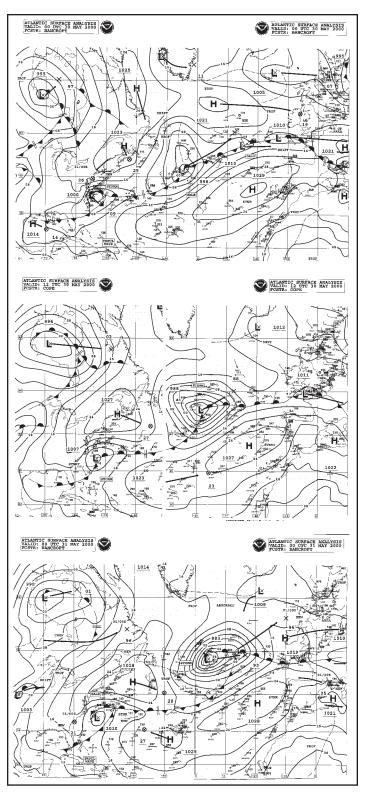


Figure 1. MPC North Atlantic surface analyses valid at 0000 UTC and 1200 UTC 30 May and 0000 UTC 31 May 2000.

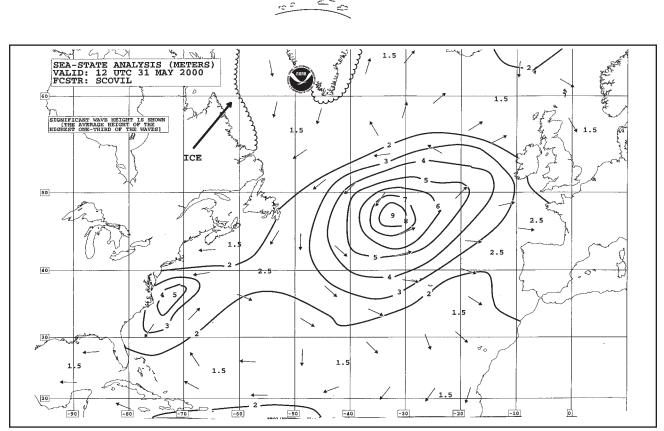


Figure 2. MPC North Atlantic sea state analysis valid at 1200 UTC 31 May 2000. Significant wave height is depicted, or the average height of the highest one-third of the waves.

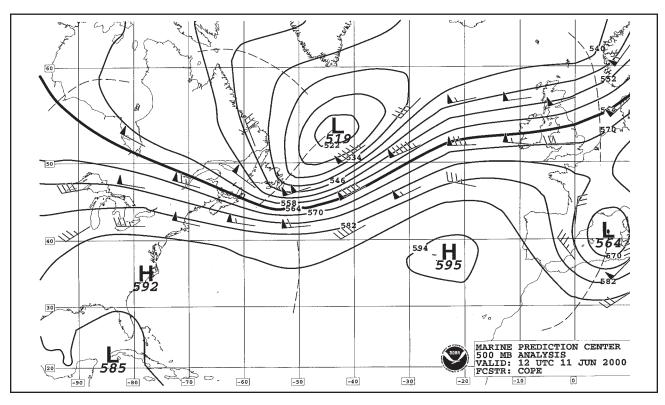


Figure 3. 500-Mb analysis valid at 1200 UTC 11 June.

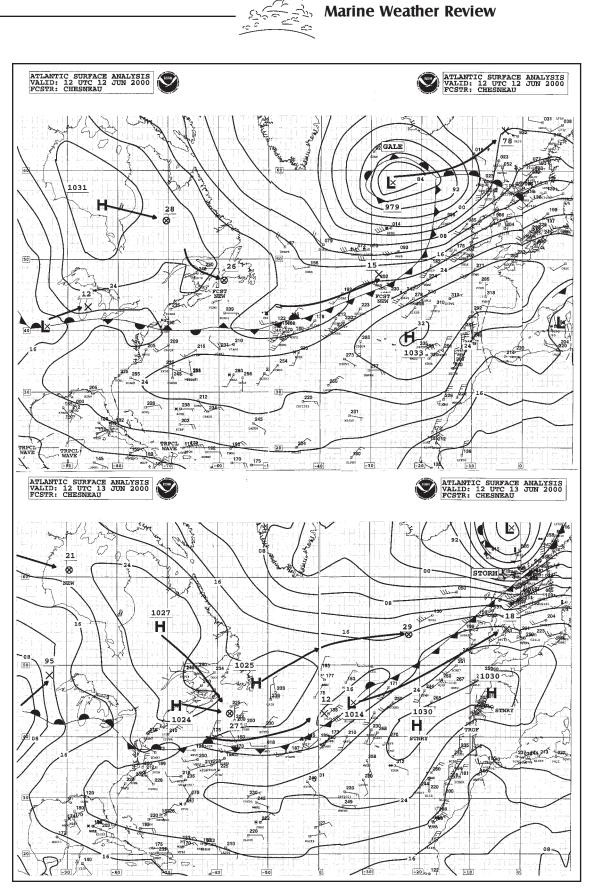


Figure 4. MPC North Atlantic surface analysis charts valid 1200 UTC 12 and 13 June 2000.



North Atlantic Area Continued from Page 40

westerlies, this small compact system drifted slowly southeast. The first part of Figure 1 shows this system at its strongest, with a 1000 mb central pressure. While this pressure is high for a storm, high pressure to the north helped produce a tight pressure gradient on the north side. The highest winds reported were at coastal locations, such as Chesapeake Light (CHLV2) at 37N 76W. which reported a northeast wind of 50 kts with gusts to 56 kts at 1500 UTC May 29, and Duck Pier (DUCN7) on the North Carolina coast, which reported a north wind of 50 kt at 1800 UTC 29 May. The highest winds reported by a ship were northeast 45 kts from UCJM near 37N 74W at 0600 UTC 30 May. The Sea-Land Performance (KRPD) encountered northeast winds of 40 kts and 8 m (26 ft) seas near 38N 73W at 0000 UTC 30 May. The buoy 44014 (36.6N 75W) reported northeast winds as high as 37 kts with gusts to 47 kts and 5.5 m (18 ft) seas at 1900 UTC 29 May.

The westerlies shifted north in early June, especially after the 7th, when a strong jet stream developed, unusual for June. Figure 3 is a 500 mb analysis valid at 1200 UTC 11 June, showing a trough and 100 kt jet stream leaving the coast. This supported development of a surface low, which crossed the Atlantic and developed storm force winds as it passed north of the British Isles late on 12 June. See Figure 4. The central pressure bottomed out at 968 mb near 62N 8W at 0600 UTC 13 June, making this the deepest low of the May to August period in both oceans. The second part of Figure 4 shows the storm with several ship reports in the 50 to 60 kt range south of the center. Among then, the vessel **GNLB** encountered southwest winds of 60 kts near 61N 1W at 1200 UTC 13 June. Figure 5 is a North Atlantic sea state analysis valid at that time, with a maximum of 8.5 m (28 ft) analyzed south of the storm center.

From the last half of June into August, the low-pressure systems were of gale strength or less, as is typical of summer. There was frequent activity off the U.S. East Coast, as lows moved off the coast along trailing cold fronts, but these were weak.

Hurricane Alberto

The first named tropical cyclone of the 2000 Atlantic hurricane season, Alberto was remarkable for its persistence and the unusual clockwise loop it made over the southern part of MPC's high seas waters. Figure 6 shows the looping track of Alberto in MPC's high seas area, with labels for valid times and tropical cyclone symbols. Alberto formed west of the Cape Verde Islands on August 5, and moved north of 30N into MPC's waters late on August 10. Alberto reached maximum intensity at 1800 UTC 12 August, becoming a major hurricane with maximum sustained winds of 110 kts with gusts to 135 kts (Category 3 on the Saffir-Simpson scale of 15 of hurricane intensity). Figure 7 consists of two surface analyses showing Alberto at maximum strength, and curving around a subtropical ridge. Alberto did not merge with the stationary front to the north and become extratropical; instead, Alberto became trapped under a building upper ridge as seen in the two 500 mb analyses of Figure 8. During this period from 0000 UTC 14 August to 0000 UTC 15 August, Alberto weakened to a tropical storm and began its clockwise loop to the south. The storm began a turn to the north again early on the 18th and re-intensified into a hurricane. The storm crossed its previous track at 1200 UTC 21 August and began accelerating north, in response to an approaching short wave trough and cold front. Figure 9 is a surface analysis and accompanying 500 mb analysis valid at 1200 UC 22 August, which shows Alberto being "picked up" by the approaching upper trough and cold front. Figure 10 is a GOES8 infrared satellite image with the same valid time as Figure 8, showing Hurricane Alberto still well defined with a large "eye," and a frontal cloud band approaching from the west. Alberto remained tropical until after crossing 53N, and finally became an extratropical gale near 57N 34W at 1800 UTC 23 August.

Reference

Sienkiewicz, J. and Chesneau, L., Mariner's Guide to the 500-Millibar Chart (Mariners Weather Log, Winter 1995).↓

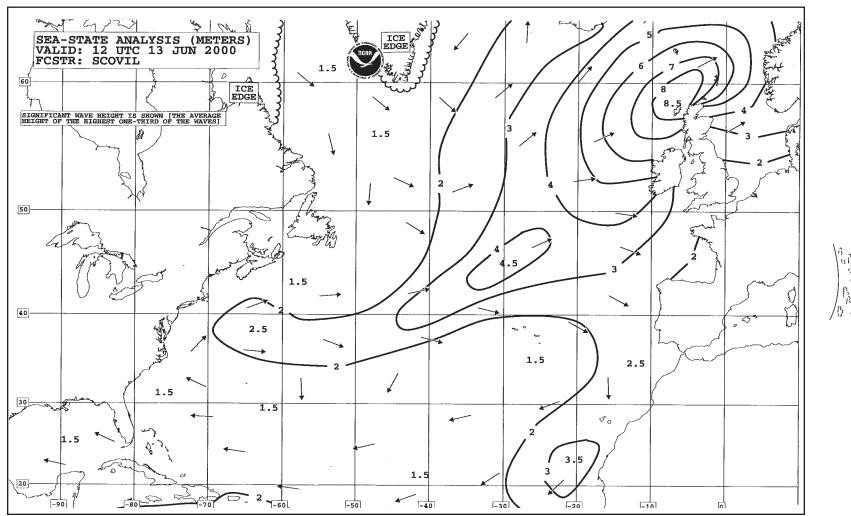


Figure 5. MPC North Atlantic sea state analysis valid at 1200 UTC June 13, 2000.



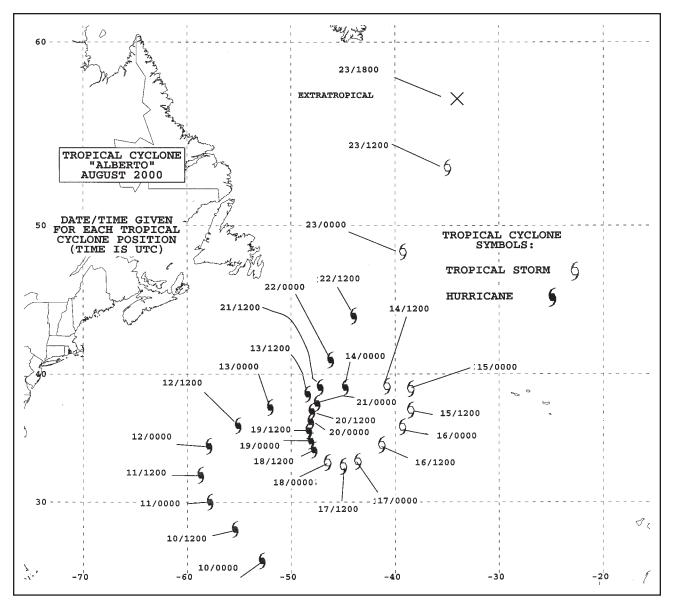


Figure 6. The track of Tropical Cyclone Alberto in MPC's marine area, consisting of tropical symbols (tropical storm or hurricane) and date/time (UTC) labels every 12 hours.



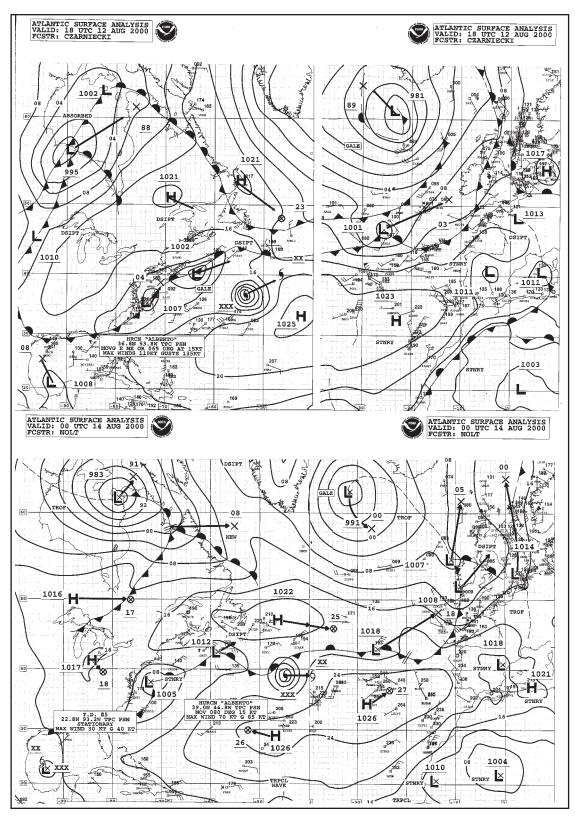


Figure 7. MPC North Atlantic surface analysis charts valid 1800 UTC 12 August and 0000 UTC 14 August 2000.

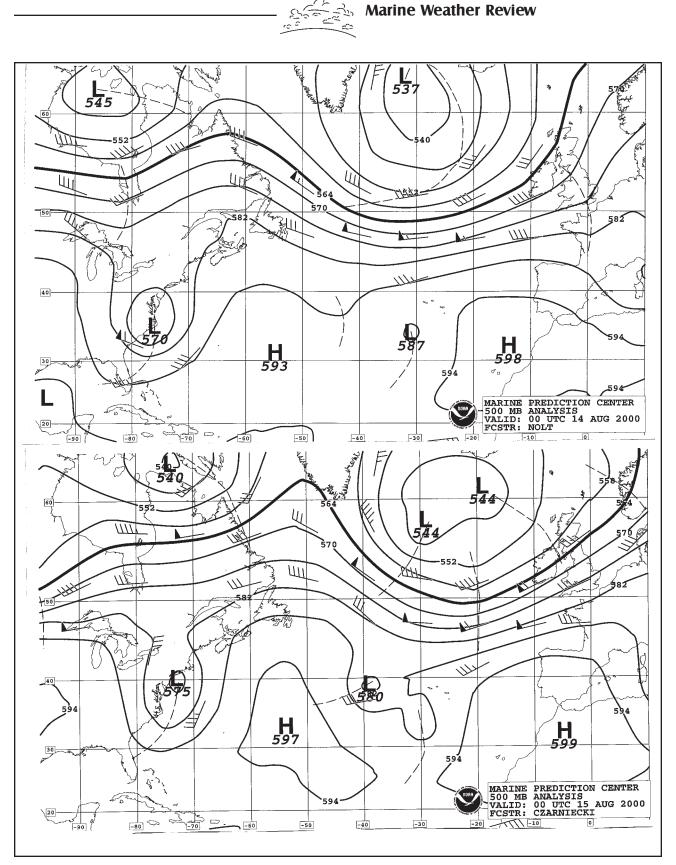


Figure 8. 500-Mb analysis charts valid 0000 UTC 14 and 15 August 2000.

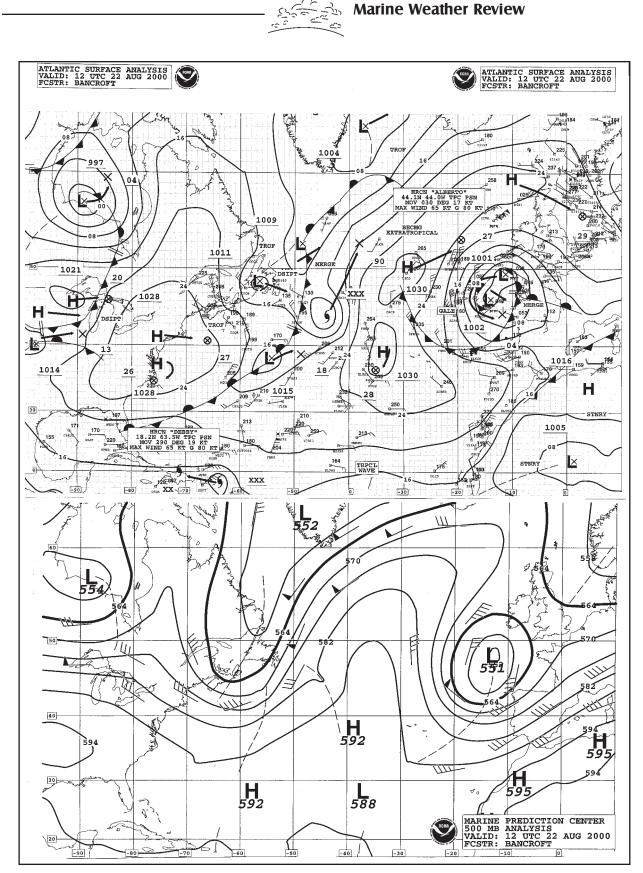


Figure 9. MPC North Atlantic surface analysis and corresponding 500-Mb analysis valid at 1200 UTC 22 August 2000.




Figure 10. GOES8 infrared satellite image valid 1145 UTC 22 August 2000, or approximately the valid time in Figure 9. Satellite senses temperature and displays it in shades of gray, ranging from white (cold, high cloud tops) to black (hot surface). This allows clouds to be viewed at night.



Marine Weather Review North Pacific Area—May through August 2000

George P. Bancroft Meteorologist Marine Prediction Center

The pattern in May began with low-pressure centers moving from off Japan east-northeast toward the southern Gulf of Alaska. One of these became a strong gale in the southeast Gulf of Alaska at 0000 UTC on 3 May, before becoming stationary and weakening. The flow pattern became more amplified by 12 May, when a high pressure ridge at the surface and aloft developed near 160W and resulted in the most significant events of the four-month period.

One low, after initially weakening while passing through the ridge, rapidly intensified as it encountered a strengthening upper-level low. Figure 1 shows this system during rapid development to maximum intensity as a 986-mb storm off the U.S. West Coast, a drop in central pressure of 25 mb in the 24-hour period ending at 0600 UTC 13 May. The strongest winds were likely in the strong pressure gradient or packed isobars around the west side of the center at 0600 UTC 13 May, but there were no ships or buoys reporting in this area. The ship WRYE reported at 46N 136W with an east wind 40 kts and 8 m seas (26 ft) at 0600 UTC 13 May. Six hours later the ship **S6TA** encountered a northwest wind of 40 kts and 10.5 m seas (35 ft) near 35N 141W. Figure 2 is an infrared satellite image showing the storm at maximum intensity, with a welldefined center and frontal cloud band wrapping around to the south of the center. To the west, during the same period, another low pressure system developed near the dateline and moved to near the eastern Aleutians as a 980 mb storm (Figure 1), forced north by

the ridge to the east. The most rapid drop in central pressure (14 mb) occurred in the 6-hour period ending at 0600 UTC 13 May. The center bottomed out at 977 mb in central pressure in the southern Bering Sea at 0000 UTC 14 May before drifting southeast and beginning a weakening trend. The strongest winds with this system were reported by the ship 9HJY5 near 48N 179W south of the center, a west wind of 60 kts at 1200 UTC 13 May. Sea state observations were lacking in this area of strongest winds. Figure 3 is a 500-mb analysis valid at 0000 UTC 13 May during the period of rapid development of this and the other storm to the east. These developments are supported by 500 mb jet streams and associated short wave troughs. (See



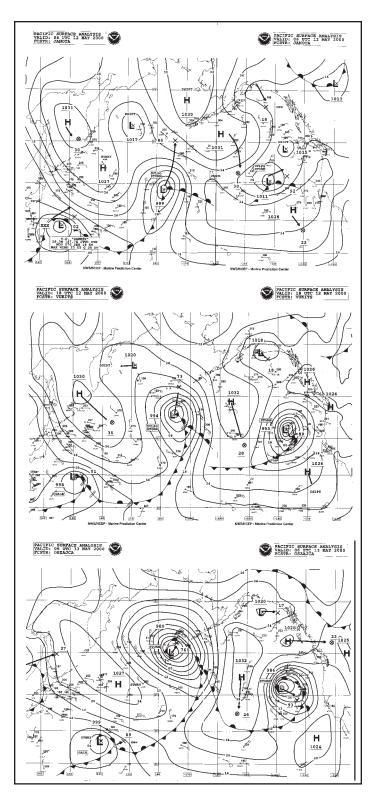


Figure 1. MPC North Pacific surface analyses valid 12 May 0600 and 1800 UTC; and 13 May 0600 UTC.




Figure 2. GOES10 infrared satellite image valid 0600 UTC 13 May 2000. Temperature is indicated as various shades of gray, ranging from cold (white) to warm (black). High clouds (cold tops) are indicated as whiter shades. Valid time is same as that of third analysis in Figure 1.

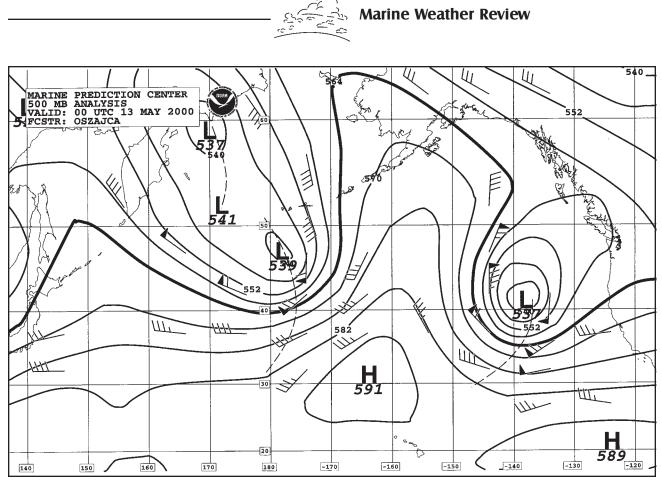


Figure 3. 500-MB analysis valid at 0000 UTC 13 May 2000.

North Pacific Area Continued from Page 51

Mariner's Guide to the 500-Millibar Chart in References section.)

Later in May high pressure shifted to the eastern waters, with lowpressure centers tracking east off Japan, then northward toward the Gulf of Alaska, with others moving east at higher latitudes into the Bering Sea. With the approach of summer the trend was toward weaker systems and fewer storms. A late season storm did develop early in June off Japan and moved northeast into the Bering Sea, as shown in Figure 4. This storm attained a lowest pressure of 976 mb near 45N 167E at 1200 UTC 5 June before moving into the Bering Sea and beginning to weaken on the 6th. The ship **4XGT** at 36N 159E reported a south wind of 45 kts and 7.5 m (24 ft) seas at 1200 UTC 4 June.

The pattern settled into a more summerlike pattern late in June with high pressure becoming increasingly dominant, especially in the eastern North Pacific. Except for tropical cyclones, there were no more low-pressure systems producing storm force winds until August, when activity began to pick up again.

The first strong non-tropical low of the approaching fall season came early, at the beginning of August and is shown in Figure 5. A complex "developing gale" is shown passing along or south of the western Aleutians at 0000 UTC 1 August, then turning north into the Bering Sea during the following 48 hours and becoming a single 975 mb gale center by 0000 UTC 3 August. Figure 6, a GOES10 infrared satellite image valid at 0600 UTC 2 August (or 6 hours later than the second part of Figure 5), in fact reveals two centers of this system along 56N-one north of Adak Island and the other near the eastern

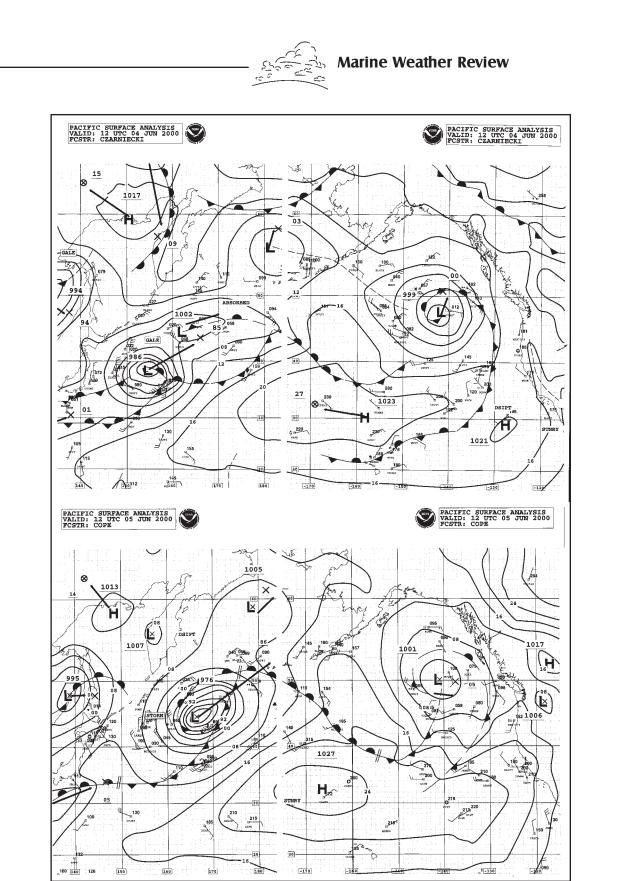


Figure 4. MPC North Pacific surface analysis valid 1200 UTC 4 and 5 June 2000.



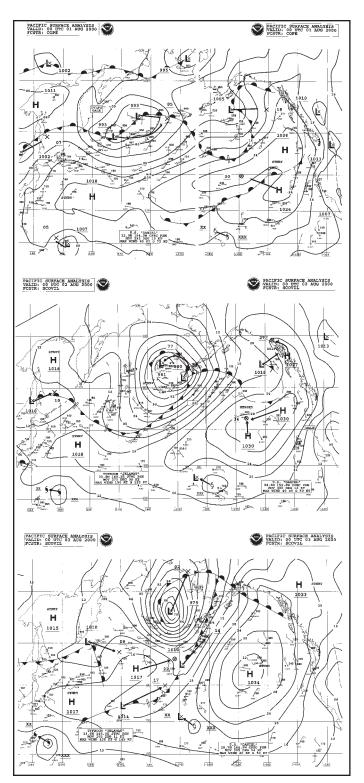


Figure 5. MPC North Pacific surface analysis valid 0000 UTC 1, 2, and 3 August 2000.



North Pacific Area Continued from Page 54

Aleutians. Mostly gales were reported with this system, first south of the Aleutians and then in the Bering Sea as the center lifted north after 0000 UTC 3 August. There was one report of 50 kts (from the south) along with 4 m (13 ft) seas from the ship **3FIQ7** near 50N 163W at 0000 UTC 2 August, ahead of the cold front. The 60 kt report to the east in Figure 5 appears to be too high compared to its neighbors and is likely unreliable. The ship **WRYW** encountered a northwest wind of 40 kts and 10.5 m (34 ft) seas near 53N 178E at 0600 UTC 2 August, and the **Westwood Marianne (C6QD3)** reported a west wind of 35 kts and 10.5 m (34 ft) seas at 0000 UTC 3 August. Toward the end of August, another system of similar central pressure moved along a similar track and was classified as a storm by MPC (not shown).

Tropical Activity

Several tropical cyclones moved near or into MPC's high seas area

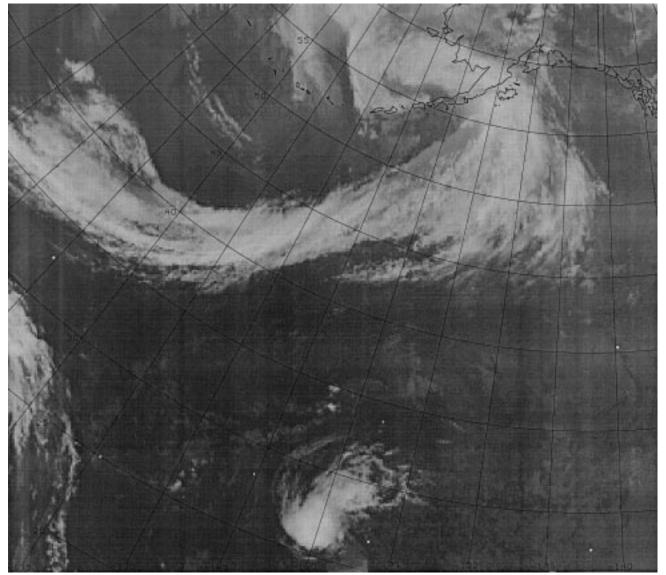


Figure 6. GOES10 infrared satellite image valid 0600 UTC 2 August 2000, or 6 hours later than valid time of second analysis in Figure 5.



North Pacific Area Continued from Page 57

of responsibility (north of 30N east of 160E and east of a line from 50N 160E to the Bering Strait) during this period, most during August. Others remained south of 30N or recurved off Japan and became extratropical (associated with fronts, like lows found outside the tropics) as they approached 160W.

Typhoon Damrey appeared on the southwest corner of MPC ocean analyses by 9 May and moved east, but weakened and became an extratropical gale as it drifted into the far southwest high seas waters by the 14th, before dissipating 16 May. This was followed by Tropical Depression Longwang which appeared south of Japan on 20 May, but soon became extratropical and moved east of 160E as a gale on 22 May, then weakened near Vancouver Island on 27 May. Kirogi, a typhoon, approached Japan from the south on 6 July, but weakened to an extratropical gale near the Kurile Islands on 9 July, and later redeveloped as a 980 mb gale near 53N 169E at 1800 UTC 11 July. This system then weakened and moved into Alaska on 17 July. In August, Tropical Storm Daniel moved northwest from near Hawaii (appears as circular cloud cluster near bottom of Figure 6), and became a tropical depression (maximum sustained winds below

34 kts) upon entering MPC's high seas area near 30N 167W at 1800 UTC 3 August, before dissipating near 39N 172W at 1200 UTC 5 August. Figure 7 is a surface analysis from mid-August, which was the most active period for tropical cyclones. Four appear on the chart. Typhoon Ewiniar, nearly stationary, remained west of the high seas area and became extratropical at 1200 UTC 19 August. Tropical Storm Wene, just upgraded to a tropical storm by CPHC (Honolulu) after crossing the dateline, moved northeast and became an extratropical gale near 42N 176W 36 hours later. This was absorbed by another gale center approaching from the southwest on 19 August.

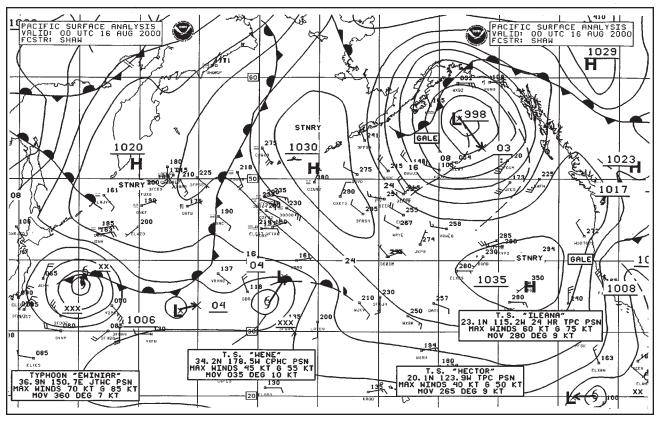


Figure 7. MPC North Pacific surface analysis valid 0000 UTC 16 August 2000.

Marine Weather Review Tropical Atlantic and Tropical East Pacific Areas—May through August 2000

Dr. Jack Beven National Hurricane Center

Eric J. Holweg Tropical Analysis and Forecast Branch

Tropical Prediction Center 11691 SW 17th Street Miami, FL 33149-2165

I. Introduction

These four months were very busy at the Tropical Prediction Center (TPC). Above normal tropical cyclone activity occurred in both the Atlantic and Eastern Pacific basin with a total of 20 cyclones during the period. There were no significant non-tropical cyclone events during the period.

II. New Mariner's Guide For Hurricane Awareness

The TPC has produced a public service manual entitled "Mariner's Guide for Hurricane Awareness in the North Atlantic Basin." This document was written specifically for mariners to help increase their understanding of the structure, behavior, and characteristics of Atlantic Basin hurricanes while providing guidance and suggestions on avoiding these systems in the maritime environment.

Topics covered in the manual include basic hurricane structure, evolution, and motion, along with a detailed discussion of available hurricane-related products issued by the TPC/National Hurricane Center. An in-depth review of the available methods, including radio frequencies and schedules, for acquiring these products both at sea and in port is also included. The final section of the guide discusses many of the fundamental considerations mariners must account for in order to safely evade North Atlantic tropical cyclones, both in port or at sea.

The document, 2.2 MB in size and in PDF format, is free for review, printing, or download from the TPC web site at **www.nhc.noaa. gov**. The link to the document can be found under the "Additional Resources" section in the main



Tropical Prediction Center *Continued from Page 59*

page of the Hurricane Center web site. A limited printing of the manual will become available over the next few months with distribution through National Weather Service Port Meteorological Officers on the Atlantic and Gulf coasts of the United States. The author welcomes any comments and feedback regarding this manual at eholweg@nhc.noaa.gov.

III. Significant Weather of the Period

<u>A. Tropical Cyclones:</u> After a slightly slow start, seven tropical cyclones developed over the Atlantic during the period. These included one major hurricane (winds greater than 96 kts), one other hurricane, two tropical storms, and three tropical depressions. Thirteen cyclones formed

over the eastern Pacific. These included two major hurricanes, three other hurricanes, six tropical storms, and two tropical depressions. Note: Tropical cyclone data should be considered preliminary. Only the tracks of the depressions will be included here. Maps showing the tracks of all the named storms of 2000 will be available in the next Mariners Weather Log.

<u>1. Atlantic</u>

Tropical Depression One: This poorly-defined system formed from a tropical wave over the Bay of Campeche on 7 June and moved little before dissipating the next day (Figure 1). The maximum winds were 25 kts, and there are no reports of damage or casualties.

Tropical Depression Two: This system formed from a tropical

wave about 300 NM southeast of the Cape Verde Islands (Figure 2) on 23 June. It moved steadily westward and dissipated over the central tropical Atlantic on 25 June. The maximum winds were 30 kts, and the cyclone may have been close to tropical storm strength for a short time on the 23rd. There are no reports of damage or casualties.

Hurricane Alberto: Alberto was a long-lived Cape Verde hurricane that remained at sea through its lifetime. It is the longest-lived Atlantic tropical cyclone to form in August, and the third-longestlived of record in the Atlantic. Alberto's track included intensifying into a hurricane three times, a large anticyclonic loop that took five days, and extratropical transition near 53°N.

Continued on Page 65

Ship (Name or ID)	Date/Time (UTC)	Lat. (°N)	Lon. (°W)	Wind dir/speed (deg/kt)	Pressure (mb)
MZYF3	04/0600	12.1	22.1	150/44	1007.8
V2PA9	04/1800	13.3	24.8	090/37	1005.0
lver Pride	12/0600	34.7	54.3	160/39	1012.0
Stonewall Jackson	12/0900	34.2	55.4	200/43	1010.8
Kent Voyageur	15/0300	36.7	40.7	300/43	1014.8
Liberty Sun	16/0000	34.5	39.3	250/34	1010.6

Table 1. Selected ship observations of tropical storm force or greater winds associated with Hurricane Alberto, 3 -23 August 2000.

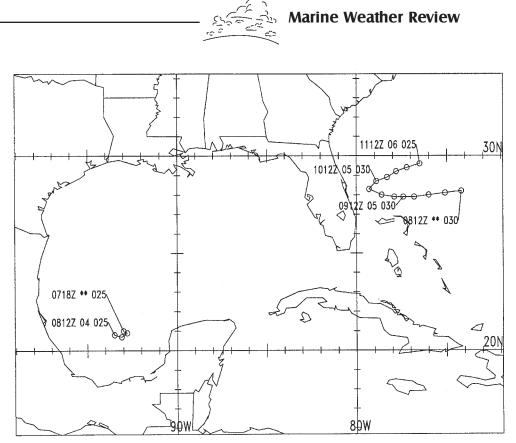


Figure 1. Best tracks for Tropical Depression One (left) and Tropical Depression Four (right). Circles are at 6 hr intervals.

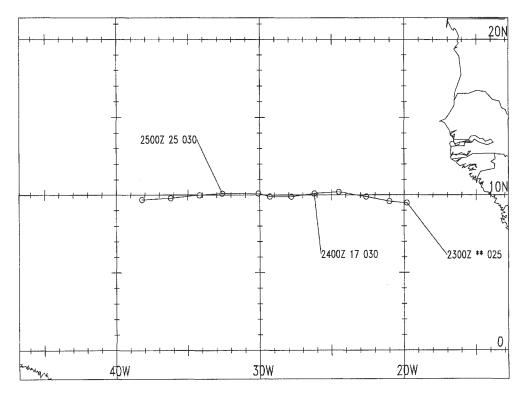


Figure 2. Best track for Tropical Depression Two. Circles are at 6 hr intervals.






Figure 3. GOES-8 visible image of Hurricane Alberto near peak intensity at 1145 UTC 12 August 2000. Image courtesy of the Naval Research Laboratory, Monterey, California.




Figure 4. GOES-10 visible image of Hurricane Carlotta just after peak intensity at 1500 UTC 21 June 2000. Image courtesy of the National Climatic Data Center.

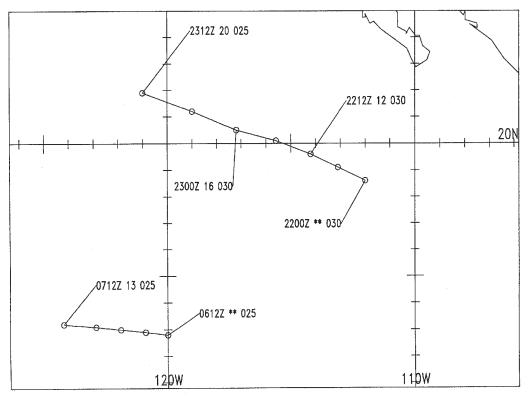


Figure 5. Best tracks for Tropical Depression Four-E (bottom) and Tropical Depression Five-E (top). Circles are at 6 hr intervals.






Figure 6. GOES-10 visible image of Hurricane Daniel near peak intensity at 1800 UTC 25 July 2000. Image courtesy of the Naval Research Laboratory, Monterey, California.



A well-organized tropical wave that moved off the African coast on 3 August developed into a tropical depression later that day. The cyclone moved quickly westnorthwestward and became Tropical Storm Alberto early the next day. Alberto continued to strengthen, reaching hurricane status early on the 6th. This was coincident with a brief westward turn. The hurricane resumed a west-northwestward motion later that day. It reached a first peak intensity of 80 kts on the 7th.

Alberto turned northwestward on 8 August, and due to increased vertical shear weakened to a tropical storm the next day. It continued quickly northwest on the 10th while regaining hurricane strength. Alberto gradually recurved northeastward about 300 NM east of Bermuda on 11-12 August and reached its peak intensity of 110 kts on the 12th (Figure 3). Weakening occurred on the 13th and 14th as Alberto moved east-northeastward, with the cyclone becoming a tropical storm on the 14th.

Alberto started its loop by turning southward on 15 August, southwestward on 16 August, and westward on 17 August. The storm started to re-intensify on the 17th, and it regained hurricane status for the third time the next day. A third peak intensity of 90 kts occurred on the 20th. The hurricane completed its loop during this time, turning northwestward on the 18th, northward on the 19th, and north-northeastward on the 20th and 21st. Weakening and acceleration occurred on 22 August, and Alberto again weakened to a tropical storm before becoming extratropical the next day about 800 NM southsouthwest of Iceland.

Shipping mostly avoided Alberto. At 0600 UTC 4 August, the **MZYF3** (name unknown) reported 44 kt winds and a 1007.8 mb pressure. This was the basis for upgrading the cyclone to a tropical storm. Table 1 contains other selected ship reports from Alberto.

There are no reports of damage or casualties from Alberto.

Tropical Depression Four: This small cyclone formed from a nontropical weather system on 8 August about 350 NM off the east central coast of Florida (Figure 1). It moved slowly westward to about 70 NM from the coast on the 10th and then recurved northeastward. The cyclone dissipated about 250 NM east of the northeast coast of Florida the next day. The maximum winds were 30 kts, and there are no reports of damage or casualties.

Tropical Storm Beryl: A broad area of low pressure over the western Gulf of Mexico organized into a tropical depression on 13 August. An Air Force Reserve Hurricane Hunter aircraft indicated the west-northwestwardmoving system became Tropical Storm Beryl the next day. Maximum winds reached 45 kts with an aircraft-measured minimum central pressure of 1007 mb before landfall in northeastern Mexico on 15 August. Beryl dissipated over land later that day.

The only ship report of tropical storm-force winds was from the **Koeln Express**, which reported 35 kts at 0500 UTC 15 August and a 1008.0 mb pressure 3 hr earlier. Beryl is blamed for one death in Mexico.

Tropical Storm Chris: A tropical wave which moved off the African coast on 12 August organized into a tropical depression about 600 NM east of the Lesser Antilles on 17 August. The cyclone briefly became a tropical storm the next day before being torn apart by strong upper level winds. Chris dissipated about 150 NM east of the Leeward Islands on the 19th.

There are no reports of damage, casualties, or tropical storm-force winds.

Hurricane Debby: A tropical wave that moved off the African coast on 16 August gradually organized into a tropical depression about 900 NM east of the Windward Islands on 19 August. Moving generally west-northwestward, the cyclone reached tropical storm strength the next day and hurricane strength on 21 August.



Debby reached a peak intensity of 75 kt later on the 21st, then weakened to minimal hurricane strength while passing through the northern Leeward Islands on the 22nd. The hurricane passed just north of Puerto Rico later that day. Strong upper level winds caused Debby to weaken to a tropical storm as it turned westward along the northern coast of Hispaniola. Debby continued generally westward on 24 August while weakening to a depression, and it dissipated along the south coast of eastern Cuba later that day.

Shipping generally avoided Debby, and there are no marine reports of tropical storm-force or greater winds. St. Barthelemy reported a gust to 66 kts, while St. Maarten reported a gust to 52 kts. Other gusts to tropical storm-force occurred in Puerto Rico. The aircraft-measured minimum central pressure was 991 mb.

No deaths are directly attributed to Debby. While there was minor damage to property, no monetary estimates are available.

2. Eastern Pacific

Hurricane Aletta: A tropical wave that crossed Central America on 18-19 May gradually organized into a tropical depression about 210 NM south of Acapulco, Mexico on 22 May. Initially moving west-northwestward, the cyclone turned westward the next day as it became a tropical storm. Aletta reached hurricane strength on 24 May with a peak intensity of 90 kts later that day. Aletta stalled near 15°N 107.5°W on the 25th, and a slow and erratic motion continued into the 27th. Aletta weakened to a tropical storm and then a depression on the 27th, and the cyclone dissipated the next day about 400 NM south-southeast of Cabo San Lucas, Mexico.

There are no reports of damage, casualties, or tropical storm-force winds.

Tropical Storm Bud: A tropical wave which moved into the eastern Pacific on 6 June started to slowly organize on 11 June. The system formed into a tropical depression about 370 NM southsouthwest of Manzanillo, Mexico on 13 June and reached tropical storm status later that day. Initially moving northwestward, the storm

Continued on Page 67

Ship (Name or ID)	Date/Time (UTC)	Lat. (°N)	Lon. (°W)	Wind dir/speed (deg/kt)	Pressure (mb)
Zim Italia	18/1800	13.2	93.8	070/35	1008.8
Roger Revelle	19/2100	15.0	98.0	090/40	1008.0
Maren Maersk	20/0000	16.8	100.8	100/35	1010.0
Zim Atlantic	21/1500	18.1	103.5	090/40	1011.0
Hong Kong Express	22/0000	17.9	103.4	090/34	1011.0
Alligator Liberty	23/0000	19.8	106.0	120/39	1009.9
ELWZ5	23/0600	20.7	106.8	140/35	1012.0

Table 2. Selected ship observations of tropical storm force or greater winds associated with Hurricane Carlotta,18 - 25 June 2000.



turned north-northwestward on the 14th while reaching a peak intensity of 45 kts. Bud weakened to a depression on the 16th while slowing to an erratic drift, and it dissipated the next day about 90 NM north-northeast of Socorro Island.

Bud passed near Socorro Island, which reported a pressure of 997.3 mb at 1500 UTC 15 June. The **Roger Revelle** reported 40 kt winds and a 1001.0 mb pressure at 0000 UTC 14 June. There are no reports of damage or casualties.

Hurricane Carlotta: A tropical wave moved into the eastern Pacific on 15 June and gradually became better organized. The system developed into a tropical depression on 18 June about 235 NM southeast of Puerto Angel, Mexico. The cyclone moved westnorthwestward as it became a tropical storm on the 19th and a hurricane on the 20th. Rapid strengthening occurred on 20-21 June as Carlotta turned westward, and the hurricane reached a peak intensity of 135 kts early on the 21st (Figure 4). Carlotta turned west-northwestward on 22-23 June again while slowly weakening. This was followed by a northwestward motion and weakening to a tropical storm on the 24th. The cyclone weakened to a depression on 25 June and dissipated later that day about 415 NM west of Cabo San Lucas.

Several ships encountered Carlotta, with the observations listed in Table 2. Bahias de Huatulco, Mexico reported a gust to 38 kt.

While Carlotta did not seriously affect land, it did cause a marine tragedy. Press reports indicate the Lithuanian freighter **MV Linkuva** suffered an engine failure and was caught near the center of Carlotta at or near peak intensity on 20 or 21 June. The ship and its crew of 18 were lost.

Tropical Depression Four-E: The tropical wave that spawned Atlantic Tropical Depression Two crossed Central America around 30 June. The system organized into a tropical depression about 1200 NM southwest of Cabo San Lucas on 6 July (Figure 5) and moved westward before dissipating the next day. The maximum winds were 25 kts and there are no reports of damage or casualties.

Tropical Depression Five-E: A tropical wave that crossed Central America on 16 July spawned a tropical depression just west of Socorro Island on 22 July. The system moved steadily west-northwestward and dissipated the next day about 620 NM west of Cabo San Lucas. The maximum winds were 30 kts, and there are no reports of damage or casualties.

Hurricane Daniel: A tropical wave organized into a tropical depression on 23 July about 560 NM south-southeast of Manzanillo. Moving steadily west-

northwestward, the system became Tropical Storm Daniel later that day. Rapid intensification followed, and Daniel became a major hurricane with 110 kt winds 48 hr after it was a minimal tropical storm (Figure 6). Daniel continued west-northwestward until it crossed 140°W into the central Pacific on 28 July. During this time, maximum winds fluctuated between 90-105 kts. Daniel weakened to a tropical storm before passing north of the Hawaiian Islands on 1-2 August. It turned northwestward and further weakened to a depression on 3 August. The cyclone dissipated on the 5th about 1000 NM northwest of the Hawaiian Islands.

There are no ship reports of tropical storm-force winds from Daniel, or reports of damage or casualties. Air Force Reserve Hurricane Hunter Aircraft did observe tropical storm-force winds while Daniel was north and northeast of Hawaii.

Tropical Storm Emilia: A

tropical wave that crossed Central America on 21-22 July developed into a tropical depression about 290 NM south-southwest of Manzanillo on 26 July. Moving west-northwestward, the cyclone reached tropical storm strength later that day. This was followed by a peak intensity of 55 kts on the 27th. Emilia turned westward and weakened on 28 August. Further weakening made Emilia a depression on the 29th, and it dissipated on the 30th about 630 NM westsouthwest of Cabo San Lucas.



There are no reports of damage, casualties, or tropical storm-force winds from Emilia.

Tropical Storm Fabio: A tropical wave which moved across Central America on 27 July organized into a tropical depression about 445 NM south-southwest of Cabo San Lucas on 3 August. Initially moving west-northwestward, the cyclone turned westward on the 4th as it became 45 kt Tropical Storm Fabio. Fabio turned westsouthwestward on 5 August, and this motion would continue for the rest of the cyclone's life. It weakened to a depression on the 6th and dissipated about 1165 NM west-southwest of Cabo San Lucas on the 8th.

There are no reports of damage, casualties, or tropical storm-force winds from Fabio.

Hurricane Gilma: A tropical wave that moved into the Pacific on 2 August gradually organized into a tropical depression about 250 NM south of Manzanillo on 5 August. The cyclone became a tropical storm later that day as it moved generally west-northwestward, a motion it would follow for all its life. Gilma reached hurricane strength on the 8th, with a peak intensity of 70 kts later that day. It weakened to a tropical storm on the 9th and to a depression on the 10th. The cyclone dissipated about 750 NM west of Cabo San Lucas on the 11th.

There are no reports of damage, casualties, or tropical storm-force winds from Gilma.

Hurricane Hector: A tropical wave that crossed Mexico into the Pacific on 9 August organized into a tropical depression about 160 NM southwest of Manzanillo on 10 August. Moving generally westward, the system became a tropical storm on the 12th and a hurricane on the 14th. A northwestward turn occurred later that day as Hector reached a peak intensity of 70 kts. Hector turned westward on 15 August and continued this motion until dissipation. It weakened to a tropical storm later on the 15th and to a depression on the 16th. Hector dissipated as a tropical cyclone about 1030 NM westsouthwest of Cabo San Lucas. However, the remains of the system continued westward and produced heavy rains in the Hawaiian Islands on 20 August.

There are no reports of damage, casualties, or tropical storm-force winds from Hector.

Tropical Storm Ileana: A tropical wave that crossed Mexico into the Pacific on 12 August developed into a tropical depression about 100 NM south of Manzanillo the next day. It intensified into Tropical Storm Ileana on the 14th. Ileana moved northwestward parallel to the Mexican coast on the 15th while reaching a peak intensity of 60 kts. It then turned west-northwestward, passing about 60 NM south of Cabo San

Lucas. This motion continued on the 16th as Ileana weakened to a depression, and the cyclone dissipated the next day about 250 NM west of Cabo San Lucas.

The **Golden Bear** reported 35 kt winds and a 1008.4 mb pressure at 0000 UTC 15 August. Although Ileana affected portions of mainland Mexico and Baja, California, there are no reports of damage or casualties.

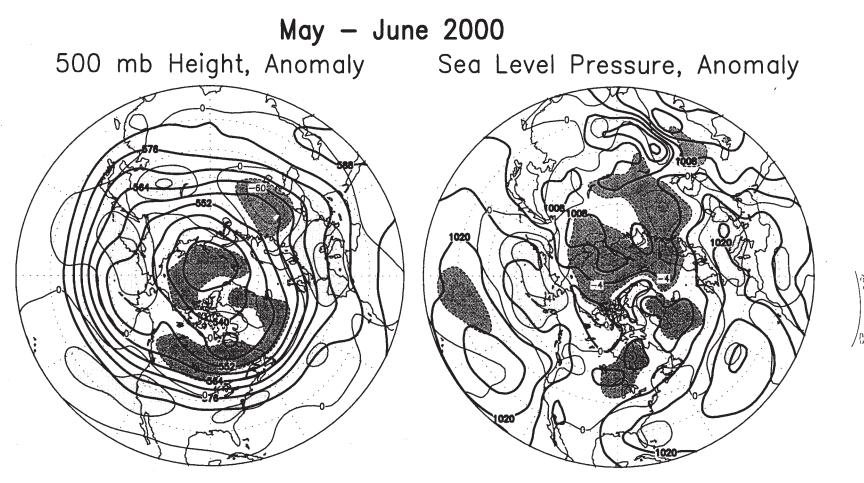
Tropical Storm John: A disturbance in the Intertropical Convergence Zone developed into a tropical depression about 1700 NM west-southwest of Cabo San Lucas on 28 August. The system moved slowly northwestward and reached tropical storm strength later that day. John continued northwest into the central Pacific on 30 August where it reached a peak intensity of 60 kts. The motion became erratic as John weakened on the 31st, and John dissipated the next day about 750 NM east-southeast of the Hawaiian Islands.

There are no reports of damage, casualties, or tropical storm-force winds from John.

Tropical Storm Kristy: While this system developed on 31 August, most of its life was in September. More information will found in the next Mariners Weather Log.

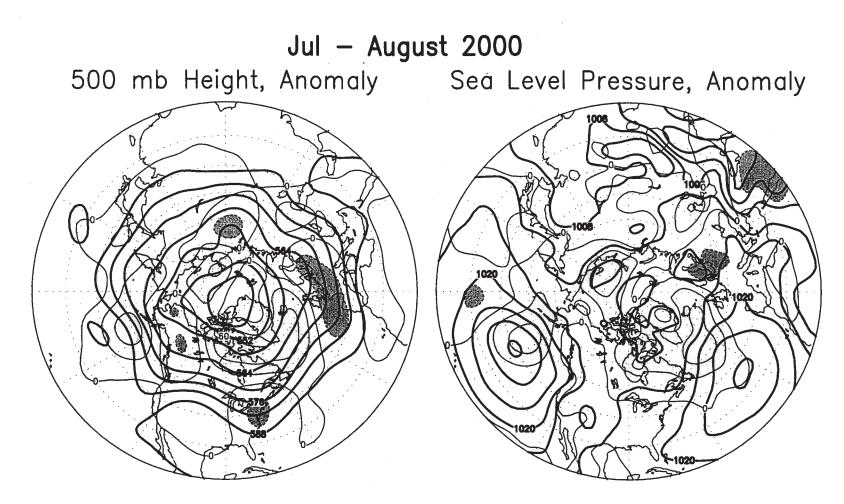
B. Other Significant Events

None. J



The chart on the left shows the two-month mean 500-mb height contours at 60 m intervals in solid lines, with alternate contours labeled in decameters (dm). Height anomalies are contoured in dashed lines at 30 m intervals. Areas where the mean height anomaly was greater than 30 m above normal have light shading, and areas where the mean height anomaly was more than 30 m below normal have heavy shading

The chart on the right shows the two-month mean sea level pressure at 4-mb intervals in solid lines, labeled in mb. Anomalies of SLP are contoured in dashed lines and labeled at 2-mb intervals, with light shading in areas more than 2 mb above normal, and heavy shading in areas in excess of 2 mb below normal.



The chart on the left shows the two-month mean 500-mb height contours at 60 m intervals in solid lines, with alternate contours labeled in decameters (dm). Height anomalies are contoured in dashed lines at 30 m intervals. Areas where the mean height anomaly was greater than 30 m above normal have light shading, and areas where the mean height anomaly was more than 30 m below normal have heavy shading The chart on the right shows the two-month mean sea level pressure at 4-mb intervals in solid lines, labeled in mb. Anomalies of SLP are contoured in dashed lines and labeled at 2-mb intervals, with light shading in areas more than 2 mb above normal, and heavy shading in areas in excess of 2 mb below normal.



Coastal Forecast Office News

Small Craft Should Exercise Caution

Mike Colby Newport/Morehead City, North Carolina

Very soon the title you see above will appear as a headline in marine forecasts when winds are expected to range from 20 to 24 knots, or for seas of 5 feet. Winds 25 knots and greater or seas 6 feet and higher will have the familiar "Small Craft Advisory" headline. The addition of this new headline reflects concern among the local boating community in a recent survey conducted by the NWS. Mariners voiced the need for a cautionary heads-up when conditions pose a potential threat but remain just below small craft advisory criteria. This change will become effective sometime before November in the coastal waters

from Currituck Beach Light to Cape Hatteras to Surf City including the Pamlico and Albemarle Sounds. Those plying the waters also expressed a need for more frequent updates of thunderstorm location and movement via NOAA weather radio. The NWS has listened and has responded. We now issue marine weather statements that describe short-term trends for thunderstorms at sea. The statements detail location and movement of storms, while highlighting factors such as lightning activity, restrictions to visibility, and local sea heights.

The survey made it clear that mariners rely significantly on timely and accurate forecasts. The primary mission of the NWS is providing protection to life and property against the damaging effects of adverse weather. If you have any suggestions on how we may improve our marine services, please write to: NWS attn: M.Colby 533 Roberts Road, Newport, NC 28570.

WFO Eureka Looks Ahead To New Marine Forecasting Possibilities

Jeff Osiensky and John Lovegrove WFO Eureka, California

Marine forecasting has advanced over the past decade thanks to new technology, namely faster computers and an increase in data. Over the past two years, yet another advancement has taken place with the NWS adopting the WaveWatch III as its ocean model. The WaveWatch, with its improved physics package, is a superior wave model to those previously



Coastal Forecast Office News

Coastal Forecast Office News Continued from Page 71

available. The marine program at WFO Eureka is one of the most important programs in the office and great efforts are put forth to support it.

Customer feedback from marine outreach sessions in 1998 revealed the need for having an extended seas forecast. Mariners stated that although the extended period wind forecast was helpful, the additional seas information would be extremely useful in planning. The staff at the Eureka office set out to determine how to provide this information to its customers. After coordination with Regional Headquarters, the office became a test site for this forecast. Several months of testing and evaluation (including verification) ensued. WFO Eureka now routinely issues the extended seas forecast as part of the coastal waters forecast.

Due to the many changes and enhancements to marine forecasts a Marine Weather Advisory Group was formed. This group is comprised of NWS meteorologists, U.S. Coast Guard, harbor masters, tug operators, local yacht club representatives, fisherman, academia, and harbor commissioners. The group meets formally once a year and corresponds via email and phone at other times. The group serves to represent the user community and provides input on issues which impact our customers. The marine customers truly have a voice in the decision making process.

A project was started in December 1999 which looked at the standard 10-foot criteria used to issue Small Craft Advisory for Hazardous Seas on the west coast. Numerous customers said that the hazard is not sea height dependant, but rather wave steepness and boat size dependant. The office began a study where the marine forecasters would forecast a predominate wave period and sea height for a zone. Nearby buoys were used to verify the forecasts. The goal was to develop an index which represents a steepness which would be the new criteria used to issue Small Craft Advisory for Hazardous Seas. In the midst of this project it became evident that the forecasters showed skill in forecasting wave period. This lead to the Small Craft Advisory project being temporarily set aside in favor of a larger project.

Forecasting period had always been a long range goal of the office due to customer requests. After the local study revealed skill in forecasting period, a proposal was written with Regional Headquarters to test the period forecast. The test confirmed the period forecast skill. Beginning in late November 2000, the swell period will be included in Northern California coastal waters forecasts.

The Humboldt Bay entrance has the reputation as one of the most dangerous harbor entrances on the West Coast. Humboldt Bay is also one of the few major ports between San Francisco and Portland. The bar crossing can be dangerous

at times and several people have been killed attempting to traverse it. There are more optimum times to cross the bar which correlate to seas, current, and tides. The NWS in Eureka is working to develop a bar model with the idea of producing a bar forecast. The NWS in Portland currently writes a bar forecast for the Columbia River and Seattle for Gravs Harbor. The Eureka project will create a nested model using the WaveWatch III for deep water, a shallow water model to propagate the waves to shore, then finally a bar model.

NWS Eureka hired a summer student from the local university who will work on the development of a bar model for the Humboldt Bay entrance. Cooperators on the project include Humboldt State University and the U.S. Coast Guard.

The many simultaneous marine projects necessitated the formation of a marine team. This group consists of five meteorologists in the office including the Warning Coordination Meteorologist (WCM) and the Service Hydrologist (SH). The SH provides insight since he is a mariner and vessel owner. The idea of the team was to have project leaders to keep some organization within all the activities.

The NWS Eureka office has a firm commitment to marine forecasting on the north coast of California. This progressive, forward thinking philosophy will continue to allow for new marine forecasting possibilities in the future.



Voluntary Observing Ship Program

Martin S. Baron National Weather Service Silver Spring, Maryland

VOS Program Management Now Under the National Data Buoy Center

As part of the National Weather Service (NWS) Headquarters reorganization implemented October 2000, management of the Voluntary Observing Ship (VOS) program has come under the NWS Office of Operational Systems, National Data Buoy Center (NDBC) in Bay St. Louis, Mississippi. The program will reside in NDBC's Data Systems Division. Publication of the Mariners Weather Log will also be transferred to the NDBC. There should be no interruption in the printing schedule.

This consolidates the entire NWS Marine Observations Program (including the VOS, Data Buoy, and Coastal Marine Automated Network [C-MAN] stations), under central management. It is expected that this will lead to more efficient operations and facilitate the making of plans and improvements in these important programs.

Vince Zegowitz Retires

Vincent Zegowitz, NWS Marine Observations Program Leader for the past 14 years, retired effective December 1, 2000, after completing 34 years of federal service. Vince is well known in the marine community, both nationally and internationally, and will be missed both for his enthusiasm and storehouse of knowledge about the VOS and marine observations programs. For the immediate future, Vince plans to remain in the Silver Spring area and can be contacted at his home address: 9923 Grayson Ave, Silver Spring, Maryland. His home telephone number is 301-593-8657, e-mail vzegowitz@hotmail.com. In the future, he may relocate to the family seaside home on the North Carolina Outer Banks.



Vince and Mary Ann Zegowitz



VOS Program Continued from Page 73

Your Cooperation is Appreciated

The National Weather Service thanks ships' officers for participating in the VOS Program and for taking the time to observe, format, and transmit weather observations as real-time messages.

All vessels should follow the weather reporting schedule as closely as possible—<u>Report</u> weather at 0000, 0600, 1200, and 1800 UTC when underway. This is a worldwide schedule for all marine areas. Also remember the 3-hourly reporting schedule for vessels operating within 300 miles of named tropical storms or hurricanes (also in effect worldwide). Additionally, the United States and Canada request 3hourly reports from within 200 miles of their coastlines and from anywhere on the Great Lakes.

Report Accurate Data

Take care at all times to ensure the accuracy of your data. Make sure your equipment is properly calibrated. Sea water thermometers should be checked and calibrated annually. If your vessel has an anemometer, the recommended interval for calibration is once every six months. Make sure the anemometer is located where the ships' superstructure will not interfere with air motion (preferably near the bow or as far forward as possible on the vessel). A PMO should calibrate your barometer and barograph once every three months and check your psychrometer during every ship visit. When recording dry and wet bulb temperatures, take your psychrometer to the windward side of the ship (to ensure that your measurements are for air fresh from the sea).


National Weather Service Voluntary Observing Ship Program

New Recruits from May 1 through August 31, 2000

ARIES HARMONY3FEY7LIBERA SHIP MANAGEMENT CO.SEATTLE, WAARISO3FHJ6SENSO CO. LTD (K-LINE SHIP MANG.)SEATTLE, WAAROSIAV2SBGENSHIPPING CORPORATIONNEW ORLEANS, LAASPHALT COMMANDERWFINRICE UNRUH REYNOLDSNEW ORLEANS, LABUNGA ORKID TIGA9MBS3MALAYSIAN INTERNATIONAL SHIPPING CO.SEATTLE, WACAPRICORNPDAYB.V. KUSTVAARTBEDRIJF MOERMANBALTIMORE, MDCGM RENOIRELVZ8INCHAPE SHIPPING SERVICESNORFOLK, VACHANG-LIN TIENC6FE6CHEVRON SHIPPING COSAN FRANCISCO, CACOUMBIA BRIDGEELX54K-LINE AMERICA, INCSEATTLE, WACOURIERKCBKRICE, UNRUH, REYNOLDS COHOUSTON, TXDRESDENELX24INCHCAPE SHIPPING SERVICESSAN FRANCISCO, CACOURIERKCBKRICE, UNRUH, REYNOLDS COHOUSTON, TXDRESDENELX24INCHCAPE SHIPPING SERVICESSAN FRANCISCO, CAEVER APEX3FCX7EVERGREEN AMERICA CORP.BALTIMORE, MDEVER GENERALBKHYEVERGREEN AMERICA CORP.BALTIMORE, MDEVER GUDENBKHLEVERGREEN MARINE CORP. EVERGREEN BLDG 166, SEC 2 NEWARK, NJEVER GUDENBKHLEVERGREEN MARINE CORP.SAN FRANCISCO, CAGREEN COVEWC29380INTEROCEANSAN FRANCISCO, CAGREEN COVEWC29380INTEROCEANSAN FRANCISCO, CAGREEN COVEWC29380INTEROCEANSAN FRANCISCO, CAGREEN COVEWC29380INTEROCEAN SHIPPING GENCY, INCSEATTLE, WA </th <th>NAME OF SHIP</th> <th>CALL</th> <th>AGENT NAME</th> <th>RECRUITING PMO</th>	NAME OF SHIP	CALL	AGENT NAME	RECRUITING PMO
AROSIAV2SBGENSHIPPING CORPORATIONNEW ORLEANS, LAASPHALT COMMANDERWFINRICE UNRUH REYNOLDSNEW ORLEANS, LAASPHALT COMMANDERWFINRICE UNRUH REYNOLDSNEW ORLEANS, LAGUNGA ORKID TIGA9MBS3MALAYSIAN INTERNATIONAL SHIPPING CO.SEATTLE, WACAPRICORNPDAYB.V. KUSTVAARTBEDRIJF MOERMANBALTIMORE, MDCGM RENOIRELVZ8INCHAPE SHIPPING SERVICESNORFOLK, VACHANG-LINTIENC6FE6CHEVRON SHIPPING COSAN FRANCISCO, CACOLUMBIA BRIDGEELXS4K-LINE AMERICA, INCSEATTLE, WACOURIERKCBKRICE, UNRUH, REYNOLDS COHOUSTON, TXDRESDENELXZ4INCHCAPE SHIPPING SERVICESSAN FRANCISCO, CAENCHANTED ISLE3FMG2CSANEW ORLEANS, LAEVER APEX3FCX7EVERGREEN AMERICA CORP.BALTIMORE, MDEVER GOLDENBKHLEVERGREEN AMERICA CORP.BALTIMORE, MDEVER GUEST3ETV4EVERGREEN MARINE CORPORATIONBALTIMORE, MDEVER GUEST3FC09EVERGREEN AMERICA CORP.SEATTLE, WAGREEN COVEWC29380INTEROCEANSAN FRANCISCO, CAGREEN COVEWC29380INTEROCEANSAN FRANCISCO, CAGREEN COVEWC29380INTEROCEANSAN FRANCISCO, CAGUDRUN MAERSKOZPQ2MAERSK-SEALAND INCSEATTLE, WALADY MARYLANDWTV4008LIVING CLASSROOM FOUNDATIONBALTIMORE, MDNAGOYA EXPRESSSEL44INTERNATIONAL SHIPPING AGENCY, INCSEATTLE, WALA	ARIES HARMONY	3FEY7	LIBERA SHIP MANAGEMENT CO.	SEATTLE, WA
ASPHALT COMMANDERWFINRICE UNRUH REYNOLDSNEW ORLEANS, LABUNGA ORKID TIGA9MBS3MALAYSIAN INTERNATIONAL SHIPPING CO.SEATTLE, WACAPRICORNPDAYB.V. KUSTVAARTIBEDRIJF MOERMANBALTIMORE, MDCGM RENOIRELVZ8INCHAPE SHIPPING SERVICESNORFOLK, VACHANG-LIN TIENC6FE6CHE VRON SHIPPING COSAN FRANCISCO, CACOLUMBIA BRIDGEELXS4K.LINE AMERICA, INCSEATTLE, WACOURIERKCBKRICE, UNRUH, REYNOLDS COHOUSTON, TXDRESDENELXZ4INCHCAPE SHIPPING SERVICESSAN FRANCISCO, CAENCHANTED ISLE3FMG2CSANEW ORLEANS, LAEVER APEX3FCX7EVERGREEN AMERICA CORP.BALTIMORE, MDEVER GOLDENBKHYEVERGREEN AMERICA CORP.BALTIMORE, MDEVER GOLDENBKHLEVERGREEN MARICA CORP.BALTIMORE, MDEVER GUEST3FCV4EVERGREEN MARICA CORP.SEATTLE, WAFRONTIER ACEH3CHM. O. SHIP MGMT CO., LTD.JACKSONVILLE, FLGREEN COVEWCZ3380INTEROCEANSAN FRANCISCO, CAGREEN COVEWCZ3380INTEROCEANSAN FRANCISCO, CAGUDRUN MAERSKOZFQ2MAERSK-SEALANDINCNEW YORK CITY, NYHYUNDAI FRONTIERC6RF6HYUNDAI AMERICA SHIPPING AGENCY, INCSEATTLE, WALADY MARYLANDWTV4008LIVING CLASSROOM FOUNDATIONBALTIMORE, MDNAGOYA EXPRESSP3LE4INTERNATIONAL SHIPPING AGENCY, INCSEATTLE, WANAGOYA EXPRESSP3LE4INTERNATIONAL SHIPPING CO, INC<	ARISO	3FHJ6	SENSO CO. LTD (K-LINE SHIP MANG.)	SEATTLE, WA
BUNGA ORKID TIGA9MBS3MALAYSIAN INTERNATIONAL SHIPPING CO.SEATTLE, WACAPRICORNPDAYB.V. KUSTVAARTBEDRIJF MOERMANBALTIMORE, MDCGM RENOIRELVZ8INCHAPE SHIPPING SERVICESNORFOLK, VACHANG-LIN TIENCGFE6CHEVRON SHIPPING SERVICESSAN FRANCISCO, CACOUMBIA BRIDGEELXS4K-LINE AMERICA, INCSEATTLE, WACOURIERKCBKRICE, UNRUH, REYNOLDS COHOUSTON, TXDRESDENELXZ4INCHCAPE SHIPPING SERVICESSAN FRANCISCO, CAENCHANTED ISLE3FMG2CSANEW ORLEANS, LAEVER APEX3FCX7EVERGREEN AMERICA CORP.BALTIMORE, MDEVER GOLDENBKHLEVERGREEN AMERICA CORP.BALTIMORE, MDEVER GOLDENBKHLEVERGREEN AMERICA CORP.BALTIMORE, MDEVER GUEST3ETV4EVERGREEN AMERICA CORP.SEATTLE, WAEVER GUEST3ETV4EVERGREEN AMERICA CORP.SEATTLE, WAFRONTIER ACEH3CHM. O. SHIP MGMT CO., LTD.JACKSONVILLE, FLGREEN COVEWCZ9380INTEROCEANSAN FRANCISCO, CAGUDRUN MAERSKOZPQ2MAERSK-SEALAND INCNEW YORK CITY, NYHYUNDAI FRONTIERC6RF6HYUNDAI AMERICA SHIPPING AGENCY, INCSEATTLE, WANAGOYA EXPRESSPJE4INTEROCANSONO FOUNDATIONBALTIMORE, MDNAGOYA EXPRESSPJE4INTEROCANSTONAL SHIPPING AGENCY, INCSEATTLE, WANAGOYA EXPRESSPJE4INTERORCANSTON SEATTLE, WAINAGNYA EXPRESSNAGOYA EXPRESSPJE4INTEROCALASSTON FOUND	AROSIA	V2SB	GENSHIPPING CORPORATION	NEW ORLEANS, LA
CAPRICORNPDAYB.V. KUSTVAARTBEDRIJF MOERMANBALTIMORE, MDCGM RENOIRELVZ8INCHAPE SHIPPING SERVICESNORFOLK, VACHANG-LIN TIENC6FE6CHEVRON SHIPPING COSAN FRANCISCO, CACOLUMBIA BRIDGEELXS4K-LINE AMERICA, INCSEATTLE, WACOURIERKCBKRICE, UNRUH, REYNOLDS COHOUSTON, TXDRESDENELXZ4INCHCAPE SHIPPING SERVICESSAN FRANCISCO, CAENCHANTED ISLE3FMG2CSANEW ORLEANS, LAEVER APEX3FCX7EVERGREEN AMERICA CORP.BALTIMORE, MDEVER GUEST3ETV4EVERGREEN AMERICA CORP.BALTIMORE, MDEVER GUEST3ETV4EVERGREEN AMERICA CORP.BALTIMORE, MDEVER QUEST3ETV4EVERGREEN AMERICA CORP.BALTIMORE, MDEVER UNITY3FCO9EVERGREEN AMERICA CORP.SEATTLE, WAFRONTIER ACEH3CHM.O. SHIP MGMT CO., LTD.JACKSONVILLE, FLGREEN DALEWCZ5238WATERMAN STEAMSHIP CORP.JACKSONVILLE, FLGUDRUN MAERSKOZFQ2MAERSK-SEALAND INCNEW YORK CITY, NYHYUNDAI FRONTIERC6RF6HYUNDAI AMERICA SHIPPING AGENCY, INCSEATTLE, WALADY MARYLANDWTV4008LIVING CLASSROOM FOUNDATIONBALTIMORE, MDNAGOYA EXPRESSP3LE4INTERNATIONAL SHIPPING AGENCY, INCSEATTLE, WANAGOYA EXPRESSP3LE4INTERNATIONAL SHIPPING CO., INCSEATTLE, WANAGOYA EXPRESSP3LE4INTERNATIONAL SHIPPING CO., INCSEATTLE, WANAGOYA EXPRESSP3LE4INTERNATIONA	ASPHALT COMMANDER	WFJN	RICE UNRUH REYNOLDS	NEW ORLEANS, LA
CGM RENOIRELVZ8INCHAPE SHIPPING SERVICESNORFOLK, VACHANG-LIN TIENC6FE6CHEVRON SHIPPING COSAN FRANCISCO, CACOLUMBIA BRIDGEELXS4K-LINE AMERICA, INCSEATTLE, WACOURIERKCBKRICE, UNRUH, REYNOLDS COHOUSTON, TXDRESDENELXZ4INCHCAPE SHIPPING SERVICESSAN FRANCISCO, CAENCHANTED ISLE3FMG2CSANEW ORLEANS, LAEVER APEX3FCX7EVERGREEN AMERICA CORP.BALTIMORE, MDEVER GENERALBKHYEVERGREEN AMERICA CORP.BALTIMORE, MDEVER GOLDENBKHLEVERGREEN AMERICA CORP.BALTIMORE, MDEVER GUEST3FC09EVERGREEN AMERICA CORP.BALTIMORE, MDEVER GUEST3FC09EVERGREEN AMERICA CORP.SEATTLE, WAFRONTIER ACEH3CHM. O. SHIP MGMT CO., LTD.JACKSONVILLE, FLGREEN COVEWCZ9380INTEROCEANSAN FRANCISCO, CAGREEN DALEWCZ5238WATERMAN STEAMSHIP CORP.SAN FRANCISCO, CAGUDRUN MAERSKOZFQ2MAERSK-SEALAND INCNEW YORK CITY, NYHYUNDAI FRONTIERC66F6HYUNDAI AMERICA SHIPPING AGENCY, INCSEATTLE, WALADY MARYLANDWTV4008LIVING CLASSROOM FOUNDATIONBALTIMORE, MDNAGOYA EXPRESSPJE44INTERNATIONAL SHIPPING CO., INCSEATTLE, WANORWEGIAN MAJESTYC60Y4ROYAL MAJESTYMIAMI, FLPATRIOTKGBQPORT METEOROLOGICAL OFFICERHOUSTON, TXPERSEUS LEADER3FB09NYK LINESJACKSONVILLE, FL	BUNGA ORKID TIGA	9MBS3	MALAYSIAN INTERNATIONAL SHIPPING CO.	SEATTLE, WA
CHANG-LIN TIENC6FE6CHEVRON SHIPPING COSAN FRANCISCO, CACOLUMBIA BRIDGEELXS4K-LINE AMERICA, INCSEATTLE, WACOURIERKCBKRICE, UNRUH, REYNOLDS COHOUSTON, TXDRESDENELXZ4INCHCAPE SHIPPING SERVICESSAN FRANCISCO, CAENCHANTED ISLE3FMG2CSANEW ORLEANS, LAEVER APEX3FCX7EVERGREEN AMERICA CORP.BALTIMORE, MDEVER GOLDENBKHYEVERGREEN AMERICA CORP.BALTIMORE, MDEVER GOLDENBKHLEVERGREEN AMERICA CORP.BALTIMORE, MDEVER GUEST3ETV4EVERGREEN AMERICA CORP.SEATTLE, WAFRONTIER ACEH3CHM.O. SHIP MGMT CO., LTD.JACKSONVILLE, FLGREEN COVEWC29380INTEROCEANSAN FRANCISCO, CAGREEN DALEWC25238WATERMAN STEAMSHIP CORP.JACKSONVILLE, FLGUDRUN MAERSKOZFQ2MAERSK-SEALAND INCNEW YORK CITY, NYHYUNDAI FRONTIERCGRF6HYUNDAI AMERICA SHIPPING AGENCY, INCSEATTLE, WANAGOYA EXPRESSP3LE4INTERNATIONAL SHIPPING CO, INCSEATTLE, WANORWEGIAN MAJESTYC60Y4ROYAL MAJESTYMIAMI, FLPARINOTKGBQPORY METEROCAL OFFICERHOUSTON, TXPOLYNESIADNMRINTEROCEAN STEAMSHIP CORPSAN FRANCISCO, CA	CAPRICORN	PDAY	B.V. KUSTVAARTBEDRIJF MOERMAN	BALTIMORE, MD
COLUMBIA BRIDGEELXS4K-LINE AMERICA, INCSEATTLE, WACOURIERKCBKRICE, UNRUH, REYNOLDS COHOUSTON, TXDRESDENELXZ4INCHCAPE SHIPPING SERVICESSAN FRANCISCO, CAENCHANTED ISLE3FMG2CSANEW ORLEANS, LAEVER APEX3FCX7EVERGREEN AMERICA CORP.BALTIMORE, MDEVER GENERALBKHYEVERGREEN AMERICA CORP.BALTIMORE, MDEVER GOLDENBKHLEVERGREEN AMERICA CORPORATIONBALTIMORE, MDEVER GUEST3ETV4EVERGREEN AMERICA CORP.SEATTLE, WAFRONTIER ACEH3CHM. O. SHIP MGMT CO., LTD.JACKSONVILLE, FLGREEN COVEWCZ9380INTEROCEANSAN FRANCISCO, CAGUDRUN MAERSKOZFQ2MAERSK-SEALAND INCNEW YORK CITY, NYGUDRUN MAERSKOZFQ2MAERSK-SEALAND INCNEW YORK CITY, NYNAGOYA EXPRESSP3LE4INTERNATIONAL SHIPPING AGENCY, INCSEATTLE, WANAGOYA EXPRESSP3LE4INTERNATIONAL SHIPPING CO., INCSEATTLE, WANORWEGIAN MAJESTYC60Y4ROYAL MAJESTYMIAMI, FLPATRIOTKGBQPORT METEOROLOGICAL OFFICERHOUSTON, TXPERSEUS LEADER3FB09NYK LINESJACKSONVILLE, FLPOLYNESIADNMRINTEROCEAN STEAMSHIP CORPSAN FRANCISCO, CA	CGM RENOIR	ELVZ8	INCHAPE SHIPPING SERVICES	NORFOLK, VA
COURIERKCBKRICE, UNRUH, REYNOLDS COHOUSTON, TXDRESDENELXZ4INCHCAPE SHIPPING SERVICESSAN FRANCISCO, CAENCHANTED ISLE3FMG2CSANEW ORLEANS, LAEVER APEX3FCX7EVERGREEN AMERICA CORP.BALTIMORE, MDEVER GENERALBKHYEVERGREEN AMERICA CORP.BALTIMORE, MDEVER GOLDENBKHLEVERGREEN AMERICA CORP.BALTIMORE, MDEVER GUEST3ETV4EVERGREEN MARINE CORP. EVERGREEN BLDG 166, SEC 2 NEWARK, NJEVER UNITY3FCO9EVERGREEN AMERICA CORP.SEATTLE, WAFRONTIER ACEH3CHM. O. SHIP MGMT CO., LTD.JACKSONVILLE, FLGREEN DALEWCZ9380INTEROCEANSAN FRANCISCO, CAGREEN DALEWCZ5238WATERMAN STEAMSHIP CORP.JACKSONVILLE, FLGUDRUN MAERSKOZFQ2MAERSK-SEALAND INCNEW YORK CITY, NYHYUNDAI FRONTIERC6RF6HYUNDAI AMERICA SHIPPING AGENCY, INCSEATTLE, WANAGOYA EXPRESSP3LE4INTERNATIONAL SHIPPING CO., INCSEATTLE, WANORWEGIAN MAJESTYC60Y4ROYAL MAJESTYMIAMI, FLPATRIOTKGBQPORT METEOROLOGICAL OFFICERHOUSTON, TXPERSEUS LEADER3FB09NYK LINESAACKSONVILLE, FLPOLYNESIADNMRINTEROCEAN STEAMSHIP CORPSAN FRANCISCO, CA	CHANG-LIN TIEN	C6FE6	CHEVRON SHIPPING CO	SAN FRANCISCO, CA
DRESDENELXZ4INCHCAPE SHIPPING SERVICESSAN FRANCISCO, CAENCHANTED ISLE3FMG2CSANEW ORLEANS, LAEVER APEX3FCX7EVERGREEN AMERICA CORP.BALTIMORE, MDEVER GENERALBKHYEVERGREEN AMERICA CORP.BALTIMORE, MDEVER GOLDENBKHLEVERGREEN AMERICA CORP.BALTIMORE, MDEVER GUEST3ETV4EVERGREEN AMERICA CORP.BALTIMORE, MJEVER GUEST3ETV4EVERGREEN AMERICA CORP.SEATTLE, WAFRONTIER ACEH3CHM. O. SHIP MGMT CO., LTD.JACKSONVILLE, FLGREEN DALEWCZ5380INTEROCEANSAN FRANCISCO, CAGREEN DALEWCZ5238WATERMAN STEAMSHIP CORP.JACKSONVILLE, FLGUDRUN MAERSKOZFQ2MAERSK-SEALAND INCNEW YORK CITY, NYHYUNDAI FRONTIERC6RF6HYUNDAI AMERICA SHIPPING AGENCY, INCSEATTLE, WANAGOYA EXPRESSP3LE4INTERNATIONAL SHIPPING CO., INCSEATTLE, WANORWEGIAN MAJESTYC60Y4ROYAL MAJESTYMIAMI, FLPATRIOTKGBQPORT METEOROLOGICAL OFFICERHOUSTON, TXPARISOL LEADER3FB09NYK LINESAAN FRANCISCO, CAPOLYNESIADNMRINTEROCEAN STEAMSHIP CORPSAN FRANCISCO, CA	COLUMBIA BRIDGE	ELXS4	K-LINE AMERICA, INC	SEATTLE, WA
ENCHANTED ISLE3FMG2CSANEW ORLEANS, LAEVER APEX3FCX7EVERGREEN AMERICA CORP.BALTIMORE, MDEVER GENERALBKHYEVERGREEN AMERICA CORP.BALTIMORE, MDEVER GOLDENBKHLEVERGREEN AMERICA CORP.BALTIMORE, MDEVER GUEST3ETV4EVERGREEN AMERICA CORP. EVERGREEN BLDG 166, SEC 2 NEWAK, NJEVER UNITY3FC09EVERGREEN MARINE CORP, EVERGREEN BLDG 166, SEC 2 NEWAK, NJFRONTIER ACEH3CHM. O. SHIP MGMT CO., LTD.JACKSONVILLE, FLGREEN COVEWCZ9380INTEROCEANSAN FRANCISCO, CAGUDRUN MAERSKOZFQ2MAERSK-SEALAND INCNEW YORK CITY, NYHYUNDAI FRONTIERC6RF6HYUNDAI AMERICA SHIPPING AGENCY, INCSEATTLE, WALADY MARYLANDWTV4008LIVING CLASSROOM FOUNDATIONBALTIMORE, MDNAGOYA EXPRESSP3LE4INTERNATIONAL SHIPPING CO., INCSEATTLE, WANORWEGIAN MAJESTYC60Y4ROYAL MAJESTYMIAMI, FLPATRIOTKGBQPORT METEOROLOGICAL OFFICERHOUSTON, TXPERSEUS LEADER3FB09NYK LINESJACKSONVILLE, FLPOLYNESIADNMRINTEROCEAN STEAMSHIP CORPSAN FRANCISCO, CA	COURIER	KCBK	RICE, UNRUH, REYNOLDS CO	HOUSTON, TX
EVER APEX3FCX7EVERGREEN AMERICA CORP.BALTIMORE, MDEVER GENERALBKHYEVERGREEN AMERICA CORP.BALTIMORE, MDEVER GOLDENBKHLEVERGREEN AMERICA CORPORATIONBALTIMORE, MDEVER GUEST3ETV4EVERGREEN AMERICA CORPORATIONBALTIMORE, MDEVER UNITY3FCO9EVERGREEN MARINE CORP. EVERGREEN BLDG 166, SEC 2 NEWARK, NJFRONTIER ACEH3CHM. O. SHIP MGMT CO., LTD.JACKSONVILLE, FLGREEN COVEWCZ9380INTEROCEANSAN FRANCISCO, CAGUDRUN MAERSKOZFQ2MAERSK-SEALAND INCNEW YORK CITY, NYHYUNDAI FRONTIERC6RF6HYUNDAI AMERICA SHIPPING AGENCY, INCSEATTLE, WALADY MARYLANDWTV4008LIVING CLASSROOM FOUNDATIONBALTIMORE, MDNAGOYA EXPRESSP3LE4INTERNATIONAL SHIPPING CO., INCSEATTLE, WANORWEGIAN MAJESTYC6OY4ROYAL MAJESTYMIAMI, FLPATRIOTKGBQPORT METEOROLOGICAL OFFICERHOUSTON, TXPERSEUS LEADER3FBO9NYK LINESJACKSONVILLE, FLPOLYNESIADNMRINTEROCEAN STEAMSHIP CORPSAN FRANCISCO, CA	DRESDEN	ELXZ4	INCHCAPE SHIPPING SERVICES	SAN FRANCISCO, CA
EVER GENERALBKHYEVERGREEN AMERICA CORP.BALTIMORE, MDEVER GOLDENBKHLEVERGREEN AMERICA CORPORATIONBALTIMORE, MDEVER GUEST3ETV4EVERGREEN MARINE CORP, EVERGREEN BLDG 166, SEC 2 NEWARK, NJEVER UNITY3FCO9EVERGREEN AMERICA CORP.SEATTLE, WAFRONTIER ACEH3CHM. O. SHIP MGMT CO., LTD.JACKSONVILLE, FLGREEN COVEWCZ9380INTEROCEANSAN FRANCISCO, CAGUDRUN MAERSKOZFQ2MAERSK-SEALAND INCNEW YORK CITY, NYHYUNDAI FRONTIERC6RF6HYUNDAI AMERICA SHIPPING AGENCY, INCSEATTLE, WALADY MARYLANDWTV4008LIVING CLASSROOM FOUNDATIONBALTIMORE, MDNAGOYA EXPRESSP3LE4INTERNATIONAL SHIPPING CO., INCSEATTLE, WANORWEGIAN MAJESTYC60Y4ROYAL MAJESTYMIAMI, FLPATRIOTKGBQPORT METEOROLOGICAL OFFICERHOUSTON, TXPERSEUS LEADER3FBO9NYK LINESJACKSONVILLE, FLPOLYNESIADNMRINTEROCEAN STEAMSHIP CORPSAN FRANCISCO, CA	ENCHANTED ISLE	3FMG2	CSA	NEW ORLEANS, LA
EVER GOLDENBKHLEVERGREEN AMERICA CORPORATIONBALTIMORE, MDEVER GUEST3ETV4EVERGREEN MARINE CORP, EVERGREEN BLDG 166, SEC 2 NEWARK, NJEVER UNITY3FCO9EVERGREEN AMERICA CORP, EVERGREEN BLDG 166, SEC 2 NEWARK, NJFRONTIER ACEH3CHM. O. SHIP MGMT CO., LTD.JACKSONVILLE, FLGREEN COVEWCZ9380INTEROCEANSAN FRANCISCO, CAGREEN DALEWCZ5238WATERMAN STEAMSHIP CORP.JACKSONVILLE, FLGUDRUN MAERSKOZFQ2MAERSK-SEALAND INCNEW YORK CITY, NYHYUNDAI FRONTIERC6F6HYUNDAI AMERICA SHIPPING AGENCY, INCSEATTLE, WANAGOYA EXPRESSP3LE4INTERNATIONAL SHIPPING CO., INCSEATTLE, WANORWEGIAN MAJESTYC6OY4ROYAL MAJESTYMIAMI, FLPATRIOTKGBQPORT METEOROLOGICAL OFFICERHOUSTON, TXPERSEUS LEADER3FB09NYK LINESJACKSONVILLE, FLPOLYNESIADNMRINTEROCEAN STEAMSHIP CORPSAN FRANCISCO, CA	EVER APEX	3FCX7	EVERGREEN AMERICA CORP.	BALTIMORE, MD
EVER GUEST3ETV4EVERGREEN MARINE CORP, EVERGREEN BLDG 166, SEC 2 NEWARK, NJEVER UNITY3FCO9EVERGREEN AMERICA CORP.SEATTLE, WAFRONTIER ACEH3CHM. O. SHIP MGMT CO., LTD.JACKSONVILLE, FLGREEN DALEWCZ9380INTEROCEANSAN FRANCISCO, CAGREEN DALEWCZ5238WATERMAN STEAMSHIP CORP.JACKSONVILLE, FLGUDRUN MAERSKOZFQ2MAERSK-SEALAND INCNEW YORK CITY, NYHYUNDAI FRONTIERC6RF6HYUNDAI AMERICA SHIPPING AGENCY, INCSEATTLE, WALADY MARYLANDWTV4008LIVING CLASSROOM FOUNDATIONBALTIMORE, MDNAGOYA EXPRESSP3LE4INTERNATIONAL SHIPPING CO., INCSEATTLE, WANORWEGIAN MAJESTYC6OY4ROYAL MAJESTYMIAMI, FLPATRIOTKGBQPORT METEOROLOGICAL OFFICERHOUSTON, TXPERSEUS LEADER3FB09NYK LINESJACKSONVILLE, FLPOLYNESIADNMRINTEROCEAN STEAMSHIP CORPSAN FRANCISCO, CA	EVER GENERAL	BKHY	EVERGREEN AMERICA CORP.	BALTIMORE, MD
EVER UNITY3FCO9EVERGREEN AMERICA CORP.SEATTLE, WAFRONTIER ACEH3CHM. O. SHIP MGMT CO., LTD.JACKSONVILLE, FLGREEN COVEWCZ9380INTEROCEANSAN FRANCISCO, CAGREEN DALEWCZ5238WATERMAN STEAMSHIP CORP.JACKSONVILLE, FLGUDRUM MAERSKOZFQ2MAERSK-SEALAND INCNEW YORK CITY, NYHYUNDAI FRONTIERC6RF6HYUNDAI AMERICA SHIPPING AGENCY, INCSEATTLE, WALADY MARYLANDWTV4008LIVING CLASSROOM FOUNDATIONBALTIMORE, MDNAGOYA EXPRESSP3LE4INTERNATIONAL SHIPPING CO., INCSEATTLE, WANORWEGIAN MAJESTYC6OY4ROYAL MAJESTYMIAMI, FLPATRIOTKGBQPORT METEOROLOGICAL OFFICERHOUSTON, TXPERSEUS LEADER3FBO9NYK LINESJACKSONVILLE, FLPOLYNESIADNMRINTEROCEAN STEAMSHIP CORPSAN FRANCISCO, CA	EVER GOLDEN	BKHL	EVERGREEN AMERICA CORPORATION	BALTIMORE, MD
FRONTIER ACEH3CHM. O. SHIP MGMT CO., LTD.JACKSONVILLE, FLGREEN COVEWCZ9380INTEROCEANSAN FRANCISCO, CAGREEN DALEWCZ5238WATERMAN STEAMSHIP CORP.JACKSONVILLE, FLGUDRUN MAERSKOZFQ2MAERSK-SEALAND INCNEW YORK CITY, NYHYUNDAI FRONTIERC6RF6HYUNDAI AMERICA SHIPPING AGENCY, INCSEATTLE, WALADY MARYLANDWTV4008LIVING CLASSROOM FOUNDATIONBALTIMORE, MDNAGOYA EXPRESSP3LE4INTERNATIONAL SHIPPING CO., INCSEATTLE, WANORWEGIAN MAJESTYC6OY4ROYAL MAJESTYMIAMI, FLPATRIOTKGBQPORT METEOROLOGICAL OFFICERHOUSTON, TXPERSEUS LEADER3FBO9NYK LINESJACKSONVILLE, FLPOLYNESIADNMRINTEROCEAN STEAMSHIP CORPSAN FRANCISCO, CA	EVER GUEST	3ETV4	EVERGREEN MARINE CORP, EVERGREEN BLDG 166, SI	EC 2 NEWARK, NJ
GREEN COVEWCZ9380INTEROCEANSAN FRANCISCO, CAGREEN DALEWCZ5238WATERMAN STEAMSHIP CORP.JACKSONVILLE, FLGUDRUN MAERSKOZFQ2MAERSK-SEALAND INCNEW YORK CITY, NYHYUNDAI FRONTIERC6RF6HYUNDAI AMERICA SHIPPING AGENCY, INCSEATTLE, WALADY MARYLANDWTV4008LIVING CLASSROOM FOUNDATIONBALTIMORE, MDNAGOYA EXPRESSP3LE4INTERNATIONAL SHIPPING CO., INCSEATTLE, WANORWEGIAN MAJESTYC60Y4ROYAL MAJESTYMIAMI, FLPATRIOTKGBQPORT METEOROLOGICAL OFFICERHOUSTON, TXPERSEUS LEADER3FBO9NYK LINESJACKSONVILLE, FLPOLYNESIADNMRINTEROCEAN STEAMSHIP CORPSAN FRANCISCO, CA	EVER UNITY	3FCO9	EVERGREEN AMERICA CORP.	SEATTLE, WA
GREEN DALEWCZ5238WATERMAN STEAMSHIP CORP.JACKSONVILLE, FLGUDRUN MAERSKOZFQ2MAERSK-SEALAND INCNEW YORK CITY, NYHYUNDAI FRONTIERC6RF6HYUNDAI AMERICA SHIPPING AGENCY, INCSEATTLE, WALADY MARYLANDWTV4008LIVING CLASSROOM FOUNDATIONBALTIMORE, MDNAGOYA EXPRESSP3LE4INTERNATIONAL SHIPPING CO., INCSEATTLE, WANORWEGIAN MAJESTYC6OY4ROYAL MAJESTYMIAMI, FLPATRIOTKGBQPORT METEOROLOGICAL OFFICERHOUSTON, TXPERSEUS LEADER3FBO9NYK LINESJACKSONVILLE, FLPOLYNESIADNMRINTEROCEAN STEAMSHIP CORPSAN FRANCISCO, CA	FRONTIER ACE	H3CH	M. O. SHIP MGMT CO., LTD.	JACKSONVILLE, FL
GUDRUN MAERSKOZFQ2MAERSK-SEALAND INCNEW YORK CITY, NYHYUNDAI FRONTIERC6RF6HYUNDAI AMERICA SHIPPING AGENCY, INCSEATTLE, WALADY MARYLANDWTV4008LIVING CLASSROOM FOUNDATIONBALTIMORE, MDNAGOYA EXPRESSP3LE4INTERNATIONAL SHIPPING CO., INCSEATTLE, WANORWEGIAN MAJESTYC6OY4ROYAL MAJESTYMIAMI, FLPATRIOTKGBQPORT METEOROLOGICAL OFFICERHOUSTON, TXPERSEUS LEADER3FBO9NYK LINESJACKSONVILLE, FLPOLYNESIADNMRINTEROCEAN STEAMSHIP CORPSAN FRANCISCO, CA	GREEN COVE	WCZ9380	INTEROCEAN	SAN FRANCISCO, CA
HYUNDAI FRONTIERC6RF6HYUNDAI AMERICA SHIPPING AGENCY, INCSEATTLE, WALADY MARYLANDWTV4008LIVING CLASSROOM FOUNDATIONBALTIMORE, MDNAGOYA EXPRESSP3LE4INTERNATIONAL SHIPPING CO., INCSEATTLE, WANORWEGIAN MAJESTYC60Y4ROYAL MAJESTYMIAMI, FLPATRIOTKGBQPORT METEOROLOGICAL OFFICERHOUSTON, TXPERSEUS LEADER3FB09NYK LINESJACKSONVILLE, FLPOLYNESIADNMRINTEROCEAN STEAMSHIP CORPSAN FRANCISCO, CA	GREEN DALE	WCZ5238	WATERMAN STEAMSHIP CORP.	JACKSONVILLE, FL
LADY MARYLANDWTV4008LIVING CLASSROOM FOUNDATIONBALTIMORE, MDNAGOYA EXPRESSP3LE4INTERNATIONAL SHIPPING CO., INCSEATTLE, WANORWEGIAN MAJESTYC6OY4ROYAL MAJESTYMIAMI, FLPATRIOTKGBQPORT METEOROLOGICAL OFFICERHOUSTON, TXPERSEUS LEADER3FBO9NYK LINESJACKSONVILLE, FLPOLYNESIADNMRINTEROCEAN STEAMSHIP CORPSAN FRANCISCO, CA	GUDRUN MAERSK	OZFQ2	MAERSK-SEALAND INC	NEW YORK CITY, NY
NAGOYA EXPRESSP3LE4INTERNATIONAL SHIPPING CO., INCSEATTLE, WANORWEGIAN MAJESTYC6OY4ROYAL MAJESTYMIAMI, FLPATRIOTKGBQPORT METEOROLOGICAL OFFICERHOUSTON, TXPERSEUS LEADER3FBO9NYK LINESJACKSONVILLE, FLPOLYNESIADNMRINTEROCEAN STEAMSHIP CORPSAN FRANCISCO, CA	HYUNDAI FRONTIER	C6RF6	HYUNDAI AMERICA SHIPPING AGENCY, INC	SEATTLE, WA
NORWEGIAN MAJESTYC60Y4ROYAL MAJESTYMIAMI, FLPATRIOTKGBQPORT METEOROLOGICAL OFFICERHOUSTON, TXPERSEUS LEADER3FBO9NYK LINESJACKSONVILLE, FLPOLYNESIADNMRINTEROCEAN STEAMSHIP CORPSAN FRANCISCO, CA	LADY MARYLAND	WTV4008	LIVING CLASSROOM FOUNDATION	BALTIMORE, MD
PATRIOTKGBQPORT METEOROLOGICAL OFFICERHOUSTON, TXPERSEUS LEADER3FBO9NYK LINESJACKSONVILLE, FLPOLYNESIADNMRINTEROCEAN STEAMSHIP CORPSAN FRANCISCO, CA	NAGOYA EXPRESS	P3LE4	INTERNATIONAL SHIPPING CO., INC	SEATTLE, WA
PERSEUS LEADER3FBO9NYK LINESJACKSONVILLE, FLPOLYNESIADNMRINTEROCEAN STEAMSHIP CORPSAN FRANCISCO, CA	NORWEGIAN MAJESTY	C6OY4	ROYAL MAJESTY	MIAMI, FL
POLYNESIA DNMR INTEROCEAN STEAMSHIP CORP SAN FRANCISCO, CA	PATRIOT	KGBQ	PORT METEOROLOGICAL OFFICER	HOUSTON, TX
	PERSEUS LEADER	3FBO9	NYKLINES	JACKSONVILLE, FL
SEA-LAND URUGUAY DGVZ STRACHAN SHIPPING CO. NORFOL K. VA	POLYNESIA	DNMR	INTEROCEAN STEAMSHIP CORP	SAN FRANCISCO, CA
	SEA-LAND URUGUAY	DGVZ	STRACHAN SHIPPING CO.	NORFOLK, VA
STAR HIDRA LAVN4 A/S BILLAGONG BALTIMORE, MD	STAR HIDRA	LAVN4	A/S BILLAGONG	BALTIMORE, MD
STAR HOSANGER LAXF4 WESTFAL-LARSEN MANAGEMENT AS. JACKSONVILLE, FL	STAR HOSANGER	LAXF4	WESTFAL-LARSEN MANAGEMENT AS.	JACKSONVILLE, FL
STAR IKEBANA S6BK STRACHAN SHIPPING CO. NORFOLK, VA	STAR IKEBANA	S6BK	STRACHAN SHIPPING CO.	NORFOLK, VA
STRONG PATRIOT WCZ8589 ANDERS WILLIAMS SHIP AGENCY NORFOLK, VA	STRONG PATRIOT	WCZ8589	ANDERS WILLIAMS SHIP AGENCY	NORFOLK, VA
TALISMAN LAOW5 BARBER SHIP MGMT AS JACKSONVILLE, FL	TALISMAN	LAOW5	BARBER SHIP MGMT AS	JACKSONVILLE, FL
UNITED SPIRIT ELYB2 CHIBA SHIPPING CO., LTD, KANPAI BLDG SEATTLE, WA	UNITED SPIRIT	ELYB2	CHIBA SHIPPING CO., LTD, KANPAI BLDG	SEATTLE, WA
USCGC GENTIAN NBHF COMMANDING OFFICER NORFOLK, VA	USCGC GENTIAN	NBHF	COMMANDING OFFICER	NORFOLK, VA
WEST DIANA 3FCZ4 MALAYA SHIP MANAGEMENT CO., INC - LEONIS BLDG BALTIMORE, MD	WEST DIANA	3FCZ4	MALAYA SHIP MANAGEMENT CO., INC - LEONIS BLDG	BALTIMORE, MD



VOS Program Awards and Presentations Gallery



Captain William L. Miles of the Lykes Navigator received a 1999 observing award from Jim Nelson PMO Houston.



Houston PMO Jim Nelson (right) presenting a 1999 VOS award to Captain Bob Groh of the **Sealand Florida** (formerly Nedlloyd Holland).







The tug **Seneca** took 98 observations during the month of August 2000, which was the most reported to weather offices in Alaska. Most of the observations were transmitted via e-mail and then encoded into BBXX format at WSO Kodiak. Pictured from left to right are 2nd Mate Roger Pederson and Chief Mate Charles T. Tessaro.



The Sealand Performance (KRPD) received a 1999 VOS award from Houston PMO Jim Nelson. Accepting the award was Captain Russell Woodill (center) with C/M Dana Ramsdell to his right and 2/M Douglas Vines to his right.



This picture was taken from the bridge of the **Cherry Valley (WIBK)** 40 miles from the center of Tropical Storm Helene.





The Northern Light from Tacoma received a VOS award plaque for 1999. Pictured left to right are Second Mate Dan Lunny, Captain Jack Hearn, and Third Mate Jed Comerford.



A 1999 VOS plaque was awarded to the **Ocean Palm** for the high quality of surface observations. Pictured left to right are Second Mate Thomas Nieves, Captain Kewn Yung Hwan, PMO Pat Brandow, Chief Mate Mario Monte, and Third Mate Joel Cabanas.



A 1999 VOS plaque was awarded to the **Kapitan Konev** for the high quality of weather observations. Pictured from the left are Captain A. Maurer and Third Mate B. Konev. The picture was taken by PMO Pat Brandow in Seattle. The vessel was named after the Third Mate's grandfather who was a Captain for Fesco Lines in the 1920s and 1930s.





Captain Indar Mohan Singh (left) of the M/V **Federal MacKenzie** is presented a certificate of achievement in the Canadian VOS program by Roland Kleer, PMO, Ontario Region.



The **Mekhanik Moldovanov** comes through with one of the honors for 1998 in the VOS awards program. The plaque was presented by Pat Brandow, PMO of Seattle. Pictured are Captain Valeriy Goryutskiyi (left) and Third Mate Dmitriy Bondarenko (right).





Brisk north winds and an icy harbor greet the crew of the **USCGC Storis** on their visit to Cold Bay, Alaska, which is at the tip of the Alaska peninsula at 55 degrees north and 162 degrees west. December of 1999 was one of Cold Bay's coldest months of all times.



National Weather Service employee Kimberly Vaughan is pictured here on the Cold Bay dock in front of the USCGC Storis in this January 2000 photo. "Four wheelers" are the preferred method of transportation by many local residents.

VOS Program



The Westwood Cleo was presented a VOS award for 1998. Pictured right to left are Captain Per Lien Steinar, PMO Pat Brandow, Third Officer Pedro Cariguitan, Chief Mate Frank Larsen, and Second Officer Joe Arboleda.



A 1998 VOS plaque was presented to the **NOAA Ship McArthur** for the high quality of surface weather observations. Pictured with PMO Pat Brandow of Seattle from the left are Commanding Officer Bill Sites and Third Mate Greg Hubner.



Our thanks go out to the USCGC Mellon (WHEC 717) for participation in the VOS program in 1998. Pictured right to left are Commanding Officer Robert Parker, PMO Pat Brandow of Seattle, and QM3 Osburn.



VOS Coop Ship Reports – May through August 2000

The National Climatic Data Center compiles the tables for the VOS Cooperative Ship Report from radio messages. The values under the monthly columns represent the number of weather reports received. Port Meteorological Officers supply ship names to the NCDC. Comments or questions regarding this report should be directed to NCDC, Climate DataDivision, 151 Patton Avenue, Asheville, NC 28801, Attention: Dimitri Chappas (828-271-4060 or dchappas@ncdc.noaa.gov).

SHIPNAME	CALL	PORT	MAY	JUN	JUL	AUG	TOTAL
1ST LT BALDOMERO LOPEZ	WJKV	Jacksonville	0	0	0	47	47
1ST LT JACK LUMMUS	WJLV	New York City	0	0	7	27	34
A. V. KASTNER	ZCAM9	Jacksonville	56	76	84	78	294
AALSMEERGRACHT	PCAM	Long Beach	0	13	13	4	30
ADVANTAGE	WPPO	Norfolk	32	11	7	8	58
AGDLEK	OUGV	Miami	0	7	6	1	14
AGNES FOSS	WYZ3112	Seattle	13	14	13	6	46
AGULHAS	3ELE9	Baltimore	38	42	42	0	122
AL FUNTAS	9KKX	Miami	6	18	5	0	29
AL SAMIDOON	9KKF	Houston	46	67	45	91	249
ALBEMARLE ISLAND	C6LU3	Newark	22	15	26	24	87
ALBERNI DAWN	ELAC5	Houston	14	55	0	25	94
ALBLASGRACHT	PCIG	Houston	4	24	23	47	98
ALEXANDER VON HUMBOLD	Y3CW	Miami	720	708	685	675	2788
ALFAMAR	TCYB	Norfolk	9	10	0	10	29
ALKMAN	C6OG4	Houston	11	9	10	2	32
ALLEGIANCE	WSKD	Norfolk	5	6	6	12	29
ALLIANCA AMERICA	DHGE	Baltimore	4	3	3	3	13
ALLIGATOR BRAVERY	3FXX4	Oakland	52	53	41	45	191
ALLIGATOR COLUMBUS	3ETV8	Seattle	20	18	62	50	150
ALLIGATOR FORTUNE	ELFK7	Seattle	7	7	5	5	24
ALLIGATOR GLORY	ELJP2	Seattle	31	45	21	31	128
ALLIGATOR HOPE	ELFN8	Seattle	2	2	1	1	6
ALLIGATOR LIBERTY	JFUG	Seattle	72	69	72	25	238
ALTAIR	DBBI	Miami	687	545	584	533	2349
AMBASSADOR BRIDGE	3ETH9	Oakland	54	43	65	45	207
AMERICA	WCY2883	New York City	0	28	34	43	105
AMERICA STAR	GZKA	Houston	89	84	80	76	329
AMERICAN MARINER	WQZ7791	Cleveland	0	13	9	16	38
ANASTASIS	9HOZ	Miami	0	0	0	1	1
ANATOLIY KOLESNICHENKO	UINM	Seattle	10	0	11	0	21
ANKERGRACHT	PCQL	Baltimore	10	21	24	12	67
APL CHINA	S6TA	Seattle	53	68	33	38	192
APL GARNET	9VVN	Oakland	5	1	2	12	20
APL JAPAN	S6TS	Seattle	28	36	28	68	160
APL KOREA	WCX8883	Seattle	7	34	44	21	106
APL PHILIPPINES	WCX8884	Seattle	25	26	26	39	116
APL SINGAPORE	WCX8812	Seattle	31	12	41	43	127
APL THAILAND	WCX8882	Seattle	37	40	52	19	148
APL TOURMALINE	9VVP	Oakland	67	46	62	47	222
APOLLOGRACHT	PCSV	Baltimore	0	28	4	21	53
AQUARIUS ACE	3FHB8	New York City	43	80	66	71	260
ARCO ALASKA	KSBK	Long Beach	14	9	3	7	33
ARCO CALIFORNIA	WMCV	Long Beach	2	0	4	1	7
ARCO FAIRBANKS	WGWB	Long Beach	0	52	5	12	69
ARCO INDEPENDENCE	KLHV	Long Beach	15	15	10	15	55
ARCO JUNEAU	KSBG	Seattle	15	0	0	0	15
ARCO SAG RIVER	WLDF	Long Beach	1	0	0	0	1
ARCO SPIRIT	KHLD	Long Beach	1	0	0	0	1
ARCO TEXAS	KNFD	Long Beach	5	8	9	7	29
ARCTIC OCEAN	C6T2062	Newark	2	0	8	20	30
ARIES HARMONY	3FEY7	Seattle	0	0	1	15	16
ARINA ARCTICA	OVYA2	Miami	36	60	68	62	226
ARISO	3FHJ6	Seattle	0	0	6	86	92
AROSIA	V2SB	New Orleans	0	0	0	62	62
			101	83	48		273

VOS Cooperative Ship Reports

Continued from Page 81

ATTORNER ELIJS Long Boach 54 38 39 20 38 ATLANTIC GYTER GONS4 Norfolk 25 14 220 11 72 ATLANTIC COMPANDON SKRE Newak 23 10 23 10 10 10 ATLANTIC COMPASI SKRD Norfolk 21 15 30 10 10 10 ATLANTIC COMPASI SKRD Norfolk 21 15 0 23 10 20 10	SHIP NAME	CALL	PORT	MAY	JUN	JUL	AUG	TOTAL
ATLANTIC CANTER CoKMS1 Norfolk 25 14 22 11 79 ATLANTIC COMPANDON SKRE Newark 13 15 31 17 189 ATLANTIC COMPASS SKUN Norfolk 13 33 17 180 ATLANTIC COMPASS SKUN Norfolk 16 23 29 32 ATLANTIC CRUPE COMM Balimore 5 12 16 0 32 29 68 ATLANTIC CRUPE COTADA COTADA New Achina 22 11 0 4 7 15 9 35 17 67 157 ATLANTIC RUP COTADA COPC Bagesch 17 7 75 157 157 BARBARAANDRIE COTADA CORGIS New Orleans 30 3 3 3 3 3 3 3 3 3 3 3 3 3 3 3 3 3 3	ASTORIA BRIDGE		e					
ATLANTIC COMPANION SKPE Neurals 33 16 55 15 99 ATLANTIC CONCRAT SKUZ Norfolk 0 3 00 0 3 ATLANTIC CONCRAT SKUZ Norfolk 0 3 00 0 3 ATLANTIC COLLAR CVC30 Nardak 0 16 22 12 0 0 42 ATLANTIC COLLAN CGRUSC Raimone 0 16 72 83 83 00 0 3 0 0 18 0 0 0 15 17 103 10 16 12 23 10 15 17 103 10 10 15 17 103 17 103 10								
ATLANTIC COMPASS SKUN Norlok 21 35 30 17 103 ATLANTIC CONVEYOR CONIJ Norlok 34 33 10 0 33 ATLANTIC CONVEYOR CONIJ Norlok 34 33 11 15 0 33 ATLANTIC CONVEYOR VCQD Bimmore 5 11 15 0 3 ATLANTIS KAOP New Orlens 22 16 2 35 30 17 183 BARAMA ANDRIE WTCP(I Long Beach 14 2 0 0 16 BARAMA ANDRIE WTCP(IT) Chackgoort 15 11 0 13 96 BARAMA ANDRIE WTCP(IT) Mamin 14 0 1 0 41 BARAMA ANDRIE WTCP(IT) Mamin 14 0 1 15 BARAMA ANDRIE WTCP(IT) Mamin 14 0 1 15 BLACKHAMAN								
ALLANTIC CONCRET SKGZ Norlok 0 3 0 0 3 ATLANTIC CONFUROR CR03 Norlok 54 32 17 23 107 ATLANTIC CREAN CC12064 Newark 0 16 23 29 62 ATLANTIC CALAND STAR CC12064 Newark 0 16 23 29 63 ALCALAND STAR CC12064 Balinosce 21 17 69 135 BARBARGAN SLAND CG0X Miani 30 21 17 69 135 BARNARGAN SLAND CG0X Miani 30 30 0 3 96 BARNARGON SLAND CGK15 New Orean 30 30 30 16 15 BACKIANW WINYOBI Scattle 20 22 0 0 42 16 15 BACKIANW WINYOBI Scattle 27 47 28 16 118 BARNARDO (UNTANA A WINYOBI New YoRA 10 0 33 110 115 <td< td=""><td></td><td></td><td></td><td></td><td></td><td></td><td></td><td></td></td<>								
ATLANTIC CONVEYOR CoN13 Norfolk 54 53 17 23 101 ATLANTIC CERN CCR2064 Newark 0 16 23 29 68 ATLANTIC CCEAN CCR2064 New Orlaam 21 19 0 42 ATLANTIS KAQP New Orlaam 21 17 69 45 ATLANTIS CR20K Maint 30 21 17 69 137 BARBARA ANDRIE WITCVID Colsage 26 23 23 96 BARBARA ANDRIE WITCVID Colsage 21 13 93								
ATLANTIC CRUE VCQM Bahmore 5 12 12 10 32 ATLANTIC CRUE KAQP New Orleans 22 11 60 23 29 68 ATLANTIS KAQP New Orleans 22 11 30 24 32 ATLANTIC CRUE COAVU Bahmore 61 27 25 32 21 15 BARBARA ANDRE WTCVM7 Long Beach 27 25 32 21 16 15 BAY BRIDGE ELIST Long Beach 27 25 32 10 15 BERIMOS SEA WTNANA COVY Mani 14 0 1 0 15 15 BERIMOS SEA WTNANA COVY Mani 14 0 23 16 16 118 BERIMOS SEA WTNANA WENSON Scattle 27 40 0 43 40 33 10 BUR GOMINN 3FPPA6 Scattle 23 36 44 40 33 100								
ATLANTIC OCEAN CCI2064 Newark 0 16 22 29 68 ATLANTIS KAQP New Orkanos 22 11 29 0 42 AUCKLAND STAR CGKV2 Bahmore 61 72 28 38 301 F.ALASKA WTQP Long Bach 14 2 0 0 157 BARENGTON ISLAND COK Maini 30 23 23 23 96 BELLONA BELLONA CGYY Maini 14 0 1 0 15 32 BERNA SEA CGKY Maini 14 0 1 0 15 32 16 118 16 118 16 118 16 118 18 16 118 18 16 118 16 118 16 118 16 118 16 118 16 118 16 118 16 118 16 118 16								
AUCKLAND STAR CGK'2 Balance 61 72 83 85 301 BARBARA ANDRIE WTCN07 Chicago 26 35 27 47 135 BARBARA ANDRIE WTCN07 Chicago 26 35 21 17 69 1371 BAY BRIDGE ELESY Long Beach 21 21 23 21 96 BAY BRIDGE ELESY Long Reach 20 23 21 97 93 BAY BRIDGE CGKUS New Orkenns 30 32 36 47 14 BERNA SEA WENNORI Scattle 20 22 0 0 42 41 BOHEME Stattle 21 70 0 24 41 10 35 116 118 BOHEME Stattle 23 35 48 10 33 10 12 44 14 14 14 14 14 14 14 14 14 14 14 14 14 14 14 14		-						
B.T. ALASKA WFQE Long Beach 14 2 0 0 15 BARBARA ANDRIE WFCM070 Chicago 26 23 21 12 21 29 23 23 23 23 23 23 23 23 23 23 23 23 23 23 24 105 25 23 23 24 105 25 23 24 10 13 98 26 24 10 15 25 23 10 0 15 26 24 14 25 23 10 0 14 27 24 14 145 22 10 0 24 141 105 115 116	ATLANTIS	KAQP	New Orleans	22	11	9	0	42
BARBARA ANDRIE WTC>407 Chicago 26 35 27 47 155 BARRINGTON ISLAND CGK Marri 30 21 17 69 157 BAY RIDGIE ELES7 Long Bach 27 25 23 21 96 BARNISTON SIA COYY Marria 14 0 1 0 15 BERNISTON SIA COYY Marria 14 0 2 2 0 0 42 BERNISTON SIA COYY Namin 14 0 2 0 0 24 16 165 BULEGONN STPNA New Sectific 27 0 0 24 118 BOHEMENE DIVN NWAGK CIYY 17 0 0 24 14 118 BOHEMENE DIVN DIVNER DIVNER 33 46 43 117 14 44 121 14 44 422 114 14 <t< td=""><td></td><td></td><td></td><td></td><td></td><td></td><td></td><td></td></t<>								
BARRINGTONISLAND CGQK Mamin 30 21 71 90 137 BULLONA JELAG Long Bach 27 21 21 20 BELLONA JELAG Long Bach 27 21 21 96 BELNOSEA CGYY Mamin 13 0 31 98 BERNASEA CGKY New Ordenna 30 32 36 47 145 BERNASEA CGKY New Yorderna 30 32 46 47 145 BERNASEN DGNB Hoaston 705 689 337 685 2416 BUIENOVA ZCAK2 Hoaston 705 689 337 685 2416 BY ADMIRAL ZCAK3 Seattle 33 36 48 01 117 BRICHTSTREE ZXAC Seattle 33 36 48 01 145 BRICHTSTREE ZXAC Seattle 33 36 6		-						
BAY BRIDGE ELÉS7 Long Beach 27 23 21 96 BELLONA 3E44 Jacksonville 36 31 0 1 0 15 BERNARDO QUINTANA CKVY Manni 14 0 1 0 15 BLACKHAWK WBN2081 Scattle 12 8 1 5 26 BLUE GENNRI 3TPAO Scattle 20 22 0 0 42 111 BLUE GENNRI 3TPAO Scattle 21 0 0 42 111 116								
BELLONA STEA4 Jacksonville 36 31 0 31 98 BERNA SEA CYY Maini 14 0 1 0 15 BERNA SEA WB2081 Scattle 12 8 1.5 2.6 BLUE ROVA 31PV6 Scattle 20 2.0 0 4.2 BULE ROVA 31PV6 Scattle 2.7 4.7 2.8 1.6 BOHTS XPRESS DCNN Houston 0.6 8.8 3.3 6.85 2.16 BON DXPRESS DCNN Houston 0.6 8.8 4.3 1.0 1.16 BRIGHT STATC DXAC Scattle 3.3 3.6 4.8 1.16 BRIGHT STATC DXAC Scattle 3.3 3.6 4.4 1.17 BURINS HARBOR WQ27040 Chicago 1.4 4.9 1.16 4.4 4.2 CALIFORNAL MURCHE 3.20 Chicago 1.4 4.4 4.4								
BERNANDO QUINTANA A CsYY Mami 14 0 1 0 15 BLANCKDO UNTANA A CSKJ5 New Orleams 30 22 30 47 145 BLARCKDAWK WBX2081 Scattle 20 22 0 0 42 BLUE GEMINI 37DV6 Scattle 27 47 7 0 24 11 BOHEME SIVY New York City 17 0 0 24 14 BONENERSES DGNB Houston 0 14 0 33 14 0 33 14 0 33 14 0 33 14 0 33 14 0 31 10 BATISH ADVEXTURE ZGAS Scattle 33 44 0 33 10 10 11 12 17 74 CALFORNIA MERCIN WB4520 Chaige 12 24 10 10 25 10 3 10								
BERNARDO QUINTANA A CrKU5 New Orleans 30 32 36 47 145 BLACKHAWK WB2081 Seartle 20 2 0 0 42 BLUE ROVA 3TPA6 Seartle 20 2.7 47 2.8 16 18 BOHENE STV New York City 17 0 0 2.4 41 BOHENE StrV New York City 17 0 0 2.4 41 BOHN EXPRESS DGNB Houston 0 1.4 17 4.6 77 BRIGHT PHOLNIX DXAG Seattle 43 34 40 33 110 BRICHSTATAR DXAG Seattle 33 46 41 41 44 CALLCTERI DXAG Seattle 52 38 42 9 10 46 CALLCTERI WG2/049 Chicago 12 2 40 0 26 42 49 <td< td=""><td></td><td></td><td></td><td></td><td></td><td></td><td></td><td></td></td<>								
BLUE COMN SPPA6 Searable 20 22 0 0 4.2 BULE NOVA SPDV6 Searable 2.7 4.7 2.8 1.6 1.18 BOHNE EXPRESS DONB Houston 0.7 6.89 3.37 6.68 2.416 BP ADMIRAL ZCAK2 Houston 0. 1.4 1.7 4.6 7.77 BRIGHT PHOENIX DXAG Seattle 3.3 3.6 4.4 0.0 1.11 BRIGHT PHOENIX DXAC Seattle 3.3 3.6 4.4 0.0 1.11 BRITSH ADVENTURE ZCAK3 Seattle 3.3 3.6 4.4 4.12 CALIFORNIA INFORMOR WQ2/049 Chicago 1.2 2.4 1.21 7.4 4.4 1.12 CALIFORNIA INFERV JBCN Nofola 0.0 8.0 0.8 0.0 8.0 0.8 2.4 1.81 CALIFORNIA MEECVT JBCN Nofola 0.0 2.5 1.3 <td< td=""><td></td><td></td><td></td><td></td><td></td><td></td><td></td><td></td></td<>								
BLUE NOVA SPUV6 Searable 27 47 28 16 118 BOMENE DKNP New York City 17 0 0 44 41 BADMIRAL ZCAR2 Hoaston 705 689 337 685 2416 BRIGHT STATE DXAC Scattle 43 34 40 33 110 BRIGHT STATE DXAC Scattle 33 44 0 31 110 BROKLYN BRIDGE ZEZ/P Okakand 26 27 45 51 149 BURNS IMARDOR WQZ7049 Chicago 123 84 121 84 121 CALICTERI MARDOR WQZ7049 Chicago 124 9 181 CALICTERI MARDOR 9 82 0 3 0 6 44 12 17 74 CALICTERI MARDOR PDAY Balimore 23 30 6 41 13 13 128 CAPR	-	WBN2081	Seattle	12	8	1	5	26
BOHELNESIVYNew York Cirg17002441BONN EXPRESSDONBHouston7056893376852416BP ADMRALZCAK2Houston0141746777BRIGHT PHOENIXDXAGScattle3336440331010BRITSH ADVENTUREZCAK3Scattle3336480117BROOKLYN BRIDGE3EZ/9Okhand2627455144BRUNSH ARBORWQZ7049Chicago149172464CALFORNIA HIGHWAYSHQ4Scattle52203101CALFORNIA HIGHWAYBRIQNorfolk0800808CALFORNIA HIGHWAYBRINNorfolk08008026CALFORNIA MERCURYJBCNNorfolk08008026CALFORNIA MERCURYBRINNorfolk08002611113	BLUE GEMINI	3FPA6	Seattle	20	22	0	0	42
BONN EXPRESS DGNR Houston 705 689 337 685 2416 BRADMIRAL CCAK2 Houston 0 14 17 685 77 BRIGHT STATE DXNG Scattle 33 444 0 33 110 BRITSTATE DXAC Scattle 33 444 0 34 141 0 44 91 17 24 64 BROSLIN BRIDGE WQZ7049 Chicago 123 84 121 84 412 CALFORNIA MIGHWAY 3FHQ4 Scattle 5 2 0 3 10 CALFORNIA MERCURY JGPN Scattle 21 24 64 13 128 CAPEKORN MEN Norolk 23 30 6 6 44 CALFORNIA MERCURY JERVIA Maimi 8 20 24 11 113 CARBERAN MERCY 3FPU4 Maimini 8 20 7 <td></td> <td></td> <td></td> <td></td> <td></td> <td></td> <td></td> <td></td>								
BP ADMRALZCAK2Houston014174677BRIGHT PHOENIXDXACScatule333643033110BRITSH ADVENTUREZCAK3Scatule3336480117BROOKLYN BRIDGE3EZ9Oakland26274551149BROOKLYN BRIDGE3EZ9Oakland262744412CALCTERWB4530Chicago149172464CALFORNIA HIGHWAYBFIQ4Scatule520310CALFORNIA MERCURYJGPNScatule212412774CAPE MAYJBCNNorfolk0808262412774CAPE MAYJBCNNorfolk080083664536366453636645363616141131001114143351361363513636136136361336136136333635136								
BRIGHT STATE DXNG Seattle 43 44 0 33 110 BRITHS HADVENTURE ZCAK3 Seattle 33 44 0 33 110 BRITISH ADVENTURE ZCAK3 Seattle 33 36 48 0 117 BRONELN BRIDGE W27049 Chicago 123 84 121 84 412 CALCTEE II W84520 Chicago 123 84 22 16 43 CALFORNIA MERCURY JERON Norolk 0 8 0 0 8 CAPE MAY JERON Norolk 0 8 0 0 2 CAPE MAY JERON Norolk 0 8 0 0 2 11 113 CAPE MAY JERON Norolk 0 3 0 1 11 CAPE MAY JERON Mamin 5 20 24 11 113 CAPE MAY MERAY </td <td></td> <td></td> <td></td> <td></td> <td></td> <td></td> <td></td> <td></td>								
BRIGHT STATTEDXACSeattle334403310BROOKLYN BRIDGE3EZJ9Oakland262745117BROOKLYN BRIDGE3EZJ9Oakland2384121844412CALCTER IIWB4520Chicago149172464CALIFORNIA HIGHWAYBHQ4Scattle520310CALFORNIA HIGHWAYBHQ4Scattle2124127774CAPERONIA HIGHWAYJBCNNorfolk08008CALFORNIA MERCURYJBCNNorfolk0800664CAPERONNA INGRECURYBCNNorfolk0800641CAPERONNA PRAYBCNMiani58202411113136641CAROLINAWYB1Jackonville3434333513664114141316161617161616161716								
BRITISH ADVENTURE ZCAK3 Seattle 33 36 48 00 117 BROOKLN PBRIDGE BZD9 Oakland 26 27 45 51 149 BURNS HARBOR WQZ7049 Chicago 12 84 121 84 412 CALTERIN HIGHWAY 3FH04 Seattle 5 2 0 3 10 CALFORNIA MERCURY JGPN Seattle 21 24 40 0 8 CAPE MAY JGPN Seattle 21 24 0 0 8 CAPE MAY JGPN Seattle 21 24 0 0 8 CAPE MAY JGPN Seattle 0 3 0 6 64 CAPE MAY BRIN MECN Norfolk 0 3 0 7 113 CAPE MAY BENN JBPN Jacksonville 34 34 34 136 CAPRIDORN KAXO <								
BROOKLYN BRIDCE 3EZJ9 Oakland 26 27 45 51 149 CALCTRE II WB4520 Chicago 14 9 17 24 64 CALFORNA HIGHWAY WB4520 Chicago 14 9 17 24 64 CALFORNA JUPITER ELKUS Long Beach 52 38 42 49 181 CALFORNA MERCURY JGPN Scattle 21 24 0 0 26 CAPRICORN PDAY Balimore 22 4 0 0 26 CAPRISCORN PDAY Balimore 2 4 0 0 6 41 CARDISEAN MERCY 3FPU4 Miani 0 35 0 6 44 45 26 13 128 CARDINA WYB1 Jacksonville 34 34 33 35 136 0 1 1 128 CARDINA WYB1 Jacksonville								
CALCTE III WB4520 Chicago 14 9 17 24 64 CALIFORNIA HGHWAY BFHQ4 Scattle 52 38 42 49 181 CALIFORNIA MERCURY BCN Long Beach 52 38 42 49 181 CAPERONA MERCURY BCN Norfolk 0 8 0 0 8 CAPRICORN IBCN Norfolk 0 8 0 0 26 CARIBERAN MERCY 3FRU4 Miami 0 35 0 6 41 CARDIAL PARADISE 3FRU4 Miami 58 20 24 11 113 CARONICAL PARADISE 3FRU4 Miami 58 20 24 11 136 CASON I. CALLAWAY WEAGQ New Orleans 0 3 0 1 10 1 CENTORY HIGHWAY NO.1 SFFH4 Houston 23 33 38 34 138 CENTURY HIGHWAY NO.1 SFFH4 Houston 29 42 46 25 142 </td <td></td> <td></td> <td></td> <td></td> <td></td> <td></td> <td></td> <td></td>								
CALFORNAHIGHWAY SFH04 Seatte 5 2 0 3 10 CALFORNA MERCURY JGPN Seatte 21 24 12 17 74 CAPE MAY JBCN Norfolk 0 8 0 8 CAPE MAY JBCN Norfolk 0 8 0 0 8 CAPT CORN PDAY Balmmore 22 4 0 0 26 CARDERAN MERCY 3FPU4 Miumi 0 35 0 6 41 CARDLIAN WYB1 Jacksonville 34 33 35 136 CAROLINA WYB1 Jacksonville 34 34 33 35 136 CABLELANA WYB1 Jacksonville 34 45 25 13 128 CELEBRATION H3GQ New Orleans 0 0 1 10 1 CENTURY HIGHWAY NO.1 #FF4 Houston 33 33	BURNS HARBOR	WQZ7049	Chicago	123	84	121	84	412
CALIFORNIA UPITER ELKÜ8 Long Beach 52 38 42 49 181 CALIFORNIA MEECURY JGPN Seartle 21 24 12 17 CAPE MAY JBCN Norfolk 0 8 0 0 86 CAPT STEVEN LBENNETT KAXO New Orleans 3 30 6 6 45 CARINGAL PARADISE 3FOB5 Miami 0 35 0 6 41 CARNIVAL PARADISE 3FOB5 Miami 0 3 0 7 10 CASON J. CALLAWAY WE4379 Chicago 44 45 26 13 128 CELTIC SEA CART Miami 0 0 0 1 1 CENTURY HIGHWAY #2 3EIB9 Long Beach 18 20 17 19 74 CENTURY HIGHWAY NO.1 3FF14 Houston 25 13 0 0 38 CENTURY HIGHWAY NO.1 3FB14 Houston 29 42 46 25 142 CGM RENOI	CALCITE II	WB4520						
CALEORNIA MERCURY JGPN Seaule 21 24 12 17 74 CAPE MAY JBCN Norfolk 0 8 0 0 25 CAPRICORN PDAY Balimore 22 4 0 0 26 CAPT STEVEN L BENNETT KAXO New Orleans 3 30 6 6 45 CARDISLAN MERCY 3FTU4 Miami 0 35 0 6 41 CARDIALAN WYBI Jacksonville 34 33 35 136 CAROLINA WYBI Jacksonville 34 44 33 35 136 CAROLINA WYBI Jacksonville 34 33 30 0 7 10 CELEBRATION H3GQ New Orleans 0 0 1 1 1 CENTURY HIGHWAY NO.1 3FF14 Houston 33 33 38 34 138 CENTURY HIGHWAY NO.1 3FF14 Houston 29 42 46 25 142 CGM RENOIR <td></td> <td></td> <td></td> <td></td> <td></td> <td></td> <td></td> <td></td>								
CAPE IGON PDAY Balimore 22 4 0 0 26 CAPPI STEVENL BENNETT KAXO New Orleans 3 30 6 6 45 CARINGON SFU4 Miami 0 35 0 6 41 CARINGAL PARADISE 3FOB5 Miami 58 20 24 11 113 CARON J, CALLAWAY WFBI Jacksonville 34 33 35 136 CASON J, CALLAWAY WFBR79 Chicago 44 45 26 13 128 CELTIC SFA CGRT Miami 0 0 0 1 1 CENTURY HIGHWAY #2 3EIB9 Long Beach 18 20 17 19 74 CENTURY HIGHWAY NO.1 3FB14 Houston 29 42 46 25 142 CENTURY HIGHWAY NO.1 3FB16 Houston 29 42 46 25 142 CHANGLIN TEM CAFE6 Oakland 0 0 9 312 24 66 66								
CAPRICORN PDAY Balimore 22 4 0 0 26 CAPT STEVEN LEENNETT KAXO New Orleans 3 30 6 6 44 CARIBBEAN MERCY 3IFU4 Miami 0 35 0 6 64 CARINIVAL PARADISE 3FD45 Miami 0 35 0 6 44 CAROLINA WYBI Jacksonville 34 34 33 35 136 CAROLINA WYBI Jacksonville 34 34 33 35 136 CAROLINA WYBI Jacksonville 34 34 33 36 17 19 CELEBRATION H3GQ New Orleans 0 0 0 1 1 CENTURY HIGHWAY NO.1 3FB14 Houston 25 13 0 0 38 CENTURY HIGHWAY NO.3 SINP Houston 29 42 46 25 142 CGM RENOIR								
CAPT STEVEN L BENNETT KAXO New Orleans 3 30 6 6 45 CARIBBEAN MERCY 3FOB5 Miami 0 35 0 6 41 CARIVAL PARADISE 3FOB5 Miami 58 20 24 11 113 CARONI, CALLAWAY WF81 Jacksonville 34 33 35 136 CASON J. CALLAWAY WE4879 Chicago 44 45 26 13 128 CELETCSEA CGRT Miami 0 0 0 1 1 CENTURY HIGHWAY W2 ELQX6 Miami 0 0 0 38 34 138 CENTURY HIGHWAY NO. 1 3FH4 Houston 25 13 0 0 38 24 168 22 142 CGM RENOR 20 0 0 38 12 CHATURY HIGHWAY NO. 3 SIPH Houston 29 42 46 25 142 CGM RENOR 20<								
$\begin{array}{c c c c c c c c c c c c c c c c c c c $						-		
CARNIVAL PARADISE 3FOB5 Miami 58 20 24 11 113 CAROLINA WBI Jacksonville 34 34 33 35 136 CASON J. CALLAWAY WE4879 Chicago 44 45 26 13 128 CELEDERATION H3GQ New Orleans 0 0 1 10 1 CENTURY ELQX6 Miami 0 0 1 0 1 CENTURY HIGHWAY #2 3E1B9 Long Beach 18 20 17 19 74 CENTURY HIGHWAY NO.1 3FFI4 Houston 25 13 0 0 38 CENTURY HIGHWAY NO.3 81NP Houston 29 42 46 25 142 CGM RENOIR ELVZ8 Norfolk 0 0 9 3 12 CHANG-LINTEN CefFE6 Okland 37 20 26 7 90 CHARGES M. BEEGHLEY W13108 Cleveland 11 5 2 10 28 CH								
CASON J. CALLAWAY WE4879 Chicago 44 45 26 13 128 CELEBRATION H3GQ New Orleans 0 3 0 7 10 CELTIC SEA C6RT Miami 0 0 1 1 CENTURY ELQX6 Miami 0 0 1 1 CENTURY HIGHWAY #2 31B9 Long Beach 18 20 17 19 74 CENTURY HIGHWAY NO. 1 3FF14 Houston 25 13 0 0 38 CENTURY LEADER NO. 1 3FB16 Houston 25 13 0 0 38 CENTURY LEADER NO. 1 3FB16 Houston 29 42 46 66 CHANG-LIN TIEN C6FE6 Oakland 0 0 9 3 12 CHALES NULSON WZE4539 Cleveland 11 5 2 10 28 CHALES M. BEEGHLEY W1308 Cleveland 11 5 2 10 28 CHENCAL TRADER KRGJ Jackson	CARNIVAL PARADISE	3FOB5	Miami	58		24	11	113
CELEBRATION H3GQ New Orleans 0 3 0 7 10 CELTIC SEA C6RT Miami 0 0 0 1 1 CENTURY HIGHWAY #2 BEJB9 Long Beach 18 20 17 19 74 CENTURY HIGHWAY NO.1 3FF14 Houston 33 33 38 34 138 CENTURY HIGHWAY NO.1 3FB16 Houston 29 42 46 25 142 CGM RENOIR ELVZ8 Norfolk 0 50 12 4 66 CHARLES E WILSON WZE4539 Cleveland 37 20 26 7 90 CHARLES E WILSON WZE4539 Cleveland 11 5 2 10 28 CHARLES M. BEEGHLEY WL3108 Cleveland 11 5 2 10 28 CHEXDAN KROY Miami 2 0 0 0 2 CHALES M. BEEGHLEY <t< td=""><td>CAROLINA</td><td>WYBI</td><td>Jacksonville</td><td>34</td><td>34</td><td>33</td><td></td><td>136</td></t<>	CAROLINA	WYBI	Jacksonville	34	34	33		136
CELTIC SEAC6RTMiami00011CENTURYELQX6Miami001011CENTURY HIGHWAY #23EIB9Long Beach1820171974CENTURY HIGHWAY NO. 13FFI4Houston33333834138CENTURY HIGHWAY NO. 13FFI6Houston29424625142CGM RENOIRELVZ8Norfolk05012466CHANG-LIN TIENC6FE6Oakland009312CHARLES BULANDC6TMiami60615755233CHARLES M. BEEGHLEYWL3108Cleveland11521028CHENCAL PIONEERKAFOHouston34182853133CHEMICAL TRADERKRGJJacksonville1300013CHESAPEAKE BAYWMLHHouston75388315211CHEVRON ARLZONAKGBEMiami7125832CHEVRON ARLZONAKGBEMiami7125832CHEVRON ARLZONAKGBEMiami7125832CHEVRON ARLZONAKGBEMiami7125832CHEVRON ARLZONAKGBEMiami7125832CHEVRON ARLZONAKGBEMiami712								
CENTURYELQX6Miami00101CENTURY HIGHWAY #23EJB9Long Beach1820171974CENTURY HIGHWAY NO.13FFI4Houston33333834138CENTURY HIGHWAY NO.38INPHouston25130038CENTURY LEADER NO.13FBI6Houston29424625142CGM RENOIRELVZ8Norfolk05012466CHANG-LIN TIENC6FE6Oakland009312CHARLES ISLANDC6TMiami60615755233CHARLES N. BEEGHLEYWL3108Cleveland11521028CHC NO.13FSL2Seatle05002CHEMICAL PIONEERKAFOHouston34182853133CHERY VALLEYWIBKHouston00233962CHESAPEAKE TRADERKGGMiami7125832CHEVRON ATLARADERKGBEMiami7125832CHEVRON ATLARADERKGBEMiami7125832CHEVRON ATLARADERKGBEMiami7125832CHEVRON ATLARADERKGBEMiami7125832CHEVRON ATLARADERKGBEMiami712								
CENTURY HIGHWAY #23EJB9Long Beach1820171974CENTURY HIGHWAY NO. 13FF14Houston33333834138CENTURY HIGHWAY NO. 13FF14Houston25130038CENTURY LEADER NO. 13FB16Houston29424625142CGM RENOIRELVZ8Norfolk009312CHARLES E. WILSONWZE4539Cleveland372026790CHARLES M. BEEGHLEYWL3108Cleveland11521028CHC NO. 13FSL2Scatte0002CHENESAKNCXMiami20002CHEMICAL PIONEERKAFOHouston34182853133CHEMICAL TRADERKRGJJacksonvile1300013CHESAPEAKE BAYWMLHHouston2938365108CHEVRON ATLANTICCGKY3New Ofteans6310441CHEVRON ATLANTICCGKY3New Ofteans6310012CHEVRON PERTHCGKQ8Oakland1526391696CHEVRON PERTHCGKQ8Oakland1526391696CHEVRON PERTHCGKA2New Ofteans63101222CHEVRON PERTHCGKQ8Oa								
CENTURY HIGHWAY NO.13FF14Houston33333834138CENTURY HIGHWAY_NO.381NPHouston25130038CENTURY LEADER NO.13FB16Houston29424625142CGM RENOIRELVZ8Norfolk05012466CHANG-LIN TIENC6FE6Oakland009312CHARLES E. WILSONWZE4539Cleveland372026790CHARLES BLANDC6JTMiami60615755233CHARLES M. BEEGHLEYWL3108Cleveland11521028CHENO.13FSL2Seattle05002CHEMICAL TRADERKAFOHouston34182853133CHERY VALLEYWIBKHouston293836511CHESAPEAKE BAYWILHHouston293836511CHEVRON ARIZONAKGBEMiami7125832CHEVRON ARIZONAKGBEMiaminore11102638CHEVRON ARIZONAKGBEMiaminore11102638CHEVRON ARIZONAKGBEMiaminore11102638CHEVRON MILLEYMIBHHouston9163460200CHEVRON MARIZONAKGBEMiaminore </td <td></td> <td></td> <td></td> <td></td> <td></td> <td></td> <td></td> <td></td>								
CENTURY HIGHWAY_NO.3 SINP Houston 25 13 0 0 38 CENTURY LEADER NO.1 3FBI6 Houston 29 42 46 25 142 CGM RENOIR ELVZ8 Norfolk 0 50 12 4 66 CHANG-LIN TIEN C6FE6 Oakland 0 0 9 3 12 CHARLES E. WILSON WZE4539 Cleveland 37 20 26 7 90 CHARLES M. BEEGHLEY WL3108 Cleveland 11 5 2 10 28 CHENCO.1 3FSL2 Seattle 0 5 0 0 2 CHEMICAL TRADER KAGJ Jacksonville 13 0 0 0 13 CHESAPEAKE BAY WIBK Houston 29 38 36 5 108 CHESAPEAKE BAY WIBK Houston 7 12 5 8 32 CHEVRON ARIZONA KGB								
CENTURY LEADER NO. 1 3FB16 Houston 29 42 46 25 142 CGM RENOIR ELVZ8 Norlak 0 50 12 4 66 CHANG-LINTIEN C6FE6 Oakland 0 0 9 3 12 CHARLES E. WILSON WZE4539 Cleveland 37 20 26 7 90 CHARLES B. BEEGHLEY WL3108 Cleveland 11 5 2 10 28 CHC NO.1 3FSL2 Seattle 0 5 0 0 2 CHEMICAL PIONEER KAFO Houston 34 18 28 53 133 CHEMICAL TRADER KRGJ Jacksonville 13 0 0 0 13 CHESAPEAKE BAY WIBK Houston 29 38 36 5 108 CHEVRON ARIZONA KGBE Mami 7 12 5 8 32 CHEVRON MARIZONA KGBE </td <td></td> <td></td> <td></td> <td></td> <td></td> <td></td> <td></td> <td></td>								
CHANG-LIN TIEN C6FE6 Oakland 0 0 9 3 12 CHARLES E. WILSON WZ24539 Cleveland 37 20 26 7 90 CHARLES M.BEEGHLEY CGT Miami 60 61 57 55 233 CHCNO.1 3FSL2 Seattle 0 5 0 0 2 CHEMICAL PIONEER KAFO Houston 34 18 28 53 133 CHERY VALLEY WIBK Houston 34 18 28 53 133 CHESAPEAKE TRADER KRGJ Jacksonville 13 0 0 0 13 CHESAPEAKE TRADER WIBK Houston 75 38 83 15 211 CHEVRON ARIZONA KGBE Miami 7 12 5 8 32 CHEVRON ATLANTIC C6KY3 New Orleans 6 31 0 4 41 CHEVRON FELUY C6HS </td <td></td> <td>3FBI6</td> <td>Houston</td> <td>29</td> <td>42</td> <td>46</td> <td>25</td> <td>142</td>		3FBI6	Houston	29	42	46	25	142
CHARLES E. WILSON WZE4539 Cleveland 37 20 26 7 90 CHARLES ISLAND CoT Miami 60 61 57 55 233 CHARLES M. BEEGHLEY WL3108 Cleveland 11 5 2 10 28 CHC NO.1 3FSL2 Seattle 0 5 0 0 2 CHEMICAL PRONEER KNCX Miami 2 0 0 0 13 CHEMICAL TRADER KRGJ Jacksonville 13 0 0 0 13 CHERRY VALLEY WIBK Houston 29 38 36 5 108 CHESAPEAKE BAY WMLH Houston 75 38 83 15 211 CHEVRON ARIZONA KGBE Miami 7 12 5 8 322 CHEVRON PEDRIDE C6KY3 New Orleans 6 31 0 4 41 CHEVRON MEMPLOYEE PRIDE C	CGM RENOIR	ELVZ8	Norfolk	0	50	12	4	66
CHARLES ISLAND C6JT Miami 60 61 57 55 233 CHARLES M. BEEGHLEY WL3108 Cleveland 11 5 2 10 28 CHC NO.1 3FSL2 Seattle 0 5 0 0 2 CHELSEA KNCX Miami 2 0 0 0 2 CHEMICAL PIONEER KAFO Houston 34 18 28 53 133 CHEMICAL TRADER KRGJ Jacksonville 13 0 0 0 13 CHESAPEAKE BAY WIBK Houston 29 38 36 5 108 CHEVRON ARIZONA KGBE Miami 7 12 5 8 32 CHEVRON ARIZONA KGBE Miami 7 12 5 8 32 CHEVRON ARIZONA KGBE Miami 7 12 5 8 32 CHEVRON ARIZONA KLHZ Oakland 12 0 0 0 12 CHEVRON SUSTAPI VKBR <td></td> <td></td> <td></td> <td></td> <td></td> <td></td> <td></td> <td></td>								
CHARLES M. BEEGHLEYWL 3108Cleveland11521028CHC NO.13FSL.2Seattle05005CHELSEAKNCXMiami20002CHEMICAL PIONEERKAFOHouston34182853133CHEMICAL TRADERKRGJJacksonville1300013CHERRY VALLEYWIBKHouston00233962CHESAPEAKE BAYWMLHHouston2938365108CHESAPEAKE TRADERWGZKHouston75388315211CHEVRON ARIZONAKGBEMiami7125832CHEVRON COLORADOKLHZOakland120012CHEVRON FELUYC6H55Baltimore11102638CHEVRON MISSISIPPIWSROakland75585831222CHEVRON SOUTH AMERICAZCAA2New Orleans3618142391CHEVRON WASHINGTONKFDBOakland123291972CHEVRON WASHINGTONKFDBOakland123291972CHEURON BALLYOakland123291972CHEURON SOUTH AMERICAZCAA2New Orleans3618142391CHEURON WASHINGTONKFDBOakland12 <td></td> <td></td> <td></td> <td></td> <td></td> <td></td> <td></td> <td></td>								
CHC NO.13FSL2Seattle05005CHELSEAKNCXMiami20002CHEMICAL PIONEERKAFOHouston34182853133CHEMICAL TRADERKRGJJacksonville1300013CHERRY VALLEYWIBKHouston00233962CHESAPEAKE BAYWMLHHouston2938365108CHESAPEAKE TRADERWGZKHouston75388315211CHEVRON ARIZONAKGBEMiami7125832CHEVRON ATLANTICC6KY3New Orleans6310441CHEVRON FELUYC6H5Baltimore11102638CHEVRON FELUYC6FH5Houston9163460200CHEVRON SOUTH AMERICAZCAA2New Orleans3618142391CHEVRON SOUTH AMERICAZCAA2New Orleans3618142391CHEVRON WASHINGTONKFDBOakland123291972CHEURON WASHINGTONKFDBOakland123291972CHEURON BARUZCAY7Jacksonville30104CHIQUITA BARUZCAY7Baltimore55543439182								
CHELSEAKNCXMiami20002CHEMICAL PIONEERKAFOHouston34182853133CHEMICAL TRADERKRGJJacksonville1300013CHERRY VALLEYWIBKHouston00233962CHESAPEAKE BAYWILHHouston2938365108CHESAPEAKE TRADERWGZKHouston75388315211CHEVRON ARIZONAKGBEMiami7125832CHEVRON ARIZONAKGBEMiami7120012CHEVRON COLORADOKLHZOakland120012CHEVRON FELUYC6FH5Houston9163460200CHEVRON PERTHC6KQ8Oakland75585831222CHEVRON WASHINGTONKFDBOakland123291972CHEVRON WASHINGTONKFDBOakland123291972CHEURON WASHINGTONKFDBOakland40232451CHEURON WASHINGTONKFDBOakland40232451CHEURON WASHINGTONKFDBOakland4030104CHIQUITA BARUZCAY7Jacksonville301044032451CH								
CHEMICAL PIONEERKAFOHouston34182853133CHEMICAL TRADERKRGJJacksonville1300013CHERRY VALLEYWIBKHouston00233962CHESAPEAKE BAYWMLHHouston2938365108CHESAPEAKE TRADERWGZKHouston75388315211CHEVRON ARIZONAKGBEMiami7125832CHEVRON ATLANTICC6KY3New Orleans6310441CHEVRON EMPLOYEE PRIDEC6MC5Baltimore11100023CHEVRON FELUYC6FH5Houston9163460200CHEVRON PERTHC6KQ8Oakland75585831222CHEVRON SOUTH AMERICAZCAA2New Orleans3618142391CHEVRON WASHINGTONKFDBOakland123291972CHEVRON WASHINGTONKFDBOakland40232451CHEURON ABARUZCAY7Jacksonville30104CHIQUITA BARUZCAY7Baltimore55543439182								
CHEMICAL TRADERKRGJJacksonville1300013CHERRY VALLEYWIBKHouston00233962CHESAPEAKE BAYWMLHHouston2938365108CHESAPEAKE TRADERWGZKHouston75388315211CHEVRON ARIZONAKGBEMiami71258322CHEVRON ATLANTICC6KY3New Orleans6310441CHEVRON COLORADOKLHZOakland1200012CHEVRON FELUYC6FH5Houston916346020CHEVRON MISSISSIPPIWXBROakland75585831222CHEVRON WASHINGTONKFDBOakland1526391696CHEVRON WASHINGTONKFDBOakland123291972CHEIF GADAOWEZDOakland40232451CHEURADAZCAY7Jacksonville30104CHIQUITA BARUZCAY7Baltimore55543439182								
CHERRY VALLEYWIBKHouston00233962CHESAPEAKE BAYWMLHHouston2938365108CHESAPEAKE TRADERWGZKHouston75388315211CHEVRON ARIZONAKGBEMiami7125832CHEVRON ATLANTICC6KY3New Orleans6310441CHEVRON COLORADOKLHZOakland1200012CHEVRON FELUYC6HF5Baltimore11102638CHEVRON MISSISSIPIWXBROakland75585831202CHEVRON SOUTH AMERICAZCAA2New Orleans3618142391CHEVRON WASHINGTONKFDBOakland123291972CHEIF GADAOWEZDOakland40232451CHEURON BARUZCAY7Jacksonville30104CHIQUITA BARUZCAY7Baltimore55543439182								
CHESAPEAKE TRADERWGZKHouston75388315211CHEVRON ARIZONAKGBEMiami7125832CHEVRON ARIZONAC6KY3New Orleans6310441CHEVRON COLORADOKLHZOakland1200012CHEVRON EMPLOYEE PRIDEC6MC5Baltimore11102638CHEVRON FELUYC6FH5Houston9163460200CHEVRON PERTHC6KQ8Oakland75585831222CHEVRON SOUTH AMERICAZCAA2New Orleans3618142391CHEVRON WASHINGTONKFDBOakland123291972CHEURON ARIZONAWEZDOakland40232451CHIQUITA BARUZCAY7Jacksonville30104CHIQUITA BELGIEC6KD7Baltimore55543439182			Houston		0			
CHEVRON ARIZONAKGBEMiami7125832CHEVRON ATLANTICC6KY3New Orleans6310441CHEVRON COLORADOKLHZOakland1200012CHEVRON EMPLOYEE PRIDEC6MC5Baltimore11102638CHEVRON FELLUYC6FH5Houston9163460200CHEVRON PERTHC6KQ8Oakland75585831222CHEVRON SOUTH AMERICAZCAA2New Orleans3618142391CHEVRON WASHINGTONKFDBOakland123291972CHEIF GADAOWEZDOakland40232451CHIQUITA BARUZCAY7Jacksonville30104CHIQUITA BELGIEC6KD7Baltimore55543439182	CHESAPEAKE BAY	WMLH	Houston	29	38	36	5	108
$\begin{array}{c c c c c c c c c c c c c c c c c c c $								
CHEVRON COLORADOKLHZOakland120012CHEVRON EMPLOYEE PRIDEC6MC5Baltimore11102638CHEVRON FELUYC6FH5Houston9163460200CHEVRON MISSISSIPPIWXBROakland75585831222CHEVRON PERTHC6KQ8Oakland1526391696CHEVRON SOUTH AMERICAZCAA2New Orleans3618142391CHEVRON WASHINGTONKFDBOakland123291972CHIEQ GADAOWEZDOakland40232451CHIQUITA BARUZCAY7Jacksonville30104CHIQUITA BELGIEC6KD7Baltimore55543439182								
CHEVRON EMPLOYEE PRIDEC6MC5Baltimore11102638CHEVRON FELUYC6FH5Houston9163460200CHEVRON MISSISSIPPIWXBROakland75585831222CHEVRON PERTHC6KQ8Oakland1526391696CHEVRON SOUTH AMERICAZCAA2New Orleans3618142391CHEVRON WASHINGTONKFDBOakland123291972CHIEQ GADAOWEZDOakland40232451CHIQUITA BARUZCAY7Jacksonville30104CHIQUITA BELGIEC6KD7Baltimore55543439182								
CHEVRON FELUY C6FH5 Houston 91 63 46 0 200 CHEVRON MISSISSIPPI WXBR Oakland 75 58 58 31 222 CHEVRON PERTH C6KQ8 Oakland 15 26 39 16 96 CHEVRON SOUTH AMERICA ZCAA2 New Orleans 36 18 14 23 91 CHEVRON WASHINGTON KFDB Oakland 12 32 9 19 72 CHEVRON WASHINGTON WEZD Oakland 4 0 23 24 51 CHIEQUITA BARU ZCAY7 Jacksonville 3 0 1 0 4 CHIQUITA BELGIE C6KD7 Baltimore 55 54 34 39 182								
CHEVRON MISSISSIPPIWXBROakland75585831222CHEVRON PERTHC6KQ8Oakland1526391696CHEVRON SOUTH AMERICAZCAA2New Orleans3618142391CHEVRON WASHINGTONKFDBOakland123291972CHIEF GADAOWEZDOakland40232451CHIQUITA BARUZCAY7Jacksonville30104CHIQUITA BELGIEC6KD7Baltimore55543439182								
CHEVRON PERTHC6KQ8Oakland1526391696CHEVRON SOUTH AMERICAZCAA2New Orleans3618142391CHEVRON WASHINGTONKFDBOakland123291972CHIEF GADAOWEZDOakland40232451CHIQUITA BARUZCAY7Jacksonville30104CHIQUITA BELGIEC6KD7Baltimore55543439182								
CHEVRON SOUTH AMERICAZCAA2New Orleans3618142391CHEVRON WASHINGTONKFDBOakland123291972CHIEF GADAOWEZDOakland40232451CHIQUITA BARUZCAY7Jacksonville30104CHIQUITA BELGIEC6KD7Baltimore55543439182								
CHEVRON WASHINGTONKFDBOakland123291972CHIEF GADAOWEZDOakland40232451CHIQUITA BARUZCAY7Jacksonville30104CHIQUITA BELGIEC6KD7Baltimore55543439182		-						
CHIQUITA BARUZCAY7Jacksonville30104CHIQUITA BELGIEC6KD7Baltimore55543439182								
CHIQUITA BELGIE C6KD7 Baltimore 55 54 34 39 182	CHIEF GADAO	WEZD	Oakland		0		24	51
CHIQUITA BREMEN ZCBC5 Miami 55 27 45 48 175								
	CHIQUITA BREMEN	ZCBC5	Mıami	55	27	45	48	175



Continued from Page 82

CHURDTA BERNAA ZCEBP Minni 69 99 87 58 234 CHURDTA ELESCHLAND ZCBBP Minni 60 61 47 27 195 CHURDTA FRANCES ZCBDP Minni 60 61 47 27 195 CHURDTA FRANCES ZCBDP Minni 60 61 47 27 123 44 44 144 CHURDTA NEDSELAND CARCA Minni 30 13 45 57 123 CHURDTA NEDSELAND CARCA Baltinone 42 60 66 50 218 CHURDTA NEDSELAND CARCA Baltinone 53 51 51 57 217 CHURDTA NEDSELAND CARCA Baltinone 53 51 51 57 217 CHURDTA NEDSELAND CARCA LangTeschan 1 15 15 16 16 CHURDTA NEDSELAND CARCA LangTeschan 1 16 10 <	SHIP NAME	CALL	PORT	MAY	JUN	JUL	AUG	TOTAL
CHIQUTA RLUESCILAND ZCIIB9 Mami 00 61 47 72 195 CHIQUTA RLUA CADD3 Baliance 20 23 44 48 141 CHIQUTA RLUA CADD3 Baliance 20 23 44 53 133 CHIQUTA NEDERLAND CADD3 Baliance 42 60 66 50 218 CHIQUTA NEDERLAND CADD4 Baliance 42 51	CHIQUITA BRENDA	ZCBE9	Miami			37	58	213
CHIQUITA FRANCES ZEBP Manne 39 58 68 53 218 CHIQUITA LAN CCBD7 Jackscorile 3 17 44 45 101 CHIQUITA JEAN ZCBP7 Jackscorile 3 18 45 50 101 CHIQUITA NUMPIRADD CKBD7 Manne 42 37 45 50 121 CHIQUITA SCHWEIZ CKBD2 Manni 43 30 52 56 172 CHIQUITA SCHWEIZ CKCDP Bultmore 28 36 52 56 172 CHIQUTA SCHWEIZ CKCMP Bultmore 28 36 53 217 14 10 CHIQUTA SCHWEIZ CKCMP Long Beach 61 74 75 84 10 13 36 61 101 20 13 14 10 CHIQUTA SCHWEIZ VCMPI Seath Seath 16 10 10 10 10 10 10	-							
CHUCHAIDA CORD5 Baltmore 26 23 44 48 [4] CHUCHA LON CORD5 Marni 39 13 34 35 163 CHUCHA LON CORD5 Marni 39 13 44 66 52 123 CHUCHA SCANDRAVIA CORD5 Balimore 42 51 65 121 CHUCHA SCANDRAVIA CORD7 Nerfalk 1 30 15 58 109 CHUCHA SCHPEZIC CORD9 Balimore 48 36 51 54 109 CHUANCH PHORIN PZRV Norfalk 1 13 66 30 21 CHUANCH PHORIN PZRV Marni 16 0 0 16 100 10 16 COLVANCH PHORIN PCRV6 Samila 16 0 10 16 COLVANCH PHORIN PRLV6 Samila 16 0 10 16 COLVANCH PHORIN PRLV6								
CHIOUTA JEAN ZCBB7 Jacksonville 0 17 14 55 1006 CHIQUTA NEDERLAND CAKD6 Balinore 42 60 66 50 128 CHIQUTA NEDERLAND CAKD6 Balinore 42 60 66 50 128 CHIQUTA NEDRIZA CAKD6 Balinore 42 60 66 50 128 CHIQUTA NOTORIZA CAKD7 Balinore 28 36 55 58 110 CHIOVANO ATLAS DOVH Balinore 28 36 66 50 173 48 48 200 145 200 100 155 63 90 100 155 63 98 100 155 63 98 100 155 63 98 100 155 63 98 100 155 63 98 100 155 63 98 100 155 63 98 100 100 153 100<								
CHUQUTAJOY ZERC2 Mamin 30 13 84. 37 123 CHUQUTA ROSTOCK ZCBD2 Miurri 48 37 46 55 181 CHUQUTA SCENDAVIA CCKD1 Baltance 22 51 51 57 111 CHUQUTA SCENDAVIA CCKD1 Baltance 23 36 55 54 116 CHUQUTA SCENDAVIA CCKDV Baltance 23 76 78 78 716 CHOVANO FIPOENN PEZPC Norolok 13 36 63 30 127 COASTAL MERCIANT WCN8960 Seattle 1 10 12 0 16 COULMELATAN WCN860 Seattle 0 0 13 30 16 33 30 16 33 30 16 13 30 16 33 16 33 16 30 30 16 133 30 16 33 16 133	-							
CHIÚUTIA ROSTOCK ZEBD2 Mami 48 37 476 56 187 CHIÚUTIA SCINNAVIA CGKD9 Balimore 28 36 52 56 172 CHIÚUTIA SCINNETZ CGKD9 Balimore 28 36 52 56 172 CHIVANCAT LAS DQVIH Scattle 64 37 27 41 160 CHY CANDANA CROK Mania 64 58 63 50 127 COASTAL MERCIANT WCX9906 Seattle 1 1 1 2 0 4 COLASTAL MERCIANT WCX9906 Seattle 1 1 1 2 0 4 COLASTAL MERCIANT WCX9904 Seattle 1 0 0 16 17 COLASTAL MERCIANT WS182018 Seattle 16 0 0 13 4 97 COLASTAL MERCIANT WS182018 Seattle 16 0 0 1	-							
CHIQUITA SCANDINAVIA C6KD4 Balimore 52 51 51 57 211 CHUQUTA SCHNDENIX DQVH Sauthe 64 57 27 41 160 CHUVANG ATLAS DQVH Sauthe 63 71 73 51 23 CHUVANG ATLAS DQVH Sauthe 63 71 73 51 23 CHUVANG ATLAS DQVH Nardolf 63 71 73 51 23 CMACGM MONET ELBAS New Orleans 46 71 7 63 36 109 COLASTAL SEA WCV5896 Scattle 31 36 63 14 138 COLASTAL SEA WCV5896 Scattle 31 34 38 63 135 COLMINIA REDCE H2SA Sauthe 6 0 36 210 COLMINIS STAR YERDS Norfolk 53 64 60 240 COLMINIS CANDA YERDS	CHIQUITA NEDERLAND	C6KD6	Baltimore	42	60	66	50	218
CHUQUTA SCHWEIZ C6KD9 Balance 28 86 52 56 179 CHO VANG PHOENIX PSZY6 Narfolk 1 36 15 58 110 CHO VANG PHOENIX PSZY6 Narfolk 1 36 58 11 60 CLEVELAND KGKA Houtoin 23 7 28 11 60 CLEVELAND KGKA Houtoin 23 7 28 11 60 CLEVELAND KGKA Houtoin 1 0 0 0 16 COLORADO KWFF Mainin 16 0 0 35 63 98 COLMBIAS FAR SELQ9 Balinnoc 8 10 35 0 133 COLMBINS CAMPA FIRDS Narfalk 55 64 98 223 COLMBINS CAMPA FIRDS Narfalk 56 64 98 98 210 COLMBINS CAMPA FIRDS Narfalk	-							
CHO YANG ATLAS DQVII Seatule 64 37 27 41 100 CITOYANG PILORINX EZY6 Nurfolk 1 36 15 58 110 CITY OP DRBAN GXIC Long Beach 65 74 728 11 69 CAA CGM MORET ELR&R New Orleans 46 58 63 50 217 CASTAL MERCHANT WCV5966 Seantle 1 1 0 3 4 178 COLLMBIA NERDOFE ELSK4 Seantle 16 0 35 0 53 COLLMBIA STAK WSR2018 Cleveland 0 0 31 4 173 COLLMBIA STAK WSR2018 Cleveland 0 0 0 13 4 173 COLLMBIAS CALIFORNIA ELUBS Norfolk 53 40 13 14 COLMBIAS CALIFORNIA ELUBS Norfolk 10 0 30 14 COLMMER SCANDA	-							
CHOVANOPPIOENIX PiZY6 Nordik 1 56 15 54 103 CLEVELAND KGXA Houston 23 7 28 11 69 CLEVELAND KGXA Houston 23 7 28 61 60 2217 COAXCAL MERCHANT WCV36960 Scattle 31 36 6 36 100 COLMALSAL MERCHANT WCV36960 Scattle 31 36 63 40 COLMBIA BRIDGE ELXS4 Scattle 31 44 58 0 135 COLMBIAS CALFORNA ELB37 Houston 38 40 135 0 210 COLMBIS CANDA FJRDS Nordik 65 64 60 36 220 COLMBIS CANDA FJRDS Nordik 65 48 60 154 20 141 COLMBIS CANDA FJRDS Nordik 60 3 40 154 COLMBIS CANDA F	-							
CITY OF DURBAN GXIC Long Beach 65 74 70 54 263 CMA CGM MONET ELR&6 New Orleans 46 58 63 50 217 COASTAL MERCHANT WCA'9846 Seattle 1 1 2 0 4 COASTAL MERCHANT WCA'9846 Seattle 1 1 0 0 0 16 COLOMADO KVE21 Marrai 10 0 0 0 16 15 COLUMBING WSD2018 Cleveland 0 0 13 4 97 COLUMBING CALIFORNIA ELUB7 Hoaston 3 44 58 0 11 COLUMBING CANDA PIRDE Norfolk 60 54 40 11 COLUMBING CANDA PIRDE Baltinone 1 0 0 11 10 COLUMBING CANDA PIRDE Hoaston 20 97 50 32 157 COLUMBING CRE								
CMA CGM MONET ELRAG New Orleans 46 58 6.3 50 217 COASTAL SEA WCA7944 Scattle 1 1 2 0 4 COASTAL SEA WCA7944 Scattle 0 0 35 6.3 98 COLORADO KWFE Mainin 16 0 0 35 6.4 98 COLUMBIAS CALIFORNIA ELDS7 Biaston 3 14 58 0 153 COLUMBIS CALIFORNIA ELDB7 Biaston 3 44 58 0 153 COLUMBIS CANADA ERDB7 Biaston 1 0 0 1 1 COLUMBIS CANADA ERDB7 Biaston 10 0 0 1 1 CONTSHIF AMERICA VER31 Hoaston 30 97 8.0 39 26 20 14 CONTSHIF AMERICA VER31 Hoaston 0 0 3 5 8								
COASTAL MERCHIANT WCV8096 Seattle 31 36 6 36 10 COLASTAL SRA WCV8096 Seattle 10 0 0 16 COLASTAL SRA WKWE Manni 16 0 0 3 63 98 COLUMBIA BRIDGE ELXS4 Seattle 0 0 13 44 17 COLUMBIA STAR WSB2018 Cleveland 0 0 13 36 13 30 33 14 35 0 133 13 36 14 35 0 133 10 133 14 17 10 0 133 14 15 0 133 14 15 0 133 14 15 10 11 0 0 13 14 15 10 11 10 0 11 10 13 12 10 11 10 13 12 10 11 10 10	CLEVELAND	KGXA	Houston	23		28		69
COASTAL,SEA WCA7944 Senthe 1 1 2 0 4 COLCRADO WFE Miami 16 0 0.35 6.63 98 COLUMBIA SRIDGE ELXS4 Settle 0 0 35 6.63 98 COLUMBIS CALIFORNIA ELUS7 Houston 33 4.4 5.8 6.0 3.63 COLUMBUS CALIFORNIA ELUS7 Houston 3.0 4.8 0.0 0.0 1 1 COLUMBUS CALIFORNIA ELUS7 Houston 3.0 4.8 0.0 0.0 1 1 CONTRIF MURTICA VERS Houston 3.0 9.7 8.0 2.9 1.6 CONTSHIF MUREICA VERS Houston 0 0.7 2.0 4.6 CONTSHIF MUREICA VERS Houston 0 7.8 2.9 4.6 CONTSHIF MUREICA VERS Houston 0 7.8 2.6 2.5 1.6 CORMURAT								
COLORADO KWFE Miani 16 0 0 0 16 COLUMBIA STAR WSB2018 Ceveland 0 0 13 4 17 COLUMBIX SAR WSB2018 Ceveland 0 0 13 4 17 COLUMBUS CALIFORNA ELUB7 Hoiston 33 44 38 0 135 COLUMBUS CANDAN PSR08 Norfolk 60 64 60 36 210 COLUMBUS CANDAN PSR08 Norfolk 60 0 0 1 1 CONDUREZZA RICE CGOK Baltimore 1 0 0 1 1 CONTSHIP AMERICA VTR23 Hoaston 30 38 25 22 117 CONTSHIP AMERICA VTR23 Hoaston 30 0 0 2 5 8 CORMORANT ARROW CGOP Seattle 6 1 0 0 0 2 2 5								
COLUMBIA RRIDGE ELXSA Seattle 0 55 63 98 COLUMBIA STAR SELQ9 Balimore 8 0 55 0 53 COLUMBINE CALIFORNIA ELUB7 Houston 33 44 55 0 235 COLUMBUS CALIFORNIA PERD8 Norfolk 55 64 29 80 228 COLUMBUS VACTERBURY PERD8 Norfolk 0 0 0 1 1 COLUMBUS VACTERBURY PERD8 Norfolk 0 0 0 1 1 CONDOLEZZA RICE CGOK Balimore 1 0 0 154 40 154 CONTSHIF PROBEAVOUR ZGBE7 Houston 50 97 80 25 22 171 CONTSHIF PROBEAVOUR CGIOP Seattle 6 7 22 9 44 CORMICANT ARROW CGIOP Seattle 6 1 0 55 56 <t< td=""><td></td><td></td><td></td><td></td><td></td><td></td><td></td><td></td></t<>								
COLUMERASTAR WSB2018 Cleveland 0 13 4 17 COLUMENC ALIFORNA ELOP Balimore 8 10 53 64 28 00 135 COLUMEUS CANDAD FBRD8 Norfolk 60 64 60 36 2210 COLUMEUS CANTERBURY ELUB6 Long Beach 0 0 0 1 1 CONDULEZZA RICE CGOK Balimore 1 9 50 45 40 154 CONTSHIF MARRICA YTEZ3 Houston 32 88 22 117 CONTSHIF SUCCESS ZCBE13 Houston 50 97 80 39 266 CORMORANT ARROW CG109 Seattle 6 7 22 9 44 CORNELIM MARESK OXIF2 Norfolk 0 0 33 5 8 CORNTSHIF SUCCESS CCBWTH CRAMER WTE319 Norfolk 1 10 16 333								
COLUNEUS CALEFORNIA ELUB7 Houston 33 44 58 0 135 COLUNBUS CANDADA PSRD8 Norfolk 65 54 60 36 210 COLUNBUS CANTERBURY ELUB6 Long Beach 0 0 0 1 1 CONDALEZZA RICE C60K Baltimore 1 0 0 0 1 CONTSHIP AMERICA V7BZ3 Houston 32 38 25 22 117 CONTSHIP AMERICA C65K Mainni 21 19 6 0 46 CONTSHIP AMERICA C61O9 Sattle 6 7 22 9 444 CORMORANT ARROW C61O9 Sattle 6 1 0 16 33 58 CORMORANT ARROW C81O9 Sattle 6 1 0 16 33 6 44 6 149 22 57 CORMORAT ARROW CRICAND CREK Houston								
COLUMBUS CANADA F3RD8 Norfolk 55 64 29 80 228 COLUMBUS VICTORIA ELUB6 Long Beach 0 0 0 1 1 CONDOLEZZARICE C6OK Balimore 1 0 0 1 1 CONTSHIF DEVACIA V7B23 Houston 19 50 45 40 154 CONTSHIF DEVACIA ZCBE3 Houston 50 97 80 39 266 CORMALSEX ZCBE3 Houston 50 64 19 9 46 CORMARAT ARROW C6IO9 Seattle 6 1 10 16 333 CORMITH CRAMER WTF3319 Norfoik 18 0 9 36 34 46 149 COURTINEY LURAMER ERU3 Mami 33 36 34 46 149 COURTINEY UNIVERSE ERU3 Mami 33 36 34 46 149	COLUMBINE	3ELQ9	Baltimore	8	10	35	0	53
COLUMBUS CANTERBURY ELUBs Norfolk 60 54 60 36 210 CONDUREZZA RICE C60K Balismore 1 0 0 0 1 CONDULEZZA RICE C60K Balismore 1 0 0 0 154 CONTSHIP AMERICA YPR23 Houston 32 38 25 22 117 CONTSHIP ZNCCESS ZCBE3 Houston 32 38 25 29 444 CORMARANT ARROW C6109 Scatel 6 7 22 9 454 CORMORANT ARROW CG109 Scatel 6 1 10 16 33 5 CORMICA RAMER WTB319 Norfolk 18 0 0 0 22 57 CORMURAY BURTON WE6970 Cleveland 17 26 18 0 6 COURTINEY BURTON WE6970 Cleveland 17 56 29 57								
COLUMBUS VICTORIA ELUB6 Long Beach 0 0 0 1 1 CONNDELEZZA RCE GOK Balimore 1 0 0 0 1 CONTSHIP AMERICA V7BZ3 Houston 32 38 25 22 117 CONTSHIP DEAVOUR ZCBE7 Houston 50 97 80 39 266 CORMALSEA CCBE3 Houston 50 97 80 39 266 CORMORANT ARROW CGIO9 Scattle 6 7 22 9 44 CORMUHA MARSK OKIP2 Norfolk 18 0 9 36 33 CORMUHY CRAMER WTB319 Norfolk 18 0 10 16 33 COURTINEY LURITON WE6970 Clevaland 17 26 18 0 16 COURTINEY LURITON WE6970 Maini 33 36 34 46 149 COURTINEY LUNIVERESE								
CONDLEEZZARICE CGOK Baltimore 1 0 0 0 1 CONTSHIP AMERICA VTBZ3 Houston 32 38 25 22 117 CONTSHIP AMERICA ZCBE3 Houston 32 38 25 22 117 CONTSHIP AMERICA ZCBE3 Houston 30 97 80 39 266 CORALSEA CGYW Miani 21 19 6 0 46 CORMORANT ARROW CGOD Scattle 6 1 0 9 9 35 CORMICR CRAMER WTB319 Norfolk 0 0 0 20 25 CORMITA CRAMER WTB319 Norfolk 18 0 0 22 9 36 COURTRY MURTON WE0970 Cleveland 17 26 18 22 57 COURTNEY BURTON WE070 Cleveland 17 26 25 25 55 CO								
CONTSHIP AMERICA V7B/23 Houston 19 50 45 40 154 CONTSHIP DEVAVUR ZCBE7 Houston 50 97 80 39 266 CONTSHIP SUCCESS ZCBE3 Houston 50 97 80 39 266 CORALSEA CORW Manni 21 19 6 0 46 CORMARAT ARROW Calo Scattle 6 1 0 3 5 8 CORMUTH CRAMER WTB319 Norfolk 18 0 0 0 26 26 COURTINEY BURTON WE5070 Cleveland 17 26 18 0 13 CROW OF SCANDINAVIA OKRA6 Manni 13 33 36 34 46 19 CSAV BRASILIA DGVS New York City 0 0 9 76 85 CSS MADSAN DGGG Norfolk 1 56 23 14 118			e					
CONTSHIP SUCCESSZCBE3Houston50978039266CORAL SEACGYWMiani21196046CORNELIA MAERSKOXIF2Norfolk00358CORWITH CRAMERWTE3319Norfolk18099356COSMOUNT SEAEKV03Scattle61101633CORMELA MAERSKWTE3319Norfolk18002626COURTREY BURTONWE6970Cleveland172618061COURTNEY LUTVERSEELRU3Miani33363446149CROW OF CANDINAVIAOXRA6Miani33363446149CSA VBRASILIADCVSNew York City0097685CSL CABODSXHSeattle58645756235CSM UNSKDHAFNew York City661922162DAGMAR MAERSKDHAFNew York City6619232318DAGMAR MAERSKDHAFNew York City661923124DAINA PORTLANDOXEH2Miani87100022DAISHIM MARU3FP56Seattle8284869234DIRECT CALODELWY5Long Beach2300022DIRECT FALCONELWY5Long Beach346 <t< td=""><td></td><td></td><td></td><td></td><td></td><td></td><td></td><td></td></t<>								
CORAL.SEA CGYW Miani 21 19 6 0 46 CORMORANTARROW CGIO Seatule 6 7 22 9 44 CORMORANTARROW OKID2 Norfolk 18 0 9 9 36 CORMORANTARROW MIE319 Norfolk 18 0 0 0 26 26 CORMORANTAR KCBK Houston 0 0 0 26 26 COURTNEY LURION WE6970 Cleveland 17 26 18 0 61 COURTNEY LURION WE6970 Cleveland 17 26 18 0 61 36 COURTNEY LURION WE6970 O Norfolk 19 76 75 75 77 77 78 76 235 75 76 235 75 76 235 75 76 235 75 76 235 75 76 235 75 76<	CONTSHIP ENDEAVOUR	ZCBE7	Houston	32	38	25	22	117
CORNORANT ARROW CG(09 Seatule 6 7 22 9 44 CORNELIA MARERS WTF3319 Norfolk 18 0 9 9 36 CORNUTH CRAMER WTF3319 Norfolk 18 0 9 9 36 COURLEY SEV03 Seatule 6 1 10 16 33 COURTNEY BURTON WE6970 Cleveland 17 26 18 0 61 COURTNEY BURTON WE6970 Cleveland 17 26 18 0 61 COURTNEY UNIVERSE ELRU3 Miami 33 36 34 46 149 CSA DRASLIA DGVS New York City 0 0 9 76 85 CSI CABO D5XH Seattle 58 64 57 52 162 DAGMAR MARSK DHAF New York City 66 19 25 52 162 DAGMAR MARSK DHAF								
CORNELIA MAERSK OXIP2 Norfolk 0 0 3 5 8 CORWITH CRAMER WTF3319 Norfolk 18 0 9 9 36 COSMOWAY 3EV03 Seattle 6 1 10 16 33 COURTNEYL KCBK Houston 0 0 0 26 6 COURTNEYL ZCAQ8 Baltimore 12 10 13 22 57 COURTNEYL ZCAQ8 Baltimore 12 10 0 36 36 CROWLEY UNIVERSE ELRU3 Miami 13 36 34 46 149 CSAV BRASILIA DGVS New York City 0 0 9 76 85 CSL CABO DSXH Scattle \$8 64 57 56 235 162 DAGMAR MAERSK DHAF New York City 66 19 25 22 162 DANIA PORTLAND OXEH2 <td></td> <td></td> <td></td> <td></td> <td></td> <td></td> <td></td> <td></td>								
CORWITH CRAMER WTF319 Norfolk 18 0 9 9 36 COSMOWAY 3EV03 Scattle 6 1 10 16 33 COURLER KCBK Houston 0 0 0 26 26 COURTNEY BURTON WE6970 Cleveland 17 26 18 0 61 COURTNEY L ZCAQ8 Baltimore 12 10 13 22 57 CROW OF SCANDINAVIA OXRA6 Miami 33 36 34 46 149 CSAV BRASELIA DGVS New York City 0 0 9 76 85 CSL CABO DSXH Seattle 58 64 57 55 235 CSS MDIANAR DHAF New York City 66 19 25 52 162 DAGMAR MAERSK DHAF New York City 68 91 356 162 DELAWARE BAY WMLG Houston							-	
COSNOWAY BEVO3 Seatle 6 1 10 16 33 COURLER KCBK Houston 0 0 0 26 26 COURTNEY BURTON WE6970 Cleveland 17 26 18 0 61 COURTNEY L ZCAQ8 Balimore 12 10 13 22 57 CROWLEY UNVERSE ELRU3 Miami 19 11 6 0 36 CROWN OF SCANDINAVIA OXRA6 Miami 33 36 34 46 149 CSAV BRASILIA DGVS New York City 0 0 9 76 85 CSS HUDSON CGDG Norfolk 1 56 20 11 118 DAGMAR MAERSK DHAF New York City 6 19 25 52 162 DANIA PORTLAND OXEH2 Miami 87 111 80 78 356 DEEALWARE BAY WMLG <t< td=""><td></td><td></td><td></td><td></td><td></td><td></td><td></td><td></td></t<>								
COURTNEY BURTON WE6970 Cleveland 17 26 18 0 61 COURTNEY L ZCAQ8 Baltimore 12 10 13 22 57 CRWLEY UNIVERSE ELRU3 Miami 19 11 6 0 36 CROWN OF SCANDINAVIA OXRA6 Miami 33 36 34 46 149 CSAV BRASILIA DGVS New York City 0 0 9 76 855 CSI CABO DSXH Scattle 58 64 57 56 235 CSS HUDSON CGDG Norfolk 1 56 20 41 118 DAMAR MAERSK DHAF New York City 66 19 25 52 162 DANIA PORTLAND OXEH2 Miami 87 111 80 78 356 DELAMARE BAY WALG Houston 27 30 18 68 19 DIRECT CANDOR ELWP7 </td <td></td> <td></td> <td></td> <td></td> <td></td> <td></td> <td>16</td> <td></td>							16	
COURNEY L ZCAQ8 Baltimore 12 10 13 22 57 CROWN OF SCANDINAVIA OXRA6 Miami 13 36 34 46 149 CSAV BRASILIA DGVS New York City 0 0 9 76 85 CSL CABO D5XH Scattle 86 57 56 235 CSS MUDSON CGDG Norfolk 1 56 20 41 118 DAGMAR MARERSK DHAF New York City 66 19 25 52 162 DAGMAR MARERSK DHAF New York City 66 19 25 52 162 DAIMAPORTLAND OXEH2 Miami 87 111 80 78 356 DELAWARE BAY WILG Houston 27 30 18 6 81 DRECT CAODOR ELWP7 Long Beach 62 75 81 69 232 DOR QUIOTE SPQP Ne			Houston					
CROWLEY UNIVERSE ELRU3 Miami 19 11 6 0 36 CROWN OF SCANDINAVIA OXRA6 Miami 33 36 34 46 149 CSAV BRASILIA DGVS New York City 0 0 9 76 85 CSL CABO DSXH Seattle 58 64 57 56 235 CSS HUDSON CGDG Norfolk 1 56 20 41 118 DAGMAR MAERSK DHAF New York City 66 19 25 52 162 DAILA PORTLAND OXEH2 Miami 87 111 80 78 356 DELALI WSVR Long Beach 23 23 58 58 162 DIRECT FAGLE ELW75 Long Beach 62 75 81 69 287 DOCK EXPRESS 20 PIRF Baltimore 32 0 0 0 32 DON QUIDTE SFOP							-	
CROWN OF SCANDINAVIA OXRA6 Miami 33 36 34 46 149 CSAV BRASILIA DGVS New York City 0 0 9 76 85 CSL CABO DSXH Seattle 58 64 57 56 235 CSS HUDSON CGDG Norfolk 1 56 20 41 118 DAGMAR MAERSK DHAF New York City 66 19 25 52 162 DAISHIN MARU 3FPS6 Seattle 82 84 86 92 344 DAIAI PORTLAND OXEH2 Miami 87 111 80 78 356 DELAWARE BAY WMLG Houston 27 30 18 6 81 DERCT FAGLE ELWY5 Long Beach 23 20 0 0 22 DIRECT FALCON ELWQ5 Long Beach 62 75 81 69 287 DOCK EXPRESS 20 PIRF								
CSAV BRASILIA DGYS New York City 0 0 9 76 85 CSL CABO D5XH Seattle 58 64 57 56 235 CSS HUDSON CGDG Norfolk 1 56 20 41 118 DAGMAR MAERSK DHAF New York City 66 19 25 52 162 DAISHIN MARU FPFS6 Seartle 82 84 86 92 344 DANIA PORTLAND OXEH2 Miami 87 111 80 78 356 DENALI WSVR Long Beach 23 23 58 58 162 DIRECT FAGLE ELWY5 Long Beach 22 0 0 0 22 DIRECT FAGLE ELWY5 Long Beach 23 0 0 0 32 DON QUIDTE SFQP New York City 18 35 53 13 121 DORAGOR MAERSK OXPW2								
CSL CABO D5XH Seattle 58 64 57 56 235 CSS HUDSON CGDG Norfolk 1 56 20 41 118 DAGMAR MAERSK DHAF New York City 66 19 25 52 162 DAISHIN MARU 3FPS6 Seattle 82 84 86 92 344 DANIA PORTLAND OXEH2 Miami 87 111 80 78 356 DELAWARE BAY WMLG Houston 27 30 18 6 81 DERECT CONDOR ELWP7 Long Beach 23 23 58 86 162 DIRECT CAGLE ELWP7 Long Beach 62 75 81 69 287 DOCK EXPRESS 20 PIRF Baltimore 32 0 0 32 DON QUIJOTE SFOP New York City 18 35 55 13 121 DORAGOER MAERSK OXPW2								
DAGMAR MAERSK DHAF New York City 66 19 25 52 162 DAISHIN MARU 3FPS6 Scatte 82 84 86 92 344 DANIA PORTLAND OXEH2 Miami 87 111 80 78 356 DELAWARE BAY WMLG Houston 27 30 18 6 81 DENALI WSVR Long Beach 23 23 58 58 162 DIRECT CONDOR ELWY5 Long Beach 43 0 0 0 43 DIRECT FALCON ELWQ5 Long Beach 62 75 81 69 227 DOCK EXPRESS 20 PIRF Baltimore 32 0 0 0 32 DON THE OLDENDORFF ELXC4 Scattle 34 23 29 21 107 DRAGOER MAERSK OXPW2 Long Beach 34 6 38 15 93 DUNCAN ISLAND						57	56	
DAISHIN MARU 3FPS6 Seattle 82 84 86 92 344 DANIA PORTLAND OXEH2 Miami 87 111 80 78 356 DELAWARE BAY WMLG Houston 27 30 18 6 81 DENALI WSVR Long Beach 23 23 58 58 162 DIRECT CADDOR ELWY7 Long Beach 43 0 0 0 43 DIRECT EAGLE ELWY5 Long Beach 62 75 81 69 287 DOC QUIJOTE SFQP New York City 18 35 55 13 121 DORTHE OLDENDORFF ELXC4 Seattle 34 6 38 15 93 DUHALLOW ZCBH9 Baltimore 38 67 78 52 235 DUNCAN ISLAND CG3130 Norfolk 0 10 219 224 453 EASTERN BRDGE CG179 </td <td>CSS HUDSON</td> <td></td> <td></td> <td></td> <td></td> <td></td> <td></td> <td></td>	CSS HUDSON							
DANIA PORTLAND OXEH2 Miami 87 111 80 78 356 DELAWARE BAY WMLG Houston 27 30 18 6 81 DENALI WSVR Long Beach 23 23 58 58 162 DIRECT CONDOR ELWP7 Long Beach 22 0 0 0 43 DIRECT EALCON ELWY5 Long Beach 62 75 81 69 287 DOCK EXPRESS 20 PIRF Baltimore 32 0 0 0 32 DOR QUJOTE SFQP New York City 18 35 55 13 121 DRAGOER MAERSK OXPW2 Long Beach 34 6 38 15 93 DUHALLOW ZCBH9 Baltimore 38 67 78 52 235 DUNCAN ISLAND CG3130 Norfolk 0 10 219 24 453 EXPLEQUEBECOIS CG3130<								
DELAWARE BAY WMLG Houston 27 30 18 6 81 DENALI WSVR Long Beach 23 23 58 58 162 DIRECT CONDOR ELWY5 Long Beach 22 0 0 0 22 DIRECT FALCON ELWQ5 Long Beach 62 75 81 69 287 DOCK EXPRESS 20 PJRF Baltimore 32 0 0 0 33 DON QUIJOTE SFQP New York City 18 35 55 13 121 DRAGOER MAERSK OXPW2 Long Beach 34 23 29 21 107 DRAGOER MAERSK OXPW2 Long Beach 34 6 38 67 78 52 235 DUNALLOW ZCBH9 Baltimore 38 67 78 52 235 DUNCAN ISLAND C63 N Miami 11 31 31 37 110								
DENALI WSVR Long Beach 23 23 58 58 162 DIRECT CONDOR ELWP7 Long Beach 22 0 0 0 22 DIRECT EAGLE ELWY5 Long Beach 43 0 0 0 43 DIRECT FALCON ELWQ5 Long Beach 62 75 81 69 287 DOCK EXPRESS 20 PIRF Baltimore 32 0 0 0 32 DON QUIJOTE SFQP New York City 18 35 55 13 121 DCRTHE OLDENDORFF ELXC4 Seattle 34 66 38 15 93 DUNAAN ISLAND CGJS Miami 11 31 31 37 110 E.P. LE QUEBECOIS CG3130 Norfolk 0 10 219 224 453 ECSTASY ELNC5 Miami 0 0 14 8 22 EDWIN H. GOTT WXQ4511 <td></td> <td></td> <td></td> <td></td> <td></td> <td></td> <td></td> <td></td>								
DIRECT CONDOR ELWP7 Long Beach 22 0 0 0 22 DIRECT EAGLE ELWY5 Long Beach 43 0 0 0 43 DIRECT FALCON ELWQ5 Long Beach 62 75 81 69 287 DOCK EXPRESS 20 PIRF Baltimore 32 0 0 0 32 DON QUIJOTE SFQP New York City 18 35 55 13 121 DRAGOER MAERSK OXPW2 Long Beach 34 6 38 15 93 DUHALLOW ZCBH9 Baltimore 38 67 78 52 235 DUNCAN ISLAND CG3130 Norfolk 0 10 219 224 453 EASTERN BRIDGE CG130 Miami 11 31 31 37 110 EXATERN BRIDGE CG130 Miami 0 0 14 8 22 35 33 148 </td <td></td> <td></td> <td></td> <td></td> <td></td> <td></td> <td></td> <td></td>								
DIRECT FALCON ELWQ5 Long Beach 62 75 81 69 287 DOCK EXPRESS 20 PJRF Baltimore 32 0 0 0 32 DON QUIJOTE SFQP New York City 18 35 55 13 121 DORTHE OLDENDORFF ELXC4 Seattle 34 6 38 15 93 DUHALLOW ZCBH9 Baltimore 38 67 78 52 235 DUNCAN ISLAND CG3130 Norfolk 0 10 219 224 453 EASTERN BRIDGE CG130 Norfolk 0 10 219 224 453 EOSTASY ELNC5 Miami 20 21 0 0 41 EOSTASY H3GR Miami 0 0 14 8 22 55 EDWIN H. GOTT WXQ4511 Chicago 42 38 35 33 148 EDYTH L C6	DIRECT CONDOR	ELWP7		22	0	0	0	22
DOCK EXPRES 20 PIRF Baltimore 32 0 0 32 DON QUIJOTE SFQP New York City 18 35 55 13 121 DORTHE OLDENDORFF ELXC4 Seattle 34 23 29 21 107 DRAGOER MAERSK OXPW2 Long Beach 34 6 38 15 93 DUHALLOW ZCBH9 Baltimore 38 67 78 52 235 DUNCAN ISLAND C6JS Miami 11 31 31 37 110 E.P LE QUEBECOIS CG3130 Norfolk 0 10 219 224 453 EASTERN BRIDGE C6JY9 Baltimore 56 13 18 46 133 ECSTASY ELNC5 Miami 0 0 14 8 22 EDGAR B. SPEER WQZ9670 Chicago 42 38 35 33 148 EDYTH L C6YC Balti								
DON QUIJOTE SFQP New York City 18 35 55 13 121 DORTHE OLDENDORFF ELXC4 Seattle 34 23 29 21 107 DRAGOER MAERSK OXPW2 Long Beach 34 6 38 15 93 DUHALLOW ZCBH9 Baltimore 38 67 78 52 235 DUNCAN ISLAND CG3I 30 Norfolk 0 10 219 224 453 EASTERN BRIDGE CG3130 Norfolk 0 10 219 224 453 ECSTASY BLNC5 Miami 20 21 0 0 41 ECSTASY H3GR Miami 0 0 14 8 22 EDGAR B. SPEER WQ29670 Chicago 114 84 85 82 365 ED YTH L C6YC Baltimore 26 54 55 28 163 EL MORO KCGH <t< td=""><td></td><td></td><td></td><td></td><td>-</td><td>-</td><td></td><td></td></t<>					-	-		
DORTHE OLDENDORFF ELXC4 Seattle 34 23 29 21 107 DRAGOER MAERSK OXPW2 Long Beach 34 6 38 15 93 DUHALLOW ZCBH9 Baltimore 38 67 78 52 235 DUNCAN ISLAND C6JS Miami 11 31 31 37 110 E.P. LE QUEBECOIS CG3130 Norfolk 0 10 219 224 453 EASTERN BRIDGE CG1Y9 Baltimore 56 13 18 46 133 ECSTASY ELNC5 Miami 0 0 14 8 22 EDGAR B. SPEER WQZ9670 Chicago 114 84 85 82 365 EDYTH L C6YC Baltimore 26 54 55 28 163 EL MORRO KCGH Miami 22 15 18 23 78 EL YUNQUE WGJT <								
DRAGOER MAERSK OXPW2 Long Beach 34 6 38 15 93 DUHALLOW ZCBH9 Baltimore 38 67 78 52 235 DUNCAN ISLAND C6JS Miami 11 31 31 37 110 E.P. LE QUEBECOIS CG3130 Norfolk 0 10 219 224 453 EASTERN BRIDGE CG1Y9 Baltimore 56 13 18 46 133 ECSTASY ELNC5 Miami 20 21 0 0 41 ECSTASY H3GR Miami 0 0 14 8 22 EDGAR B. SPEER WQ29670 Chicago 14 84 85 82 365 EDWIN H. GOTT WXQ4511 Chicago 42 38 35 33 148 EL YUNQUE WGJT Jacksonville 70 48 52 71 241 ELATION SFOC5 <td< td=""><td></td><td></td><td></td><td></td><td></td><td></td><td></td><td></td></td<>								
DUNCAN ISLAND C6JS Miami 11 31 31 37 110 E.P. LE QUEBECOIS CG3130 Norfolk 0 10 219 224 453 EASTERN BRIDGE CGJY9 Baltimore 56 13 18 46 133 ECSTASY ELNC5 Miami 20 21 0 0 41 ECSTASY H3GR Miami 0 0 14 8 22 EDGAR B. SPEER WQZ9670 Chicago 114 84 85 82 365 EDWIN H. GOTT WXQ4511 Chicago 42 38 35 33 148 EDYTH L C6YC Baltimore 26 54 55 28 163 EL MORO KCGH Miami 22 15 18 23 78 EL YUNQUE WGJT Jacksonville 70 48 52 71 241 ELATION 3FOC5 Miami								
E.P. LE QUEBECOIS CG3130 Norfolk 0 10 219 224 453 EASTERN BRIDGE C6JY9 Baltimore 56 13 18 46 133 ECSTASY ELNC5 Miami 20 21 0 0 41 ECSTASY H3GR Miami 0 0 14 8 22 EDGAR B. SPEER WQ29670 Chicago 114 84 85 83 3148 EDYTH L C6YC Baltimore 26 54 55 28 163 EL MORRO KCGH Miani 22 15 18 23 78 EL YUNQUE WGJT Jacksonville 70 48 52 71 241 ELATION 3FOC5 Miami 8 5 4 5 22 EMPIRE STATE KKFW New York City 15 36 13 0 64 ENCHANTMENT OF THE SEAS LAXA4 Miami 4 7 21 30 62 ENDEAVOR WAUW <td>DUHALLOW</td> <td>ZCBH9</td> <td>Baltimore</td> <td>38</td> <td>67</td> <td>78</td> <td></td> <td>235</td>	DUHALLOW	ZCBH9	Baltimore	38	67	78		235
EASTERN BRIDGE C6Y9 Baltimore 56 13 18 46 133 ECSTASY ELNC5 Miami 20 21 0 0 41 ECSTASY H3GR Miami 0 0 14 8 22 EDGAR B. SPEER WQZ9670 Chicago 114 84 85 82 365 EDWIN H. GOTT WXQ4511 Chicago 42 38 35 33 148 EDYTH L C6YC Baltimore 26 54 55 28 163 EL MORRO KCGH Miami 22 15 18 23 78 EL YUNQUE WGJT Jacksonville 70 48 52 71 241 ELATION 3FOC5 Miami 8 5 4 5 22 EMPIRE STATE KKFW New York City 15 36 13 0 64 ENCHANTED ISLE 3FMG2 New Orleans 0 0 44 21 65 ENDEAVOR WAUW <								
ECSTASY ELNC5 Miami 20 21 0 0 41 ECSTASY H3GR Miami 0 0 14 8 22 EDGAR B. SPEER WQ29670 Chicago 114 84 85 82 365 EDWIN H. GOTT WXQ4511 Chicago 42 38 35 33 148 EDYTH L C6YC Baltimore 26 54 55 28 163 EL MORO KCGH Miami 22 15 18 23 78 EL YUNQUE WGJT Jacksonville 70 48 52 71 241 ELATION 3FOC5 Miami 8 5 4 5 22 EMPIRE STATE KKFW New York City 15 36 13 0 64 ENCHANTED ISLE 3FMG2 New Orleans 0 0 44 21 65 ENCHANTMENT OF THE SEAS LAXA4 Miami 4 7 21 30 62 ENDEAVOR WAUW								
ECSTASY H3GR Miami 0 0 14 8 22 EDGAR B. SPEER WQ29670 Chicago 114 84 85 82 365 EDWIN H. GOTT WXQ4511 Chicago 42 38 35 33 148 EDYTH L C6YC Baltimore 26 54 55 28 163 EL MORO KCGH Miami 22 15 18 23 78 EL YUNQUE WGJT Jacksonville 70 48 52 71 241 ELATION 3FOC5 Miami 8 5 4 5 22 EMPIRE STATE KKFW New York City 15 36 13 0 64 ENCHANTED ISLE 3FMG2 New Orleans 0 0 44 21 65 ENCHANTMENT OF THE SEAS LAXA4 Miami 4 7 21 30 62 ENDEAVOR WAUW New York City 35 36 17 25 113								
EDGAR B. SPEER WQZ9670 Chicago 114 84 85 82 365 EDWIN H. GOTT WXQ4511 Chicago 42 38 35 33 148 EDYTH L C6YC Baltimore 26 54 55 28 163 EL MORRO KCGH Miami 22 15 18 23 78 EL YUNQUE WGJT Jacksonville 70 48 52 71 241 ELATION 3FOC5 Miani 8 5 4 5 22 EMPIRE STATE KKFW New York City 15 36 13 0 64 ENCHANTED ISLE 3FMG2 New Orleans 0 0 44 21 65 ENCHANTMENT OF THE SEAS LAXA4 Miani 4 7 21 30 62 ENDEAVOR WAUW New York City 35 36 17 25 113								
EDWIN H. GOTT WXQ4511 Chicago 42 38 35 33 148 EDYTH L C6YC Baltimore 26 54 55 28 163 EL MORRO KCGH Miami 22 15 18 23 78 EL YUNQUE WGJT Jacksonville 70 48 52 71 241 ELATION 3FOC5 Miani 8 5 4 5 22 EMPIRE STATE KKFW New York City 15 36 13 0 64 ENCHANTED ISLE 3FMG2 New Orleans 0 0 44 21 65 ENCHANTMENT OF THE SEAS LAXA4 Miani 4 7 21 30 62 ENDEAVOR WAUW New York City 35 36 17 25 113								
EL MORRO KCGH Miami 22 15 18 23 78 EL YUNQUE WGJT Jacksonville 70 48 52 71 241 ELATION 3FOC5 Miami 8 5 4 5 22 EMPIRE STATE KKFW New York City 15 36 13 0 64 ENCHANTED ISLE 3FMG2 New Orleans 0 0 44 21 65 ENCHANTMENT OF THE SEAS LAXA4 Miami 4 7 21 30 62 ENDEAVOR WAUW New York City 35 36 17 25 113	EDWIN H. GOTT	WXQ4511	Chicago	42	38	35	33	148
EL YUNQUE WGJT Jacksonville 70 48 52 71 241 ELATION 3FOC5 Miami 8 5 4 5 22 EMPIRE STATE KKFW New York City 15 36 13 0 64 ENCHANTED ISLE 3FMG2 New Orleans 0 0 44 21 65 ENCHANTMENT OF THE SEAS LAXA4 Miami 4 7 21 30 62 ENDEAVOR WAUW New York City 35 36 17 25 113								
ELATION 3FOC5 Miami 8 5 4 5 22 EMPIRE STATE KKFW New York City 15 36 13 0 64 ENCHANTED ISLE 3FMG2 New Orleans 0 0 44 21 65 ENCHANTMENT OF THE SEAS LAXA4 Miami 4 7 21 30 62 ENDEAVOR WAUW New York City 35 36 17 25 113								
EMPIRE STATE KKFW New York City 15 36 13 0 64 ENCHANTED ISLE 3FMG2 New Orleans 0 0 44 21 65 ENCHANTMENT OF THE SEAS LAXA4 Miami 4 7 21 30 62 ENDEAVOR WAUW New York City 35 36 17 25 113								
ENCHANTED ISLE 3FMG2 New Orleans 0 0 44 21 65 ENCHANTMENT OF THE SEAS LAXA4 Miami 4 7 21 30 62 ENDEAVOR WAUW New York City 35 36 17 25 113								
ENCHANTMENT OF THE SEAS LAXA4 Miami 4 7 21 30 62 ENDEAVOR WAUW New York City 35 36 17 25 113								
	ENCHANTMENT OF THE SEAS	LAXA4	Miami	4	7			62
ENDURANCE WAUU New York City 23 25 28 30 106								
	ENDURANCE	WAUU	New York City	23	25	28	30	106

VOS Cooperative Ship Reports

Continued from Page 83

SHIPNAME	CALL	PORT	MAY	JUN	JUL	AUG	TOTAL
ENERGY ENTERPRISE	WBJF	Baltimore	0	24	0	0	24
ENGLISH STAR	C6KU7	Long Beach	63	69	82	81	295
ENIF	9VVI	Houston	31	18	0	16	65
ENTERPRISE	WAUY	New York City	36	21	7	37	101
EVER DECENT	3FUO7	New York City	0	0	0	7	7
EVER DELIGHT	3FCB8	New York City	8	2	9	0	19
EVER DELUXE	3FBE8	Norfolk	6	6	8	0	20
EVER DEVOTE	3FIF8	New York City	14	5	0	4	23
EVER DYNAMIC	3FUB8	New York City	0	0	0	5	5
EVER GENERAL	BKHY	Baltimore	0	7	0	4	11
EVER GUIDE EVER LEVEL	3EVJ2 BKHJ	Seattle Miami	12 3	6 4	5 3	0	23 10
EVER RACER	3FJL4	Norfolk	0	4	1	0	10
EVER REFINE	3FSB4	New York City	2	3	0	13	18
EVER RESULT	3FSA4	Norfolk	5	0	9	0	14
EVER RIGHT	3FML3	Long Beach	17	3	11	3	34
EVER ROUND	3FQN3	Long Beach	0	4	3	0	7
EVER ULTRA	3FEJ6	Seattle	5	6	0	0	11
EVER UNION	3FFG7	Seattle	0	6	0	12	18
EVER UNISON	3FTL6	Long Beach	11	11	11	6	39
FAIRLIFT	PEBM	Norfolk	0	4	0	28	32
FANTAL MERCHANT	ELXB6	Seattle	0	36	53	58	147
FAUST	WRYX	Jacksonville	39	32	37	46	154
FEYZA	TCFJ	Newark	0	0	0	26	26
FIDELIO	WQVY	Jacksonville	45	44	47	54	190
FIGARO	S6PI	Newark	47	29	26	25	127
FRANCES HAMMER	KRGC	Jacksonville	8	15	0	0	23
FRANCES L	C6YE	Baltimore	26	35	29	15	105
FRANK A. SHRONTZ	C6PZ3	Oakland	5	31	3	57	96
FRANKFURT EXPRESS	9VPP	New York City	16	10	25	14	65
FRED R. WHITE JR	WAR7324 WPKD	Cleveland	0 28	7 41	0 47	0 55	7 171
GALVESTON BAY GANNET ARROW	C6QF5	Houston Seattle	28	41	47	55 0	1/1
GEETA	VRUL7	New Orleans	0	17	5	10	32
GEMINI	KHCF	New York City	0	0	0	2	2
GEORGE A. SLOAN	WA5307	Chicago	19	15	20	11	65
GEORGE SCHULTZ	C6FD4	Baltimore	8	10	7	6	31
GEORGE WASHINGTON BRIDGE	JKCF	Seattle	54	39	39	56	188
GEORGIA RAINBOW II	VRVS5	Jacksonville	24	49	0	75	148
GERD MAERSK	OZNC2	New York City	0	32	2	0	34
GINGA MARU	JFKC	Long Beach	0	0	56	84	140
GLOBAL LINK	WWDY	Baltimore	0	0	12	5	17
GLOBAL MARINER	WWXA	Baltimore	0	0	0	33	33
GLOBAL SENTINEL	WRZU	Baltimore	2	6	13	22	43
GLORIOUS SUCCESS	DUHN	Seattle	31	0	0	0	31
GOLDEN BEAR	NMRY	Oakland	65	45	64	55	229
GOLDEN GATE	KIOH	Long Beach	10	14	19	5	48
GOLDEN GATE BRIDGE	3FWM4	Long Beach	71	72	78	88	309
GRANDEUR OF THE SEAS	ELTQ9	Miami	16	11	4	0 21	31
GREAT LAND GREEN BAY	WFDP	Seattle	27 33	21 33	1 0	21	70 66
GREEN DALE	KGTH WCZ5238	Long Beach Jacksonville	0	5	0	18	23
GREEN ISLAND	KIBK	New Orleans	0	14	0	0	14
GREEN LAKE	KGTI	Baltimore	40	62	73	62	237
GREEN POINT	WCY4148	New York City	-10	0	0	02	1
GREEN RAINIER	3ENI3	Seattle	28	50	52	24	154
GREEN RIDGE	WRYL	Seattle	0	16	19	16	51
GRETE MAERSK	OZNF2	New York City	15	59	10	4	88
GROTON	KMJL	Newark	8	17	2	0	27
GUAYAMA	WZJG	Jacksonville	24	27	36	45	132
GUDRUN MAERSK	OZFQ2	New York City	0	0	2	53	55
GYPSUM BARON	ZCAN3	Norfolk	76	74	60	54	264
HADERA	ELBX4	Baltimore	40	46	32	91	209
HANJIN KEELUNG	P3VH7	Houston	11	5	11	3	30
HANJIN OSAKA	3EQD9	New York City	0	0	3	3	6
HEIDELBERG EXPRESS	DEDI	Houston	299	621	316	69	1305
HENRY HUDSON BRIDGE	JKLS	Seattle	66	60	61	42	229
HERBERT C. JACKSON	WL3972	Cleveland	5	4	0	0	9
HOEGH DENE	ELWO7	Norfolk	0	1	0	1	2
HOEGH DUKE	ELWP2	Norfolk	19	0	5	2	26
HONG KONG SENATOR HONSHU SILVIA	DEIP 3EST7	Seattle	31 5	33 11	29 11	22 0	115 27



Continued from Page 84

SHIPNAME	CALL	PORT	MAY	JUN	JUL	AUG	TOTAL
HOOD ISLAND	C6LU4	Miami	44	52	48	52	196
HUAL ASIA	C6QX7	New York City	1	4	0	1	6
HUMACAO	WZJB	Norfolk	35	40	36	36	147
HUMBERGRACHT	PEUQ	Houston	15	13	10	0	38
HUME HIGHWAY	3EJO6	Jacksonville	15	27	25	0	67
HYUNDAI DISCOVERY	3FFR6	Seattle	39 18	53	50 25	47 30	189
HYUNDAI FORTUNE	3FLG6 3FFS6	Seattle Seattle	18 6	44 7	35 0	30 2	127 15
HYUNDAI FREEDOM HYUNDAI FRONTIER	C6RF6	Seattle	0	0	0	2 34	15 34
HYUNDAI INDEPENDENCE	3FDY6	Seattle	13	14	4	13	44
HYUNDAI LIBERTY	3FFT6	Seattle	13	5	4	0	24
NDAMEX NEW YORK	C6W2034	New Orleans	10	1	0	0	12
NDIAN OCEAN	C6T2063	New York City	25	29	10	40	104
NDIANA HARBOR	WXN3191	Cleveland	113	98	55	67	333
NLAND SEAS	WCJ6214	Chicago	7	7	3	2	19
RENA ARCTICA	OXTS2	Miami	75	62	47	67	251
SLA DE CEDROS	3FOA6	Seattle	37	34	20	33	124
TB BALTIMORE	WXKM	Baltimore	19	41	4	12	76
TB MOBILE	KXDB	New York City	1	0	0	0	1
TB NEW YORK	WVDG	Newark	5	7	0	1	13
VARAN HUNTER	DNKL	Norfolk	0	0	10	38	48
WANUMA MARU	3ESU8	Seattle	87	91	99	82	359
. BENNETT JOHNSTON	C6QE3	Oakland	0	0	9	18	27
J.A.W. IGLEHART	WTP4966	Cleveland	0	0	7	0	7
JACKLYN M.	WCV7620	Chicago	17	19	9	12	57
ACKSONVILLE	WNDG	Baltimore	45	27	17	22	111
ADE PACIFIC	ELRY5	Seattle	0	4	3	0	7
AMES R. BARKER	WYP8657	Cleveland	0	0	0	11	11
EB STUART	WRGQ	Oakland	3	8	3	3	17
O CLIPPER	PFEZ	Baltimore	10	9	7	4	30
OHN G. MUNSON	WE3806	Chicago	45	36	29	14	124
OHN J. BOLAND	WF2560	Cleveland	0	0	1	0	1
OIDES RESOLUTION	D5BC	Norfolk	29	46	23	0	98
OSEPH	ELRZ8	Houston	29	33	17	12	91
OSEPH L. BLOCK	WXY6216	Chicago	1	0	0	0	1
KANIN	ELEO2	New Orleans	35	49	4	47	135
KAPITAN BOCHEK	P3NC5	Houston	1	0	0	0	1
KAPITAN BYANKIN	UAGK	Seattle	19	14	13	2	48
KAPITAN KONEV	UAHV	Seattle	58	84	55	71	268
KAPITAN MASLOV	UBRO	Seattle	0	10	41	35	86
KAREN ANDRIE	WBS5272	Chicago	2	12	9	8	31
KAREN MAERSK	OZKN2	Seattle	32	0	0	30	62
KATRINE MAERSK	OZLL2	New York City	4	10	0	0	14
KAUAI	WSRH	Long Beach	17	51	39	12	119
KAYE E. BARKER	WCF3012	Cleveland	15	5	2	0	22
KAZIMAH	9KKL	Houston	62	55	17	0	134
KEE LUNG	BHFN	Seattle	1	14	6	28	49
KEN KOKU	3FMN6	Seattle	0	0	9	0	9
KEN SHIN	YJQS2	Seattle	7	8	7	9	31
KENAI	WSNB	Houston	0	0	10	5	15
KENNETH E. HILL	C6FA6	Newark	10	4	9	3	26
KENNETH T. DERR	C6FA3	Newark	19	30	15	0	64
KENNICOTT	WCY2920	Seattle	0	0	0	2	2
KINSMAN INDEPENDENT	WUZ7811	Cleveland	48	49	0	0	97
KIRSTEN MAERSK	OYDM2	Seattle	38	11	0	0	49
KIWI ARROW	C6HU6	Houston	24	0	0	22	46
KNOCK ALLAN	ELOI6	Houston	83	65	78	72	298
KOELN EXPRESS	9VBL	New York City	733	713	725	732	2903
KURE	3FGN3	Seattle	23	22	15	21	81
AKE GUARDIAN	WAO9082	Chicago	2	0	0	0	2
LEE A. TREGURTHA	WUR8857	Cleveland	0	7	9	3	19
LEONARD J. COWLEY	CG2959	Norfolk New Orleans	34	46	2	0	82
LIBERTY SEA	KPZH	New Orleans	24	42	35	36	137
LIBERTY SPIRIT	WCPU	New Orleans	38	28	17	0	83
LIBERTY STAR	WCBP	New Orleans	27	28	52	11	118
LIBERTY SUN	WCOB Inclus	Houston	0	15	42	31	88
LICORNE PACIFIQUE	J8CV5	Houston	0	0	0	97	97
LIHUE	WTST	Oakland	73	57	35	44	209
LINDA OLDENDORF	ELRR2	Baltimore	0	53	0	0	53
LNG AQUARIUS	WSKJ	Oakland	16	25	19	0	60
LNG ARIES	KGBD	New York City	21	0	0	0	21
NG CAPRICORN	KHLN	New York City	16	18	19	22	75



Continued from Page 85

SHIP NAME	CALL	PORT	MAY	JUN	JUL	AUG	TOTAL
LNG LEO	WDZB	New York City	36	35	37	6	114
LNG LIBRA	WDZG	New York City	0	2	0	8	10
LNG TAURUS	WDZW	New York City	53	50	37	7	147
LNG VIRGO	WDZX	New York City	31	22	31	1	85
LOK PRAGATI	ATZS	Seattle	0	7	14	22	43
LOOTSGRACHT	PFPT	Houston	52	60	40	48	200
LUISE OLDENDORFF	3FOW4	Seattle	10	42	0	26	78
LURLINE	WLVD	Oakland	19	29	34	45	127
LYKES CHALLANGER	FNHV	Houston	85	61	40	28	214
LYKES COMMANDER	3ELF9	Baltimore	53	26	69	0	148
LYKES CONDOR	DGGD	Houston	64	50	40 54	42 70	196
LYKES DISCOVERER LYKES EAGLE	WGXO DNEN	Houston Houston	67 67	34 51	42	0	225 160
LYKES EXPLORER	WGLA	Houston	30	52	42 25	29	136
LYKES HAWK	ELVB6	Houston	1	0	0	0	130
LYKES LIBERATOR	WGXN	Houston	44	42	45	35	166
LYKES NAVIGATOR	WGMJ	Houston	48	49	45	35	177
LYKES RAVEN	DIGF	Houston	0	0	6	0	6
M/V SP5. ERIC G. GIBSON	KAKF	Baltimore	30	46	16	16	108
MAASDAM	PFRO	Miami	2	3	0	1	6
MACKINAC BRIDGE	JKES	Seattle	58	76	82	78	294
MADISON MAERSK	OVJB2	Oakland	18	23	17	15	73
MAERSK ARIZONA	KAKG	Baltimore	0	0	0	6	6
MAERSK CALIFORNIA	WCX5083	Miami	4	25	19	0	48
MAERSK CHARLESTON	ELRO2	New York City	0	0	0	17	17
MAERSK GIANT	OU2465	Miami	245	238	243	245	971
MAERSK SANTO TOMAS	OXOL2	Long Beach	9	6	0	0	15
MAERSK SCOTLAND	MXAR9	Houston	88	32	44	25	189
MAERSK SEA	S6CW	Seattle	41	23	15	21	100
MAERSK SHETLAND	MSQK3	Miami	79	42	29	0	150
MAERSK SOMERSET	MQVF8	New Orleans	35	30	43	4	112
MAERSK STAFFORD	MRSS9	New Orleans	37	50	88	44	219
MAERSK SUFFOLK	MRSS8	Houston	0	0	0	9	9
MAERSK SURREY	MRSG8	Houston	8	4	0	0	12
MAERSK TENNESSEE MAERSK TEXAS	WCX3486 WCX3249	Miami Miami	18 29	21 18	44 11	33 23	116 81
MAERSK VALENCIA	ELXK7	Norfolk	29 53	27	11	23 22	119
MAGLEBY MAERSK	OUSH2	Newark	11	27	17	13	65
MAHARASHTRA	VTSQ	Seattle	2	0	0	0	2
MAHIMAHI	WHRN	Oakland	30	46	51	54	181
MAIRANGI BAY	GXEW	Long Beach	66	81	57	66	270
MAJESTIC MAERSK	OUJH2	Newark	0	0	32	4	36
MANHATTAN BRIDGE	3FWL4	Seattle	40	49	48	32	169
MANOA	KDBG	Oakland	51	20	18	17	106
MARCHEN MAERSK	OWDQ2	Long Beach	33	24	20	15	92
MAREN MAERSK	OWZU2	Long Beach	18	26	20	16	80
MARGRETHE MAERSK	OYSN2	Long Beach	24	20	55	20	119
MARIA LAURA	C6MZ8	Newark	0	1	0	0	1
MARIE MAERSK	OULL2	Newark	4	0	0	11	15
MARINE CHEMIST	KMCB	Houston	34	25	42	27	128
MARINE COLUMBIA	KLKZ	Oakland	28	24	16	23	91
MARIT MAERSK	OZFC2	Miami	19	23	21	35	98
MARK HANNAH	WYZ5243	Chicago	50	10	18	9	87
MATHILDE MAERSK	OUUU2	Long Beach	19	35	10	17	81
MATSONIA	KHRC	Oakland	41	30	40	43	154
MAUI	WSLH	Long Beach	38	51	14	27	130
MAURICE EWING	WLDZ	Newark	33	22	50	26	131
MAYAGUEZ	WZJE	Jacksonville	8	0	0	0	8
MAYVIEW MAERSK	OWEB2 OUZW2	Oakland Newark	15 10	13 9	31	23 9	82 44
MC-KINNEY MAERSK	UFLO	Seattle	30	25	16 50	42	44 147
MEKHANIK KALYUZHNIY	UIKI	Seattle	30		25	42	59
MEKHANIK MOLDOVANOV MELBOURNE STAR	GOVL	Newark	5 58	13 60	25 65	18 78	261
MELBOURNESTAR	WECB	Long Beach	38 82	80	0	30	192
MERCURY	3FFC7	Miami	82 4	2	0	50 4	192
MESABI MINER	WYQ4356	Cleveland	86	69	76	53	284
METEOR	DBBH	Houston	542	146	264	181	1133
METTE MAERSK	OXKT2	Long Beach	21	140	31	24	90
MICHIGAN	WRB4141	Chicago	6	7	4	7	24
MIDDLETOWN	WR3225	Cleveland	10	6	5	3	24
MING ASIA	BDEA	New York City	20	25	15	21	81
MING PEACE	ELVR9	Long Beach	1	42	23	25	91



Continued from Page 86

SHIPNAME	CALL	PORT	MAY	JUN	JUL	AUG	TOTAL
MOKIHANA	WNRD	Oakland	63	47	76	54	240
MOKU PAHU	WBWK	Oakland	64	58	33	20	175
MONARCH OF THE SEAS	LAMU4	Miami	0	0	0	1	1
MONCHEGORSK MORELOS	P3NL5 PGBB	Houston Houston	0 34	4 34	0 62	2 40	6 170
MORMACSKY	WMBQ	New York City	10	27	13	13	63
MORMACSTAR	KGDF	Houston	5	34	37	35	111
MORMACSUN	WMBK	Norfolk	0	1	40	7	48
MOSEL ORE	ELRE5	Norfolk	65	46	62	70	243
MSC BOSTON	9HGP4	New York City	1	0	0	0	1
MSC CALIFORNIA	LAKS5	Seattle	17	17	7	18	59
MSC FEDERICA	C4LV	New York City	17	29	33	20	99
MSC XINGANG MUNKEBO MAERSK	3EHR6 OUNI5	Norfolk New York City	21 0	2 13	12 34	8 0	43 47
MV CONTSHIP ROME	ELVZ6	Norfolk	36	22	72	12	142
MYRON C. TAYLOR	WA8463	Chicago	36	36	46	34	152
NAGOYA EXPRESS	P3LE4	Seattle	0	0	0	1	102
NAJA ARCTICA	OXVH2	Miami	113	109	95	105	422
NEDLLOYD HOLLAND	KRHX	Houston	45	52	42	28	167
NEDLLOYD RALEIGH BAY	PHKG	Houston	13	2	2	5	22
NELVANA	YJWZ7	Baltimore	19	17	0	0	36
NEPTUNE RHODONITE	ELJP4	Long Beach	5	7	0	0	12
NEW HORIZON	WKWB	Long Beach	2	2	28	46	78
NEW NIKKI	3FHG5	Seattle Houston	14 54	0 57	0	0	14
NEWARK BAY NIEUW AMSTERDAM	WPKS PGGQ	Long Beach	54 0	15	76 20	65 29	252 64
NOAA DAVID STARR JORDAN	WTDK	Seattle	48	51	20 40	29 99	238
NOAA SHIP ALBATROSS IV	WMVF	Norfolk	-10	52	40 60	84	203
NOAA SHIP DELAWARE II	KNBD	New York City	56	51	126	190	423
NOAA SHIP FERREL	WTEZ	Norfolk	0	0	0	3	3
NOAA SHIP KA'IMIMOANA	WTEU	Seattle	66	57	80	42	245
NOAA SHIP MCARTHUR	WTEJ	Seattle	32	42	19	193	286
NOAA SHIP MILLER FREEMAN	WTDM	Seattle	179	175	182	139	675
NOAA SHIP OREGON II	WTDO	New Orleans	0	88	124	166	378
NOAA SHIP RAINIER	WTEF	Seattle New Orleans	90 34	36 68	75 106	49 80	250 288
NOAA SHIP RONALD H BROWN NOAA SHIP T. CROMWELL	WTEC WTDF	Seattle	34 42	68 64	43	80 55	288 204
NOAA SHIP WHITING	WTEW	Baltimore	42	11	33	18	204 69
NOAAS GORDON GUNTER	WTEO	New Orleans	154	75	153	114	496
NOBEL STAR	KRPP	Houston	30	21	8	37	96
NOL STENO	ZCBD4	New York City	16	7	9	10	42
NOLIZWE	MQLN7	New York City	68	64	62	53	247
NOMZI	MTQU3	Baltimore	72	48	49	62	231
NOORDAM	PGHT	Miami	0	0	0	1	1
NORASIA SHANGHAI	DNHS	New York City	38	52	71	47	208
NORD JAHRE TRANSPORTER NORDMAX	LACF4 P2VS5	Baltimore Seattle	1 64	0 102	0 100	0 42	1 308
NORDMAX NORDMORITZ	P3YS5 P3YR5	Seattle	50	102	24	42	130
NORTHERN LIGHTS	WFJK	New Orleans	29	23	36	23	111
NORWAY	C6CM7	Miami	1	0	0	44	45
NTABENI	3EGR6	Houston	60	34	56	19	169
NUERNBERG EXPRESS	9VBK	Houston	717	710	714	722	2863
NYK SPRINGTIDE	S6CZ	Seattle	5	4	2	7	18
NYK STARLIGHT	3FUX6	Long Beach	50	38	48	23	159
OCEAN CAMELLIA	3FTR6	Seattle	84	48	84	47	263
OCEAN CITY	WCYR 2EVI7	Houston New Orleans	11	0	0	10	21
OCEAN CLIPPER OCEAN PALM	3EXI7 3FDO7	New Orleans Seattle	30 80	48 55	11 70	54 64	143 269
OCEANBREEZE	ELLY4	Miami	80 10	2	0	04	12
OGLEBAY NORTON	WAQ3521	Cleveland	3	0	1	4	8
OLEANDER	PJJU	Newark	43	44	13	36	136
OLYMPIAN HIGHWAY	3FSH4	Seattle	12	4	12	14	42
OOCL CALIFORNIA	VRWC8	Seattle	0	31	53	46	130
OOCL FAIR	VRWB8	Long Beach	14	22	0	0	36
OOCL FIDELITY	VRWG5	Long Beach	26	30	26	22	104
OOCL FORTUNE	VRWF2	Norfolk	5	0	0	2	7
OOCL FREEDOM OOCL FRIENDSHIP	VRCV VPWD3	Norfolk Long Beach	33 31	0 26	0	0 0	33 77
OOCL FRIENDSHIP OOCL HONG KONG	VRWD3 VRVA5	Long Beach Oakland	31 24	26 22	20 36	0 35	117
OOCL HONG KONG OOCL INNOVATION	WPWH	Houston	24 33	22 37	30 37	35 55	117
OOCL INSPIRATION	KRPB	Houston	58	55	52	38	203
ORIANA	GVSN	Miami	23	28	44	39	134

VOS Cooperative Ship Reports

Continued from Page 87

SHIP NAME	CALL	PORT	MAY	JUN	JUL	AUG	TOTAL
ORIENTE HOPE	3ETH4	Seattle	0	0	0	7	7
ORIENTE PRIME	3FOU4	Seattle	0	33	7	31	71
ORIENTE VICTORIA	3FVG8	Seattle	23	27	48	16	114
OVERSEAS HARRIETT	WRFJ	Houston	9	26	14	33	82
OVERSEAS JOYCE	WUQL	Jacksonville	24	32	38	42	136
OVERSEAS MARILYN	WFQB	Houston	0	9	16	3 14	28
OVERSEAS NEW ORLEANS OVERSEAS WASHINGTON	WFKW WFGV	Houston Houston	11 17	6 3	15 0	14	46 20
P & O NEDLLOYD BUENOS AI	PGEC	Houston	8	9	0	0	17
P & O NEDLLOYD VERA CRUZ	PGFE	Houston	12	4	0	0	16
P&O NEDLLOYD HOUSTON	PGEB	Houston	16	30	67	64	177
P&O NEDLLOYD LOS ANGELES	PGDW	Long Beach	65	79	66	46	256
P&O NEDLLOYD MARSEILLE	MYSU5	Seattle	58	58	48	18	182
P&O NEDLLOYD SYDNEY	PDHY	Seattle	29	38	49	38	154
P&O NEDLLOYD TEXAS	ZCBF6	Houston	54	37	16	24	131
PACDREAM	ELQO6	Seattle	4	18	17	2	41
PACIFIC PRINCESS	GBCF	New York City	9 0	0 0	0 54	0 0	9 54
PACIFIC SENATOR PACKING	ELTY6 ELBX3	Long Beach Seattle	16	15	54 6	18	55
PACOCEAN	ELJE3	Seattle	54	13	41	23	132
PACPRINCE	ELED7	Seattle	9	7	16	11	43
PACPRINCESS	ELED8	Houston	33	20	47	0	100
PAULBUCK	KDGR	Houston	15	0	12	21	48
PAUL R. TREGURTHA	WYR4481	Cleveland	31	55	37	21	144
PEARL ACE	VRUN4	Seattle	49	49	70	52	220
PEGASUS HIGHWAY	3FMA4	New York City	12	0	3	5	20
PEGGY DOW	PJOY	Long Beach	15	82	89	75	261
PELAGIA	PGRQ	Houston	11	6	21	31	69
PFC EUGENE A. OBREGON	WHAQ	Norfolk	24	17	16	4	61
PHILIP R. CLARKE	WE3592 CG2678	Chicago Norfolk	2 0	0 157	0 170	13 202	15 529
PIERRE FORTIN PISCES EXPLORER	MWQD5	Long Beach	35	65	52	202	154
POLAR TRADER	WCZ3758	Long Beach	0	19	15	8	42
POLYNESIA	DNMR	Oakland	0	0	85	71	156
POLYNESIA	D5NZ	Long Beach	28	0	0	0	28
POTOMAC TRADER	WXBZ	Houston	53	94	80	67	294
PRESIDENT ADAMS	WRYW	Oakland	56	51	37	54	198
PRESIDENT GRANT	WCY2098	Long Beach	35	35	46	50	166
PRESIDENT JACKSON	WRYC	Oakland	50	29	44	51	174
PRESIDENT KENNEDY	WRYE	Oakland	56	68	54	59	237
PRESIDENT POLK PRESIDENT TRUMAN	WRYD WNDP	Oakland Oakland	68 68	67 57	65 47	48 55	248 227
PRESIDENT VILSON	WCY3438	Long Beach	2	23	47	33	58
PRESQUE ISLE	WZE4928	Chicago	47	42	41	47	177
PRIDE OF BALTIMORE II	WUW2120	Baltimore	15	14	5	0	34
PRINCE OF OCEAN	3ECO9	Seattle	0	0	0	1	1
PRINCES HIGHWAY	3ERU8	Jacksonville	40	76	71	51	238
PROJECT ARABIA	PJKP	Miami	73	9	27	49	158
PROJECT ORIENT	PJAG	Baltimore	27	4	0	0	31
PUDONG SENATOR	DQVI	Seattle	50	54	47	88	239
PUSAN SENATOR	DQVG	Seattle New York City	48	34	37 37	37	156 199
QUEEN ELIZABETH 2 QUEEN OF SCANDINAVIA	GBTT OUSE6	Miami	36 26	65 18	37 16	61 18	199 78
QUEEN OF SCANDINAVIA QUEENSLAND STAR	MZBM7	Houston	20 64	66	68	70	268
R.J. PFEIFFER	WRJP	Long Beach	44	24	11	15	94
RAINBOW BRIDGE	3EYX9	Seattle	68	62	69	56	255
RAYMOND E. GALVIN	C6FD6	Oakland	7	3	1	0	11
REBECCA LYNN	WCW7977	Chicago	3	6	7	7	23
REGAL EMPRESS	C6LW2	New York City	24	0	8	2	34
REPULSEBAY	MQYA3	Houston	2	0	3	5	10
RESOLUTE	KFDZ	Norfolk	0	34	17	0	51
RHAPSODY OF THE SEAS	LAZK4	Miami	6	0	0	0	6
RICHARD H MATZKE RICHARD REISS	C6FE5 WBF2376	Oakland Cleveland	40 16	11 11	15 23	47 16	113 66
RIO APURE	ELUG7	Miami	33	36	23 42	16 44	155
RO RO SENTOSA	9VRL	Jacksonville	0	0	42	44	155
ROGER BLOUGH	WZP8164	Chicago	25	69	68	68	230
ROGER REVELLE	KAOU	New Orleans	49	90	59	73	271
ROSSEL CURRENT	J8FI6	Houston	0	0	0	2	2
ROTTERDAM EXPRESS	S6IG	Long Beach	254	118	644	265	1281
ROYAL PRINCESS	GBRP	Long Beach	22	4	4	4	34
RUBIN BONANZA	3FNV5	Seattle	26	11	47	16	100
					0		D 00



Continued from Page 88

RUBIN REARL VIZM Scattle 48 33 22 17 12.5 SABEN FPILADELTHIA VINFI New Orkeans 0 11 0 0 11 SABEN FPILADELTHIA WINFI New Orkeans 0 11 0 0 11 SALTS HSPB Manimi 0 16 12 2 0 23 SALTS HSPB Manimi 0 16 12 0 42 SALTS CG2960 Norfolk 170 137 192 150 44 SAMMERCOS ELXDT Seatale 0 10 0 12 2 0 0 12 2 0 0 13 3 3 15 3 10 13 3 3 14 13 15 15 10 15 10 15 10 15 10 15 10 15 10 15 10 15 15	SHIP NAME	CALL	PORT	MAY	JUN	JUL	AUG	TOTAL
SABDE PHILADELPHIA WNFI New Orkans 0 11 0 0 11 SALCA (PIST) HUTP Mismi 0 1 28 0 20 SALLAM BERSK OCINES Seath 0 1 12 0 20 SALLER, RSLEY GOS/90 Nardok 10 10 10 10 12 10 58 SANDELARER, RSLEY GOS/90 Nardok 10 0 0 12 23 SANDELACRER HIADM Jacksonville 0 0 0 12 23 SANDELACRER HEVP10 Seath 12 3 0 0 0 12 23 SANDELARER HEVD1 Nerols 0 44 45 15 15 24 16 15 15 16 15 16 15 15 15 15 15 15 15 15 15 15 15 15 15	RUBIN KOBE	DYZM	Seattle	48	33	27	17	125
SAGA CREST HFR Mami 0 76 10 24 10 SALLY MAERK SCL Newaik 6 3 7 16 34 SALMENERN KDCA Newaik 6 3 7 16 34 SANDRAFOS KDDA Newaik 6 3 7 16 34 SANDRAFOS KDDA Newaik 0 10 10 10 10 10 10 10 12 SANDRAFOS WYL/MONE Saulat 12 0 0 0 12 2 2 2 2 2 3 35 30 70 10 3 36 3 30 12 12 12 0 0 12 2 0 7 2 2 2 2 2 12 3 30 12 30 3 34 3 10 15 10 15 10 15 10 12 12 12 12 12 12 12 12 10 10								
SALTA MARENSK OZHSZ Samuel 0 1 28 0 29 SALMMER SCLOM Newark 0 23 17 10 43 SAMI DE RISLEY CC2000 Morita Nile 10 12 10								
SALOME SecL Newark 6 5 7 16 34 SAMHEUSTON KOCA Houston 0 137 122 150 640 SAM MERCOS ELKDP18 Jacksonville 30 137 137 138 83 SAN MARCOS ELKDP18 Sautic 0 12 0 0 2 SANTA MARRARA ELOT3 Sautic 0 10 0 0 12 SANTA MARRARA ELOT3 Seattle 26 44 39 53 172 SALDI MARKARA H2Q2 Houston 35 54 0 0 7 250 SALDI MARKARA H2Q2 Houston 35 54 40 51 171 SALDI MARKAR H2Q2 Houston 35 55 400 57 810 SEA NATTARARARINER BERP Mamia 0 9 0 30 21 59 140 SEA ANDICINARCER PLOR Lackonville 10 70 0 0 30								
SAM HOLSTON KDGA Boaton 0 25 7 0 4.2 SAMUER, RISLEY CC29690 Norfalk 170 102 100 12 0 101 20 15 85 SANDRA, TOSS WTL4908 Seattle 0 12 0 0 12 30 15 85 SANTA MORNCA ELOT3 Seattle 0 0 0 3 35 31 162 31 162 31 163 31 35 31 162 31 15 51 52 52 52 52 52 52 52 52 52 52 52 52 52 52 52 52								
SAMUELRSLEY CC2990 Nordak 170 137 192 150 649 SANMARCOS ELND4 Jacksonville 0 12 30 12 SANNARACOS WTL4908 Scattle 0 12 2 2 SANNE ALREL BXQ01 Scattle 1 2 0 0 32 SANNE ALREL BLOT3 Scattle 1 2 0 0 3 2 SAUDI MARKARH HZOZ Houston 76 55 0 67 230 SCI INRATA ELOCS Houston 0 44 48 15 107 SCI INRATA ELOCS Houston 0 40 9 2 13 40 SEA MAINER BERP Houston 0 2 29 3 640 SEA MAINER ELOR Maini conson 0 0 0 0 0 0 2 29 33 64 <td< td=""><td></td><td></td><td></td><td></td><td></td><td></td><td></td><td></td></td<>								
SANDRAFORS WYL4908 Seattle 0 12 0 0 12 SANROLANRELE 31233 Seattle 1 2 0 3 SANTA MONCA ELOT3 Seattle 1 2 0 3 SANDI MONCA ELOC3 Nordo 0 0 0 0 0 0 29 SCHORDENTH IELOC6 Nova York (C) 15 30 16 51 SCHORDZON ELOC3 Houston 0 44 48 15 107 SCLINFANTA GBSA Houston 2 8 21 59 140 SLA MARNER BHP Mainti 0 49 2 2 3 24 SLA MARNER BLB Houston 10 0 0 0 3 3 24 7 10 0 0 21 3 24 7 13 24 27 13 24 25 16								
SANE LAUREL SEX03 Searlie 0 0 0 2 2 SANTA MARRAR ELXI3 Searlie 1 2 0 0 3 SANTA MARRARA ILZO3 Searlie 26 44 39 93 SAUDI DRIVYAH ILZO2 Houston 75 56 60 0 2 SAUDI MARKARH ILZO2 Houston 25 0 15 15 15 SEA MINTARK EBECZ ELOCA Heoston 2 8 27 80 15 10 <td>SAN MARCOS</td> <td>ELND4</td> <td>Jacksonville</td> <td>30</td> <td>10</td> <td>30</td> <td>15</td> <td>85</td>	SAN MARCOS	ELND4	Jacksonville	30	10	30	15	85
SANTA MANCA ELOT3 Seartle 1 2 0 0 9 SANTA MANCA ELNIS Seartle 26 44 39 162 SAUDI MAKKAH HZZB Nortolk 0 0 9 9 SCBREZZ ELOC6 New Yark Ciry 12 15 23 1 51 SCBREZZ ELOC6 New Yark Ciry 12 15 107 23 10 51 50 100 50 100 50 100 50 100 50 100 55 100 55 100 55 100 55 100 55 100 55 100 55 100 55 100 55 100 10 10 10 10 10 10 10 100 10	SANDRA FOSS			-				
SANTA MONICA FLN3 Sentle 26 4.4 39 59 92 SAUDI DIRYLYAH HZZZ Boatson 76 56 60 67 259 SAUDI MAKKAR HZZZ Boatson 0 4.4 15 15 SC HORZZON ELCCS Houston 0 4.4 48 15 107 SEA MARNER BRIP Houston 0 50 75 2.9 33 64 SEA MARNER BRIP Materian 0 60 52 1.9 32 36 40 SEA KACR BRIP Materian 0 70 2 37 18 SEA VALOR ELCIB kasownihe 19 7 0 0 0 32 25 1.9 32 25 1.9 32 24 40 149 35 34 40 149 35 34 40 149 35 35 35 35 35 35 34 141 33 148 117 35 34 3								
SAUDIDRIYAH HZZB Nordak 0 0 0 9 9 SCBELZZ Houston 76 66 00 67 259 SCBREZZ ELOCS New Yark City 12 15 23 11 51 SCBNTLATNT DEBB Houston 33 50 12 3 40 SCLNTATTT DEBB Houston 32 18 25 3 40 SEA NTLATTT DEBB Houston 3 0 0 3 320 SEA NACES KRCP New Orleans 0 9 9 33 64 SEA NALOR WENSP12 Seatifie 3 0 0 0 35 SEA-LAND DICARGER VTA2 Long Beach 21 0 0 0 21 55 SEA-LAND DICUCARGE VTA2 KBLAND CIANGER 31 46 18 19 35 SEA-LAND DICUCARGE VTA2 KBLAND CIANGER 31 0 0 0 63 23 155 <								
SAUDI MAKKAH HZQZ Houston 76 56 60 67 29 SCE NEREZE ELOC5 Houston 0 44 48 15 15 SCH NERZON ELOC5 Houston 30 44 48 15 107 SEA NERNER BERP Houston 2 8 25 3 40 SEA NERNER BERP Mustin 0 40 5 22 81 SEA NERNERS KRCP New Ordina 0 40 0 3 20 SEA NERNERS KRCP New Ordina 0 0 0 0 3 20 SEA AND CHARGER V7/2 Long Beach 0 0 0 0 21 SEA LAND CHARGER V7/2 Long Beach 0 0 0 0 3 18 11 SEA LAND ANCHARGER V7/2 Long Beach 1 0 0 0 12 12 SEA LAND ANCHARGER V7/2 Maton 3 18 17 5 13 <td></td> <td></td> <td></td> <td></td> <td></td> <td></td> <td></td> <td></td>								
SC BREZE EL\CGS New York City 12 12 13 23 1 51 SC HORIZON ELOCS Houston 35 50 76 79 240 SCL INTRATA GBSA Houston 2 8 25 51 400 SEA MINITATIVE DEB Houston 0 49 52 73 10 SEA RENCESS KRP New Orleans 0								
SCHORZON ELOCS Houston 0 4 48 15 107 SELINITATIVE DEBB Houston 2 88 25 9240 SEA MARINER JRFPD Miami 0 59 21 59 139 SEA PACER ELQ18 Jacksom/in 19 7 0 3 29 SEA TACER ELQ18 Jacksom/in 0 9 7 10 0 0 3 SEA ALAD CHARGER VTAV2 Long Beach 40 2 2 47 40 149 SEA LAND CHARGER VTAV2 Long Beach 40 2 2 47 40 149 SEA LAND CHARGER VTAV2 Long Beach 40 0 0 0 15 15 16 17 SEA LAND CHARGER VTAV2 Houston 7 39 30 18 41 19 5 14 0 13 46 11 19 5 5 11 0 10 16 11 15 5								
SCL INFANTA GBSA Honston 25 55 76 79 240 SEA MITATIVE DEBB Houston 2 8 25 5 9 10 3 329 SEA MRINER JSFP New Orleans 0 49 5 77 81 SEA RACER ELQ18 Jacksonville 19 7 0 3 29 SEA ARADE ELQ14 Norfolk 0 2 29 33 64 SEA AND CHARGER V/N2 Long Beach 40 22 40 149 SEA AND CHARGER V/N2 Long Beach 30 0 0 0 55 SEALAND CHARGER V/N2 Nariak 20 0 0 55 55 SEALAND CHALLENCER V/N2 Nariak 30 39 30 18 10 95 10 63 30 0 0 63 31 75 55 55 55 55 55 54 57 55 54 57 55 54								
SHA MRINER JRFP Minmi 0 59 21 59 139 SEA RAPINCESS KROP New Orlenas 0 49 55 27 81 SEA RACER ELQI8 Jacksonville 19 2 29 33 64 SEA VALOR WBN9212 Seatle 3 0 0 0 35 SEA-LAND CHARGER WTAY2 Long Beach 21 0 0 0 21 SEA-LAND CHARGER WZD DGVZ Norfolk 0 0 25 255 SEA-LAND CHARGER WZC Houston 30 39 30 18 117 SEALAND CHALENGRAC WZLC Houston 24 31 35 141 95 SEALAND CONSUMER WCIF Houston 24 47 33 31 157 SEALAND CONSUMER WCIF Houston 24 47 33 31 31 177 SEALAND CONSUMER WCIF Houston 24 47 33 18 700 31 </td <td></td> <td></td> <td></td> <td>35</td> <td>50</td> <td></td> <td></td> <td></td>				35	50			
SEA PACCES KRCP New Orleans 0 49 5 27 81 SEA RACER ELQN LogN Norfolk 0 29 33 64 SEA TADD WINP212 Seatule 3 0 0 0 35 SEA-LAND CHARGER VTAY2 Long Beach 40 22 47 40 149 SEA-LAND CHARGER VTAY2 Long Beach 21 0 0 0 21 SEA-LAND CHARGER VTAZ Long Beach 21 0 0 0 21 SEALAND CHALLENGER VTAZ Houston 7 31 46 11 95 SEALAND CHALLENGER WZIC Houston 7 31 46 11 95 32 10 63 32 10 63 32 10 63 32 10 63 32 10 63 32 10 53 53 14 17 30 44 43 33 18 71 53 54 157 153 54	SEA INITIATIVE	DEBB	Houston	2	8	25	5	40
SEA RACERELQBJacksonville1970329SEA VALORWBN9212Seartle30003SEA VALORWBN9212Long Beach40224740149SEA LAND CHARGERWZJDJacksonville5700021SEA LAND EAGLEWZJDJacksonville5642675555SEALAND AGLEKGTXSeartle56426762217SEALAND AGLALENGERKKLZHouston731461195SEALAND CHAMPIONVTAM9Oakland63006355SEALAND CONSUMERWZICHouston25103157SEALAND CONSUMERWZIFJacksonville44473533159SEALAND CONSUMERWZIFJacksonville192960422929SEALAND ENDURANCEKGIBOakland35363241702521355SEALAND ENDURANCEKGIBOakland7984716229629629729429 <td></td> <td></td> <td></td> <td></td> <td></td> <td></td> <td></td> <td></td>								
SEA TADE ELGIH Norfolk 0 2 29 33 64 SEA VALOR WBN9212 Senute 3 0 0 0 3 SEA-LAND DIKCVERY V7A2 Long Beach 10 0 0 0 217 SEA-LAND EXCUERY V7A28 Long Beach 10 0 0 55 SEA-LAND EXCUEVARY V7A28 Long Beach 21 0 0 0 217 SEALAND CHUCUAY CKVZ Norfolk 0 0 0 65 55 SEALAND CHUCUAY CKVZ Houston 7 31 46 11 95 SEALAND CHUENER WZIC Houston 7 31 46 11 95 SEALAND CONSUMER WZIF Houston 24 33 18 32 107 SEALAND CONSUMER WZIF Jacksonville 44 47 35 33 159 SEALAND CONSUMER WZIF Jacksonville 16 23 13 16 13 SEALAND EXPLENDE								
SEA VALOR WEN9212 Sendle 3 0 0 0 149 SEA-LAND CHAGER Y7A2 Long Beach 0 0 0 57 SEA-LAND EAGLE Y7A2 Long Beach 21 0 0 0 52 SEA-LAND EAGLE Y7A2 Senden 56 42 57 62 217 SEALAND ANCHORAGE KGTX Senden 56 42 57 62 217 SEALAND ANCHORAGE KRZ Houston 7 31 66 11 95 SEALAND CHAMPION Y7AM9 Oakland 63 0 0 63 33 159 SEALAND CONSUMER WCHF Houston 24 44 43 31 18 70 SEALAND CONSUMER WCHF Houston 24 44 43 31 18 70 SEALAND CONSUMER WCHF Houston 16 23 13 18 70 SEALAND EXPLENCER KGIB Oakland 79 84 71 62 29 </td <td></td> <td>-</td> <td></td> <td></td> <td></td> <td></td> <td></td> <td></td>		-						
SIALAND CHARGER V7AY2 Long Beach 40 22 47 40 149 SIALAND EACLE V7AZ8 Long Beach 21 0 0 0 217 SIALAND EXCLE V7AZ8 Long Beach 21 0 0 0 255 SIALAND EXCLOURLY Moston 30 49 30 18 117 SIALAND CHALLENCIER WZIC Houston 7 31 46 11 95 SIALAND CHALLENCIER WZIC Houston 7 31 46 11 95 SIALAND CHALLENCIER WZIF Houston 21 30 63 32 21 15 SIALAND CONSUMER WCHF Houston 24 35 33 160 33 18 37 107 SIALAND DEVELOPER KHRH Long Beach 16 22 13 16 25 13 18 70 35 34.10 16 22 16 15 34.10 16 22 16 15 24.10 16 25								
SEALAND DISCOVERY WZD Jacksonville 57 0 0 0 57 SEALAND EACLE V7A28 Long Peach 21 0 0 0 21 SEALAND ANCHERACE KGTX Seatle 56 42 57 62 217 SEALAND ANCHORACE KRIZ Houston 7 31 46 11 95 SEALAND ANCHORACE WZIC Houston 7 31 46 11 95 SEALAND COMET V7AP3 Oakland 25 1 0 31 57 SEALAND CONSUMER WCIF Houstonil 24 33 18 32 107 SEALAND DEVELOPER KGB Oakland 35 35 32 21 35 SEALAND ENDURANCE KGB Oakland 7 34 47 35 33 161 SEALAND ENDURANCE KGB Oakland 79 84 71 62 296 SEALAND ENDURANCE KGD Cong Beach 16 23 13 161 <								
SEA-LAND EAGLE V7A28 Long Beach 21 0 0 0 21 SEA-LAND KUGUAY DGW2 Norfolk 0 00 55 55 SEALAND ANCHORAGE KGTX Seattle 56 42 57 62 217 SEALAND CHALLENGER WZIC Houston 30 30 18 11 95 SEALAND CHALLENGER WZIC Houston 7 31 46 11 95 SEALAND COMET V7AM9 Oakland 63 0 0 0 63 SEALAND CONSIMER WZIF Hacksonville 44 47 35 33 189 SEALAND CONSIMER WZIF Lacksonville 14 47 16 23 13 18 70 SEALAND DEVELOPER KHBH Long Beach 16 23 18 16 23 16 15 SEALAND ENDRANCE KGB Oakland 77 84 71 62 96 77 161 SEALAND ENDRANCE KGBZ Long Beach								
SEALAND LAND LUGUAY DGYZ Nariak 0 0 0 55 55 SEALAND ANCHORAGE KGTX Seaule 56 42 57 62 17 SEALAND ANTLANTIC KRLZ Houston 7 31 46 11 95 SEALAND CHAMPION V7AP3 Oakland 63 0 0 163 17 SEALAND CHAMPION V7AP3 Oakland 25 1 0 31 18 32 107 SEALAND CHAMPION V7AP3 Oakland 25 36 32 32 107 SEALAND DEVELOPER KHRH Long Beach 19 29 66 47 155 SEALAND ENDURANCE KGB Oakland 79 84 71 62 296 SEALAND ENDURANCE KGD Long Beach 16 23 13 18 70 SEALAND ENTERPRISE KGD Long Beach 26 55 45 57 161 SEALAND ENTERPRISE KGD Long Beach 21 0 20								
SEALAND ANCHORAGE KGTX Seatle 56 42 57 62 217 SEALAND CHALLENGER WZIC Houston 30 30 30 18 117 SEALAND CHALLENGER WZIC Houston 7 31 46 11 95 SEALAND CMARDER V7AP3 Oakland 63 0 0 63 57 SEALAND CMER WCHF Houston 24 33 18 32 157 SEALAND CHSKIDER WGIF Jacksonville 44 47 35 33 159 SEALAND DEVELOPER KIBH Long Beach 19 29 60 47 155 SEALAND ENPURANCE KGIB Oakland 79 84 71 62 296 SEALAND ENPEDITION WPGJ Lacksonville 17 30 41 73 161 SEALAND ENPRESS KGID Long Beach 21 30 26 57 123 SEALAND ENDURAS OUOP2 Miami 1 0 9 1 11								
SEALAND CHALLENGER WZIC Houston 7 31 46 11 95 SEALAND COMET V7AM9 Oakland 63 0 03 157 SEALAND CONSUMER WCIF Houston 24 33 18 32 107 SEALAND CONSUMER WZIF Jacksonville 44 47 35 33 159 SEALAND DEVELOPER KUB Oakland 35 36 32 32 125 SEALAND EVELOPER KIRH Long Beach 16 23 13 18 70 SEALAND ENPERPRISE KRGB Oakland 79 84 71 62 296 SEALAND EXPEDITION WGIF Long Beach 56 55 45 57 213 SEALAND EXPLORER WGIF Long Beach 21 30 26 0 77 SEALAND EXPLORER WGIF Long Beach 28 13 1 4 46 SEALAND INDEPENDENCE WGIF Long Beach 28 13 1 4 46 5								
SEALAND CHAMPION V7AP3 Oakland 63 0 0 63 SEALAND CONSUMER WCHF Houston 24 33 18 32 107 SEALAND CONSUMER WCJF Houston 24 33 18 32 159 SEALAND DEFENDER KGJB Oakland 35 35 32 32 135 SEALAND DEVELOPER KHRH Long Beach 19 29 60 47 155 SEALAND ENDURANCE KGB Oakland 79 84 71 62 296 SEALAND EXPLORER KGB Oakland 79 84 71 62 296 SEALAND EXPLORER WGJF Long Beach 51 55 45 57 131 SEALAND EXPLORER WGJF Long Beach 28 13 1 4 66 257 194 SEALAND EXPRESS KGJD Long Beach 28 13 1 4 66 257 25 231 25 231 25 231 25 231	SEALAND ATLANTIC	KRLZ	Houston	30	39	30	18	117
SEALAND COMET V7AP3 Oxland 25 1 0 31 57 SEALAND CONSUMER WCHF Houston 24 33 18 32 107 SEALAND DERNOSUMER WZJF Jacksonville 44 47 35 33 159 SEALAND DEVELOPER KIBR Oakland 35 32 22 135 SEALAND ENDURANCE KOB Oakland 79 84 71 62 296 SEALAND ENDURANCE KGB Oakland 79 84 71 62 296 SEALAND ENPLORER WGJF Long Beach 56 55 45 57 213 SEALAND ENPLORER KGID Long Beach 21 30 26 0 77 SEALAND ENPLORER WGIF Oakland 1 1 46 55 55 57 194 SEALAND ENPLORER WGIF Oakland 23 0 0 20 43 104 16 55 51 14 16 52 312 22 2								
SEALAND CONSUMER WCJF Houston 24 33 18 32 107 SEALAND CUSADER WZJF Jacksonville 44 47 35 36 32 32 155 SEALAND DEVELOPER KHRH Long Beach 16 23 13 18 70 SEALAND ENDURANCE KGIX Long Beach 16 23 13 18 70 SEALAND ENTERPRISE KGB Oakland 79 84 71 62 296 SEALAND EXPEDITION WPGI Lacksonville 17 30 41 73 161 SEALAND EXPEDER WGIF Long Beach 21 30 26 0 77 SEALAND EXPENES KGID Long Beach 21 30 26 52 52 SEALAND EXPENES WGIF Oakland 23 0 0 20 43 SEALAND ENPERS WGIF Oakland 31 104 125 52 312 SEALAND INNOVATOR WGKF Oakland 31 104 1								
SEALAND DEVENDER WZIF Jacksonville 44 47 35 33 159 SEALAND DEFENDER KGB Oakland 35 36 32 32 135 SEALAND DEVELOPER KHRH Long Beach 16 23 13 18 70 SEALAND ENTERPRISE KRGB Oakland 79 84 71 62 296 SEALAND ENTERPRISE KGD Long Beach 56 55 45 57 213 SEALAND ENPRORER WGJF Long Beach 21 30 26 07 73 SEALAND ENPRORER WGJF Long Beach 21 30 26 277 SEALAND ENPRORER WGGF Long Beach 21 31 1 4 46 SEALAND HONDURAS VQQP2 Miami 1 0 0 20 43 SEALAND INNOVATOR WGKF Oakland 23 1 4 46 SEALAND INNOVATOR WGKF Oakland 31 14 45 13 10 10 <t< td=""><td></td><td></td><td></td><td></td><td></td><td></td><td></td><td></td></t<>								
SEALAND DEFENDER KGB Oakland 35 36 32 32 135 SEALAND DEVELOPER KGR Long Beach 16 23 13 18 70 SEALAND ENDURANCE KGB Oakland 79 84 71 62 296 SEALAND EXPEDITION WPGI Long Beach 56 55 445 57 213 SEALAND EXPEDITION WGF Long Beach 56 55 445 57 213 SEALAND EXPRESS KGD Long Beach 54 24 59 57 194 SEALAND EXPRESS KGD Long Beach 28 23 0 0 20 73 SEALAND INDEPENDENCE WGC Long Beach 28 13 1 4 46 SEALAND INDEPENDENCE WGKP Oakland 23 0 0 20 43 SEALAND INDEPENDENCE WGKP Oakland 31 0 36 33 102 SEALAND INDEPENDENCE WGKP Oakland 31 26 32								
SEALAND DEVELOPERKHRHLong Beach19296047155SEALAND ENDURANCEKGJXLong Beach1623131870SEALAND ENTERPRISEKRGBOakland79847162296SEALAND ENPENDREWGJFLong Beach56554557213SEALAND EXPEDSSKGJDLong Beach213026077SEALAND EXPEDSSKGJDLong Beach245957194SEALAND DEXPENDENCEWGGFOakland23002043SEALAND INDEPENDENCEWGGFOakland23002043SEALAND INTEGRITYWPUDHouston31144646SEALAND INTEGRITYWPUDHouston3114151393SEALAND INTEGRITYWPUTNorfolk3303633102SEALAND INTERPID9VWZNorfolk3303633102SEALAND INTERPID9VWZNorfolk3303633102SEALAND INTERPITYWPOKCaladad11334316103SEALAND MARINERVTAM5Houston1914224095SEALAND MARINERVTAP7Long Beach545768662311100SEALAND MARINERVTAP7Long Beach5457686623 <t< td=""><td></td><td></td><td></td><td></td><td></td><td></td><td></td><td></td></t<>								
SEALAND ENDURANCEKGJXLong Beach1623131870SEALAND ENTERPRISEKRGBOakland79847162296SEALAND EXPEDITIONWPGJJacksonville17304173161SEALAND EXPLORERWGJFLong Beach56554557213SEALAND EXPRESSKGJDLong Beach213026077SEALAND PREEDOMV7AM3Houston54245957194SEALAND HAWAIIKIRFSettle62686265257SEALAND NDEPENDENCEWGCLong Beach28131446SEALAND INDEPENDENCEWGCColng Beach2300043SEALAND INTEGRITYWPVDHouston3110412552312SEALAND INTEREPID9VWZNorfolk3303633102SEALAND INTERPITWPVDHouston1914151393SEALAND MARINERV7AM5Houston1914224095SEALAND MARINERV7AM5Houston1914224095SEALAND MARINERV7AM5Houston1914224095SEALAND MARINERV7AM5Houston1914224095SEALAND MARINERV7APFLong Beach54576866245 </td <td></td> <td></td> <td></td> <td></td> <td></td> <td></td> <td></td> <td></td>								
SEALAND ENTERPRISEKRGBOakland79847162296SEALAND EXPEDITIONWPGJJacksonville17304173161SEALAND EXPLORERWGJFLong Beach56554557133SEALAND FREEDOMV7AM3Houston54245957194SEALAND FREEDOMV7AM3Houston54246957277SEALAND FREEDOMWGKFSeattle62686265257SEALAND INDOWARSOUQP2Miami109111SEALAND INDOWAROWGKFOakland23002043SEALAND INTEGRITYWPVDHouston31104151302SEALAND INTEGRITYWPVDHouston3114151393SEALAND INTEGRITYVTAM5Houston1914224095SEALAND MARINERV7AM5Houston1914224095SEALAND MARINERV7AM5Houston1914224095SEALAND MERCURYV7AP6Oakland31263211100SEALAND MERCURYV7AP6Oakland31263211100SEALAND PACIFICWSRLLong Beach54576866245SEALAND PACIFICWRGKLong Beach53414041185S								
SEALAND EXPLORERWGJFLong Beach56554557213SEALAND EXPRESSKGJDLong Beach213026077SEALAND FREEDOMV7AM3Houston54245957194SEALAND HAWAIIKIRFSeattle62686265257SEALAND INDEPENDENCEWGCLong Beach28131446SEALAND INDEPENDENCEWGCLong Beach28131446SEALAND INTEGRITYWPVDHouston3110412552312SEALAND INTEGRITYWPVDHouston3114453303633102SEALAND LIBERATORKHRPOakland3755375134SEALAND MARINERV7AM5Houston11334316103SEALAND MERCURYV7AP6Oakland11334316103SEALAND MERCURYV7AP7Long Beach54576866245SEALAND MERCURYWGRLong Beach40617474249SEALAND PATRIOTKHRFOakland34163126107SEALAND PARONCEKRPDHouston62623247203SEALAND PARONCEKHRFOakland341631261110SEALAND PARONCEKHRFOakland3416<				79	84	71	62	296
SEALAND EXPRESS KGJD Long Beach 21 30 26 0 77 SEALAND FREEDOM VTAM3 Houston 54 24 59 57 194 SEALAND HAWAII KIRF Seattle 62 68 62 65 257 SEALAND HONDURAS OUQP2 Miami 1 0 9 1 11 SEALAND INNOVATOR WGKF Oakland 23 0 0 20 43 SEALAND INTEGRITY WPVD Houston 31 104 125 52 312 SEALAND INTREPID 9VWZ Norfolk 33 0 36 33 102 SEALAND INTREPID 9VWZ Norfolk 33 0 36 33 102 SEALAND MARINER VTAM5 Houston 19 14 22 40 95 SEALAND MERCURY V7AP6 Oakland 11 33 43 16 103 SEALAND MERCOR WPGK Long Beach 54 57 68 66 245	SEALAND EXPEDITION	WPGJ	Jacksonville	17	30	41		161
SEALAND FREEDOM V7AM3 Houston 54 24 59 57 194 SEALAND HAWAII KIRF Seattle 62 68 62 65 257 SEALAND HONDURAS OUQP2 Miami 1 0 9 1 11 SEALAND INDEPENDENCE WGIC Long Beach 28 13 1 4 46 SEALAND INNOVATOR WGKF Oakland 23 0 0 20 43 SEALAND INTEGRITY WPVD Houston 31 104 125 52 312 SEALAND INTREPID 9VWZ Norfolk 33 0 36 33 102 SEALAND LIBERATOR KHRP Oakland 37 55 37 5 134 16 103 SEALAND MARINER V7AM5 Houston 19 14 22 40 95 SEALAND MARINER V7AP5 Gakland 11 33 43 16 103 SEALAND MARINER V7AP7 Long Beach 54 57 68 6								
SEALAND HAWAIIKIRFSeattle62686265257SEALAND HONDURASOUQP2Miani109111SEALAND INDEPENDENCEWGJCLong Beach23002043SEALAND INDEPENDENCEWGKFOakland23002043SEALAND INTREPID9VWZMorfolk3303633102SEALAND INTREPID9VWZNorfolk3303633102SEALAND LIBERATORKHRPOakland3755375134SEALAND MARINERV7AM5Houston1914224095SEALAND MERCURYV7AP6Oakland11334316103SEALAND METCORWFARLong Beach31263211100SEALAND NAVIGATORWFGKLong Beach54576866245SEALAND PACIFICWSRLLong Beach40617474249SEALAND PATRIOTKHRFOakland34163126107SEALAND PATRIOTKHRFOakland34163126107SEALAND PACERVJAP8Long Beach1847642113SEALAND PARTRIOTKHRFOakland44564633179SEALAND RACERVFLHLong Beach1847642113SEALAND R								
SEALAND HONDURASOUQP2Miami109111SEALAND INDEPENDENCEWGICLong Beach28131446SEALAND INNOVATORWGKFOakland23002043SEALAND INNOVATORWPVDHouston3110412552312SEALAND INTEGRITYWPVDHouston3110412552312SEALAND KODIAKKGTZSeattle5114151393SEALAND KODIAKKGTZSeattle5114224095SEALAND MERCURYV7AP5Houston1914224095SEALAND MERCURYV7AP6Oakland11334316103SEALAND MERCURYV7AP7Long Beach54576866245SEALAND PACIFICWSRLLong Beach54576866245SEALAND PACIFICWSRLLong Beach63414041185SEALAND PACUERWJBJLong Beach63414041185SEALAND PRODUCERWJBJLong Beach1847642113SEALAND RACERV7AP8Long Beach1847642113SEALAND RELIANCEWFLHLong Beach1847642113SEALAND RELIANCEWFLGOakland44564633179								
SEALAND INDEPENDENCEWGICLong Beach28131446SEALAND INNOVATORWGKFOakland23002043SEALAND INTEGRITYWPVDHouston3110412552312SEALAND INTEGRITYWVZNorfolk3303633102SEALAND LIDERATORKGTZSeatle5114151393SEALAND LIBERATORKIRPOakland3755375134SEALAND MARINERV7AM5Houston1914224095SEALAND MERCURYV7AP6Oakland11334316103SEALAND METEORV7AP7Long Beach31263211100SEALAND AVIGATORWPGKLong Beach54576866245SEALAND PACIFICWSRLLong Beach40617474249SEALAND PACIFICKHRFOakland341611101011SEALAND PERFORMANCEKRPDHouston62623247203SEALAND PRODUCERWIBJLong Beach1847642113SEALAND RACERV7AP8Long Beach1847642113SEALAND RACERWFLHLong Beach1847642113SEALAND SPRITWFLGOakland74544944175<								
SEALAND INNOVATOR WGKF Oakland 23 0 0 20 43 SEALAND INTEGRITY WPVD Houston 31 104 125 52 312 SEALAND INTREPID 9VWZ Norfolk 33 0 36 33 102 SEALAND KODIAK KGTZ Seatle 51 14 15 13 93 SEALAND LIBERATOR KHRP Oakland 37 55 37 5 134 SEALAND MARINER V7AM5 Houston 19 14 22 40 95 SEALAND MECURY V7AP6 Oakland 11 33 43 16 103 SEALAND PACIFIC WPGK Long Beach 54 57 68 66 245 SEALAND PACIFIC WSRL Long Beach 40 61 74 74 249 SEALAND PACIFIC KIRF Oakland 34 16 31 26 107 SEALAND PACIFIC<								
SEALAND INTEGRITYWPVDHouston3110412552312SEALAND INTREPID9VWZNorlolk3303633102SEALAND KODIAKKGTZSeattle5114151393SEALAND LIBERATORKHRPOakland3755375134SEALAND MARINERV7AM5Houston1914224095SEALAND MERCURYV7AP6Oakland11334316103SEALAND METEORV7AP7Long Beach31263211100SEALAND PACIFICWSRLLong Beach54576866245SEALAND PACIFICWSRLLong Beach40617474249SEALAND PACRITOTKHRFOakland34163126107SEALAND PACRITOTKHRFOakland34163126107SEALAND PATRIOTKHRFOakland34163126107SEALAND PACRITOKHRFOakland34163126107SEALAND PRODUCERWJBJLong Beach63414041185SEALAND RACERV7AP8Long Beach1847642113SEALAND RACERWFLHLong Beach1847642113SEALAND RACERWFLGOakland75635068256SEALAN								
SEALAND KODIAKKGTZSeattle5114151393SEALAND LIBERATORKHRPOakland3755375134SEALAND MERCURYV7AM5Houston1914224095SEALAND MERCURYV7AP6Oakland11334316103SEALAND MERCURYV7AP7Long Beach31263211100SEALAND PACIFICWPGKLong Beach54576866245SEALAND PACIFICWSRLLong Beach34163126107SEALAND PACIFICWSRLLong Beach34163126107SEALAND PACIFICWSRLLong Beach63414041185SEALAND PRODUCERWJBJLong Beach63414041185SEALAND QUALITYKRNJJacksonville36274737147SEALAND RELIANCEWFLHLong Beach1847642113SEALAND RELIANCEWFLGOakland44564633179SEALAND SPIRITWFLGOakland75635068256SEALAND TACOMAKGTYSeattle37454944175SEALAND TACOMAKGTYSeattle37454944167SEALAND TACOMAKGTYSeattle37454941167 <td< td=""><td></td><td></td><td></td><td>31</td><td>104</td><td>125</td><td>52</td><td>312</td></td<>				31	104	125	52	312
SEALAND LIBERATORKHRPOakland3755375134SEALAND MARINERV7AM5Houston1914224095SEALAND MERCURYV7AP6Oakland11334316103SEALAND METEORV7AP7Long Beach31263211100SEALAND NAVIGATORWPGKLong Beach54576866245SEALAND PACIFICWSRLLong Beach40617474249SEALAND PERFORMANCEKRPDHouston62623247203SEALAND PERFORMANCEKRPDHouston63414041185SEALAND QUALITYKRNJJacksonville36274737147SEALAND RELIANCEWFLHLong Beach1847642113SEALAND SPIRITWFLGOakland44564633179SEALAND TACOMAKGTYSeattle37454944175SEALAND TACOMAKGTYSeattle3745494416SEALAND TACOMAKGTYSeattle37454944175SEALAND TACOMAKGTYSeattle37454944175SEALAND TACOMAKGTYSeattle3745494416SEALAND TACOMAKGTYSeattle3745494116SEALA	SEALAND INTREPID	9VWZ	Norfolk	33	0	36	33	102
SEALAND MARINERV7AM5Houston1914224095SEALAND MERCURYV7AP6Oakland11334316103SEALAND METEORV7AP7Long Beach31263211100SEALAND NAVIGATORWPGKLong Beach40617474249SEALAND PACIFICWSRLLong Beach40617474249SEALAND PARTIOTKHRFOakland34163126107SEALAND PERFORMANCEKRPDHouston62623247203SEALAND QUALITYKRNJLong Beach63414041185SEALAND QUALITYKRNJJacksonville36274737147SEALAND SPIRITWFLHLong Beach1847642113SEALAND SPIRITWFLGOakland44564633179SEALAND TRADERKIRHOakland75635068256SEALAND TRADERKHRKLong Beach23295461167SEALAND TRADERKHRKLong Beach100139SEALAND TRADERKHRKLong Beach1001163SEALAND TRADERKHRKLong Beach1001167SEALAND TRADERKHRKLong Beach100139SEARIVER								
SEALAND MERCURYV7AP6Oakland11334316103SEALAND METEORV7AP7Long Beach31263211100SEALAND NAVIGATORWPGKLong Beach54576866245SEALAND PACIFICWSRLLong Beach40617474249SEALAND PATRIOTKHRFOakland34163126107SEALAND PERFORMANCEKRPDHouston62623247203SEALAND PRODUCERWJBJLong Beach63414041185SEALAND RACERV7AP8Long Beach1847642113SEALAND RACERV7AP8Long Beach1847642113SEALAND SPIRITWFLGOakland44564633179SEALAND TACOMAKGTYSeattle37454944175SEALAND TACOMAKGTYSeattle3745494416SEALAND VOYAGERKHRKLong Beach23295461167SEALAND VOYAGERKHRKLong Beach100011SEALAND VOYAGERKHRKLong Beach10001139SEARIVER NORTH SLOPEKHRKLong Beach100011021SEARIVER NORTH SLOPEKHRQOakland10 <td></td> <td></td> <td></td> <td></td> <td></td> <td></td> <td></td> <td></td>								
SEALAND METEOR V7AP7 Long Beach 31 26 32 11 100 SEALAND NAVIGATOR WPGK Long Beach 54 57 68 66 245 SEALAND PACIFIC WSRL Long Beach 40 61 74 74 249 SEALAND PATRIOT KHRF Oakland 34 16 31 26 107 SEALAND PERFORMANCE KRPD Houston 62 62 32 47 203 SEALAND PRODUCER WJBJ Long Beach 63 41 40 41 185 SEALAND RACER V7AP8 Long Beach 18 47 6 42 113 SEALAND RACER V7AP8 Long Beach 82 70 60 79 291 SEALAND RALAND SPIRIT WFLG Oakland 44 56 46 33 179 SEALAND TACOMA KGTY Seattle 37 45 49 44 175 SEALAND TRADER KIRH Oakland 75 63 50 68 256								
SEALAND NAVIGATORWPGKLong Beach54576866245SEALAND PACIFICWSRLLong Beach40617474249SEALAND PACIFICKHRFOakland34163126107SEALAND PERFORMANCEKRPDHouston62623247203SEALAND PRODUCERWJBJLong Beach63414041185SEALAND QUALITYKRNJJacksonville36274737147SEALAND RACERV7AP8Long Beach1847642113SEALAND RACERWFLHLong Beach82706079291SEALAND SPIRITWFLGOakland44564633179SEALAND TACOMAKGTYSeattle37454944175SEALAND TRADERKIRHOakland75635068256SEALAND VOYAGERKHRKLong Beach23295461167SEARIVER BAYTOWNKFPMOakland012151239SEARIVER NORTH SLOPEKHLQOakland100001SETO BIDGEJMQYOakland43345630163SEVEN OCEAN3EZB8Seattle00044								
SEALAND PACIFICWSRLLong Beach40617474249SEALAND PATRIOTKHRFOakland34163126107SEALAND PERFORMANCEKRPDHouston62623247203SEALAND PRODUCERWJBJLong Beach63414041185SEALAND QUALITYKRNJJacksonville36274737147SEALAND RACERV7AP8Long Beach1847642113SEALAND RELIANCEWFLHLong Beach82706079291SEALAND SPIRITWFLGOakland44564633179SEALAND TACOMAKGTYSeattle37454944156SEALAND TRADERKIRHOakland75635068256SEALAND VOYAGERKHRKLong Beach1001167SEARIVER BAYTOWNKFPMOakland012151239SEARIVER NORTH SLOPEKHLQOakland10100121SETO BIDGEJMQYOakland43345630163SEVEN OCEAN3EZB8Seattle00044								
SEALAND PATRIOTKHRFOakland34163126107SEALAND PERFORMANCEKRPDHouston62623247203SEALAND PRODUCERWJBJLong Beach63414041185SEALAND QUALITYKRNJJacksonville36274737147SEALAND RACERV7AP8Long Beach1847642113SEALAND SPIRITWFLHLong Beach82706079291SEALAND SPIRITWFLGOakland44564633179SEALAND TRADERKIRHOakland75635068256SEALAND TRADERKIRHOakland012151239SEALAND VOYAGERKHRKLong Beach1001167SEARIVER LONG BEACHWHCALong Beach1001167SEARIVER NORTH SLOPEKHLQOakland1010101239SEARIVER NORTH SLOPEJMQYOakland43345630163SEVEN OCEAN3EZB8Seattle00044								
SEALAND PERFORMANCEKRPDHouston62623247203SEALAND PRODUCERWJBJLong Beach63414041185SEALAND QUALITYKRNJJacksonville36274737147SEALAND QUALITYKRNJJacksonville36274737147SEALAND RACERV7AP8Long Beach1847642113SEALAND RELIANCEWFLHLong Beach82706079291SEALAND SPIRITWFLGOakland44564633179SEALAND TACOMAKGTYSeattle37454944175SEALAND TRADERKIRHOakland75635068256SEALAND VOYAGERKHRKLong Beach23295461167SEARIVER BAYTOWNKFPMOakland012151239SEARIVER NORTH SLOPEKHLQOakland1010001SETO BRIDGEJMQYOakland43345630163SEVEN OCEAN3EZB8Seattle00044								
SEALAND QUALITY KRNJ Jacksonville 36 27 47 37 147 SEALAND RACER V7AP8 Long Beach 18 47 6 42 113 SEALAND RACER WFLH Long Beach 82 70 60 79 291 SEALAND RELIANCE WFLH Long Beach 82 70 60 79 291 SEALAND SPIRIT WFLG Oakland 44 56 46 33 179 SEALAND TACOMA KGTY Seattle 37 45 49 44 175 SEALAND TRADER KIRH Oakland 75 63 50 68 256 SEALAND VOYAGER KHRK Long Beach 23 29 54 61 167 SEARIVER BAYTOWN KFPM Oakland 0 12 15 12 39 SEARIVER LONG BEACH WHCA Long Beach 1 0 0 1 1 0 1	SEALAND PERFORMANCE							
SEALAND RACER V7AP8 Long Beach 18 47 6 42 113 SEALAND RACER WFLH Long Beach 82 70 60 79 291 SEALAND RELIANCE WFLH Long Beach 82 70 60 79 291 SEALAND SPIRIT WFLG Oakland 44 56 46 33 179 SEALAND SPIRIT KGTY Seatule 37 45 49 44 175 SEALAND TRADER KIRH Oakland 75 63 50 68 256 SEALAND VOYAGER KIRK Long Beach 23 29 54 61 167 SEARIVER BAYTOWN KFPM Oakland 0 12 15 12 39 SEARIVER LONG BEACH WHCA Long Beach 1 0 0 1 1 SETO BRIDGE JMQY Oakland 10 10 1 0 21 SEVEN OCEAN	SEALAND PRODUCER	WJBJ	Long Beach	63	41	40	41	185
SEALAND RELIANCE WFLH Long Beach 82 70 60 79 291 SEALAND SPIRIT WFLG Oakland 44 56 46 33 179 SEALAND SPIRIT WFLG Oakland 44 56 46 33 179 SEALAND TACOMA KGTY Seattle 37 45 49 44 175 SEALAND TACOMA KIRH Oakland 75 63 50 68 256 SEALAND VOYAGER KIRK Long Beach 23 29 54 61 167 SEARIVER BAYTOWN KFPM Oakland 0 12 15 12 39 SEARIVER LONG BEACH WHCA Long Beach 1 0 0 0 1 SEARIVER NORTH SLOPE KHLQ Oakland 10 10 1 0 21 SETO BRIDGE JMQY Oakland 43 34 56 30 163 SEVEN OCEAN								
SEALAND SPIRITWFLGOakland44564633179SEALAND TACOMAKGTYSeattle37454944175SEALAND TRADERKIRHOakland75635068256SEALAND VOYAGERKHRKLong Beach23295461167SEARIVER BAYTOWNKFPMOakland012151239SEARIVER LONG BEACHWHCALong Beach10001SEARIVER NORTH SLOPEKHLQOakland10101021SETO BRIDGEJMQYOakland43345630163SEVEN OCEAN3EZB8Seattle00044								
SEALAND TACOMA KGTY Seattle 37 45 49 44 175 SEALAND TRADER KIRH Oakland 75 63 50 68 256 SEALAND VOYAGER KIRK Long Beach 23 29 54 61 167 SEARIVER BAYTOWN KFPM Oakland 0 12 15 12 39 SEARIVER LONG BEACH WHCA Long Beach 1 0 0 1 1 0 1 0 11 0 1 0 1 1 0 1 0 1 0 1 1 0 1 0 1 0 1 0 1 0 1 0 1 0 1 0 1 0 1 0 1 0 1 0 1 0 1 0 1 0 1 0 1 0 1 1 0 1 1 0								
SEALAND TRADER KIRH Oakland 75 63 50 68 256 SEALAND VOYAGER KHRK Long Beach 23 29 54 61 167 SEARIVER BAYTOWN KFPM Oakland 0 12 15 12 39 SEARIVER LONG BEACH WHCA Long Beach 1 0 0 1 SEARIVER NORTH SLOPE KHLQ Oakland 10 10 1 0 21 SETO BRIDGE JMQY Oakland 43 34 56 30 163 SEVEN OCEAN 3EZB8 Seattle 0 0 0 4 4								
SEALAND VOYAGER KHRK Long Beach 23 29 54 61 167 SEARIVER BAYTOWN KFPM Oakland 0 12 15 12 39 SEARIVER LONG BEACH WHCA Long Beach 1 0 0 1 SEARIVER NORTH SLOPE KHLQ Oakland 10 10 1 0 21 SETO BRIDGE JMQY Oakland 43 34 56 30 163 SEVEN OCEAN 3EZB8 Seattle 0 0 0 4 4								
SEARIVER BAYTOWNKFPMOakland012151239SEARIVER LONG BEACHWHCALong Beach10001SEARIVER NORTH SLOPEKHLQOakland10101021SETO BRIDGEJMQYOakland43345630163SEVEN OCEAN3EZB8Seattle00044								
SEARIVER LONG BEACHWHCALong Beach10001SEARIVER NORTH SLOPEKHLQOakland10101021SETO BRIDGEJMQYOakland43345630163SEVEN OCEAN3EZB8Seattle00044								
SEARIVER NORTH SLOPE KHLQ Oakland 10 10 1 0 21 SETO BRIDGE JMQY Oakland 43 34 56 30 163 SEVEN OCEAN 3EZB8 Seattle 0 0 0 4 4								
SETO BRIDGE JMQY Oakland 43 34 56 30 163 SEVEN OCEAN 3EZB8 Seattle 0 0 0 4 4								
SEVEN OCEAN 3E2B8 Seattle 0 0 4 4								
SHIRAOI MARU 3ECM7 Seattle 69 85 131 114 399			Seattle	0	0	0	4	4
	SHIRAOI MARU	3ECM7	Seattle	69	85	131	114	399



Continued from Page 89

SHIP NAME	CALL	PORT	MAY	JUN	JUL	AUG	TOTAL
SIDNEY FOSS	WYL5445	Seattle	3	8	6	1	18
SKAGEN MAERSK	OYOS2	Seattle	20	0	40	11	71
SKAUBRYN	LAJV4	Seattle	36	65	49	50	200
SKAUGRAN	LADB2	Seattle	45	20	25	22	112
SKODSBORG	OYRJ4	Houston	12	27	0	0	39
SNOW CRYSTAL	C6ID8	New York City	67	75	42	60	244
SOFIE MAERSK	OZUN2	Seattle	7	0	7	28	42
SOL DO BRASIL	ELQQ4	Baltimore	37	43	27	29	136
SOLAR WING SOROE MAERSK	ELJS7 OYKJ2	Jacksonville Seattle	81 0	77 0	81 19	91 0	330 19
SOROE MAERSK SOUTHDOWN CHALLENGER	WA4659	Cleveland	81	64	43	48	236
SOVEREIGN MAERSK	OYGA2	Seattle	14	17	43	29	60
ST BLAIZE	J8FO	Norfolk	3	9	10	2)	24
STACEY FOSS	WYL4909	Seattle	0	4	0	0	4
STAR ALABAMA	LAVU4	Baltimore	34	0	69	47	150
STAR AMERICA	LAVV4	Jacksonville	23	19	53	0	95
STAR DOVER	LAEP4	Seattle	48	12	37	30	127
STAR EV VIVA	LAHE2	Jacksonville	12	13	0	10	35
STAR FRASER	LAVY4	Houston	36	26	25	56	143
STAR GEIRANGER	LAKQ5	Norfolk	23	31	0	34	88
STAR GRAN	LADR4	Long Beach	0	14	0	22	36
STAR GRINDANGER	LAKR5	Norfolk	28	21	48	0	97
STAR HANSA	LAXP4	Jacksonville	24	23	29	30	106
STAR HARDANGER	LAXD4	Baltimore	14	5	0	8	27
STAR HARMONIA	LAGB5	Baltimore	24	1	0	6	31
STAR HERDLA	LAVD4	Baltimore	35	14	0	58	107
STAR HIDRA	LAVN4	Baltimore	0	0	0	15	15
STAR HIDRA	LAVX4	Seattle	15	0	0	0	15
STAR HOYANGER	LAXG4	Baltimore	5	25	4	10	44
STAR SKARVEN STAR TRONDANGER	LAJY2	Miami Baltimore	45 9	0 9	0	0 13	45 31
STAR TRONDANGER STATENDAM	LAQQ2 PHSG	Miami	9	9	0	13	51
STELLAR IMAGE	3FDO6	Seattle	81	78	9	0	168
STELLAR KOHINOOR	3FFG8	Seattle	0	0	19	23	42
STENA CLIPPER	C6MX4	Miami	65	49	24	26	164
STEPHAN J	V2JN	Miami	123	123	127	93	466
STEWART J. CORT	WYZ3931	Chicago	106	80	57	19	262
STONEWALL JACKSON	KDDW	New Orleans	23	0	0	16	39
STRONG PATRIOT	WCZ8589	Norfolk	0	0	0	6	6
STRONG VIRGINIAN	KSPH	Oakland	0	1	0	0	1
SUN DANCE	3ETQ8	Seattle	25	12	8	0	45
SUNBELT DIXIE	D5BU	Baltimore	21	16	25	14	76
SUSAN MAERSK	OYIK2	Seattle	0	16	1	0	17
SUSAN W. HANNAH	WAH9146	Chicago	6	2	9	15	32
SVEND MAERSK	OYJS2	Seattle	0	1	16	0	17
SVENDBORG MAERSK	OZSK2	Seattle	0	39	0	7	46
T/V STATE OF MAINE	NTNR	Norfolk	35	29	10	0	74
TAI HE TAIKO	BOAB	Long Beach	24 0	23 0	25 0	41 4	113 4
TAKARA	LAQT4 LAZN4	New York City Baltimore	0	0	0	4	4
TALISMAN	LAOW5	Jacksonville	0	0	0	12	12
TAMPA	LMWO3	Long Beach	12	0	0	0	12
TANABATA	WCZ5535	Baltimore	27	12	39	34	112
TAUSALA SAMOA	V2KS	Seattle	47	58	77	64	246
TECO TRADER	KSDF	Houston	89	58	72	18	237
TEQUI	3FDZ5	Seattle	19	15	0	18	52
TEXAS CLIPPER	KVWA	Houston	0	53	33	6	92
THORKIL MAERSK	MSJX8	Miami	57	58	45	47	207
TMM MEXICO	3FRY9	Houston	48	38	56	49	191
TOBIAS MAERSK	MSJY8	Long Beach	26	34	43	42	145
TORM FREYA	ELVY8	Norfolk	26	39	25	36	126
TOWER BRIDGE	ELJL3	Long Beach	17	16	10	10	53
TRADE COSMOS	VRUQ2	Miami	0	0	15	69	84
TREIN MAERSK	MSQQ8	Baltimore	47	49	38	37	171
TROJAN STAR	C6OD7	Baltimore	0	25	8	0	33
TROPIC FLYER	J8NV	Miami	16	12	8	4	40
TROPIC LURE	J8PD	Miami	15	30	32	23	100
TROPIC SUN	3EZK9	New Orleans	3	2	0	11	16
TROPIC TIDE	3FGQ3	Miami	4	4	5	8	21
TULSIDAS	ATUJ	Norfolk	0	0	18	12	30
TUSTUMENA UNITED SPIRIT	WNGW ELYB2	Seattle Seattle	30 0	21 0	25 0	28 38	104 38
STATED STIRT	LLI D2	Statut	0	0	-	30	50



Continued from Page 90

SHIP NAME	CALL	PORT	MAY	JUN	JUL	AUG	TOTAL
USCGC ACACIA (WLB406)	NODY	Chicago	0	1	0	0	1
USCGC ACTIVE WMEC 618	NRTF	Seattle	2	4	0	0	6
USCGC BRAMBLE (WLB 392)	NODK	Cleveland	4	0	20	0	24
USCGC BRISTOL BAY USCGC COURAGEOUS	NRLY NCRG	Cleveland Norfolk	0	0 6	3 7	0	3 13
USCGC DURAGEOUS USCGC DURABLE (WMEC 628)	NRUN	Houston	0	6 4	2	7	13
USCGC GENTIAN	NBHF	Norfolk	0	30	3	0	33
USCGC HAMILTON WHEC 715	NMAG	Long Beach	2	0	0	0	2
USCGC HEALY WAGB-20	NEPP	Seattle	99	135	75	28	337
USCGC JEFFERSON ISLAND	NORW	New York City	2	0	1	0	3
USCGC KUKUI (WLB-203)	NKJU	Seattle	14	12	0	12	38
USCGC MACKINAW	NRKP	Chicago	0	0	15	1	16
USCGC MELLON (WHEC 717)	NMEL	Seattle Norfolk	4 0	24 0	6 24	0 30	34 54
USCGC NORTHLAND WMEC 904 USCGC POLAR SEA_(WAGB 1	NLGF NRUO	Seattle	0	0	24	50	54 6
USCGC POLAR STAR (WAGB 1	NBTM	Seattle	1	0	24	75	100
USCGC SUNDEW (WLB 404)	NODW	Chicago	4	4	2	0	100
USCGC VIGOROUS WMEC 627	NQSP	Baltimore	0	2	1	0	3
USNS BRUCE C. HEEZEN	NBID	New Orleans	17	15	8	0	40
USNS GUS W. DARNELL	KCDK	Houston	36	29	15	19	99
USNS NAVAJO_(TATF-169)	NOYK	Long Beach	17	15	31	50	113
USNS PERSISTENT	XXXX	Norfolk	4	0	8	0	12
USNS SUMNER VEGA	NZAU 9VJS	New Orleans Houston	33 42	42 12	38 31	40 21	153 106
VEGA VICTORIA	GBBA	Miami	42	27	7	0	44
VIRGINIA	3EBW4	Seattle	16	16	22	0	54
VLADIVOSTOK	UBXP	Seattle	57	54	39	67	217
WAARDRECHT	S6BR	Seattle	106	28	47	22	203
WASHINGTON HIGHWAY	JKHH	Seattle	74	131	102	89	396
WEATHERBIRD II	WCT6653	Seattle	13	1	0	4	18
WECOMA	WSD7079	Seattle	10	89	40	51	190
WESTERN BRIDGE	C6JQ9	Baltimore	84 23	79 40	77	74 0	314
WESTWARD WESTWARD VENTURE	WZL8190 KHJB	Miami Seattle	23 14	40 31	1 29	19	64 93
WESTWARD VENTORE WESTWOOD ANETTE	C6QO9	Seattle	33	42	51	30	156
WESTWOOD BELINDA	C6CE7	Seattle	49	45	40	42	176
WESTWOOD BORG	LAON4	Seattle	90	24	52	71	237
WESTWOOD BREEZE	LAOT4	Seattle	21	49	64	60	194
WESTWOOD CLEO	C6OQ8	Seattle	31	38	37	24	130
WESTWOOD JAGO	C6CW9	Seattle	24	39	37	39	139
WESTWOOD MARIANNE	C6QD3	Seattle	50	56	51	65	222
WIELDRECHT WILFRED SYKES	S6BO WC5932	Seattle Chicago	4 8	1 2	0 9	0 9	5 28
WILLIAM E. CRAIN	ELOR2	Oakland	9	10	6	30	28 55
WILSON	WNPD	New Orleans	56	21	16	19	112
WORLD SPIRIT	ELWG7	Seattle	19	25	23	19	86
YUCATAN	3FTA9	Houston	45	65	28	30	168
YURIY OSTROVSKIY	UAGJ	Seattle	48	42	41	42	173
ZIM AMERICA	4XGR	Newark	15	53	19	11	98
ZIMASIA	4XFB	New Orleans	70	59	21	46	196
ZIM ATLANTIC ZIM CANADA	4XFD 4XGS	New York City	24	82	75	60 23	241
ZIM CANADA ZIM CHINA	4XGS 4XFQ	Norfolk New York City	33 36	18 10	3 23	23 64	77 133
ZIM EUROPA	4XFN	New York City	30 7	10	4	04	133
ZIM HONG KONG	4XGW	Houston	17	13	28	23	81
ZIM IBERIA	4XFP	New York City	20	50	40	18	128
ZIM ISRAEL	4XGX	New Orleans	12	43	41	14	110
ZIMITALIA	4XGT	New Orleans	62	64	17	3	146
ZIM JAMAICA	4XFE	New York City	18	66	26	19	129
ZIM JAPAN ZIM KOPEA	4XGV	Baltimore	57	37	12	25	131
ZIM KOREA ZIM MONTEVIDEO	4XGU V2AG7	Miami Norfolk	42 2	52 0	18 0	21 0	133 2
ZIM MONTEVIDEO ZIM PACIFIC	4XFC	New York City	16	22	45	64	147
ZIM SEATTLE	ELWZ3	Seattle	48	31	39	35	153
ZIM U.S.A.	4XFO	New York City	40	19	35	49	143
			-	-		-	-
Totals	May	24698					
	Jun	24878					
	Jul	24589					
	Aug	<u>24133</u>					
Period Total		98298					





Buoy Climatological Data Summary -

May through August 2000

Weather observations are taken each hour during a 20-minute averaging period, with a sample taken every 0.67 seconds. The significant wave height is defined as the average height of the highest one-third of the waves during the average period each hour. The maximum significant wave height is the highest of those values for that month. At most stations, air temperature, water temperature, wind speed and direction are sampled once per second during an 8.0-minute averaging period each hour (moored buoys) and a 2.0-minute averaging period for fixed stations (C-MAN). Contact NDBC Systems Operation Division, Stennis Space Center, Mississippi 39529 or phone (228) 688-2840 for more details.

BUOY	LAT	LONG	OBS	MEAN AIR TP (C)	MEAN SEA TP (C)	MEAN SIG WAVE HT (M)	MAX SIG WAVE HT (M)	MAX SIG WAVE HT (DA/HR)	SCALAR MEAN WIND SPEED (KNOTS)	PREV WIND (DIR)	MAX WIND (KTS)	MAX WIND (DA/HR)	MEAN PRESS (MB)
May 2	2000												
41004	32.5N	079.1W	731	22.9	23.1	1.1	2.3	30/02	12.2	SW	22.5	30/00	1016.5
41008	31.4N	080.9W	737	23.4	23.5	0.8	2.1	30/07	11.5	S	23.3	30/05	1017.1
41009	28.5N	080.2W	1468	24.5	25.3	0.8	1.7	22/05	10.8	Ē	20.0	22/05	1017.1
41010	28.9N	078.5W	1470	24.5	25.6	1.1	2.5	31/08	10.4	S	21.8	15/16	1019.3
42001	25.9N	089.7W	731	26.2	26.5	0.9	1.9	26/09	11.5	SE	23.1	26/05	1015.3
42002	25.9N	093.6W	725	26.0	26.3	1.3	2.5	26/23	13.7	SE	32.1	20/22	1013.9
42003	25.9N	085.9W	97	24.5	26.6	1.2	1.7	01/19	15.7	Е	21.2	01/16	1016.9
42007	30.1N	088.8W	725	25.3	26.0	0.7	1.4	05/06	12.2	S	21.4	14/07	1016.3
42035	29.2N	094.4W	735	25.1	25.8	1.1	2.2	18/08	12.4	SE	29.3	02/12	1014.0
42036	28.5N	084.5W	734	24.3	24.5				8.3	E	21.8	31/04	1016.4
42039	28.8N	086.0W	736	25.0	25.3	0.8	2.1	31/13	8.9	E	22.3	31/07	1017.2
42040	29.2N	088.2W	737	25.2	25.7	0.8	2.0	31/21	10.8	SE	20.0	31/18	1015.4
42041	27.2N	090.4W	738	25.6	25.7	1.0	1.9	18/21	9.4	SE	19.6	18/07	1014.8
44005	42.9N	068.9W	731	8.8	7.8	1.1	3.4	19/03	10.2	S	34.4	10/21	1013.9
44007	43.5N	070.1W	736	9.8	9.0	0.8	2.4	04/21	9.2	S	27.4	18/15	1013.3
44008	40.5N	069.4W	733	10.2	8.8	1.2	3.3	02/19	10.8	NE	26.8	18/22	1014.6
44009	38.5N	074.7W	725	14.6	13.6	1.1	3.6	29/21	11.4	S	28.8	29/18	1014.6
44011	41.1N	066.6W	737	9.7	8.5	1.4	3.5	02/21	10.6	NE	26.0	02/11	1015.2
44013	42.4N	070.7W	736	10.4	9.2	0.7	2.5	11/05	9.5	SE	28.2	18/20	1013.9
44014	36.6N	074.8W	731	16.1	15.1	1.2	5.4	29/20	11.0	S	35.9	29/18	1014.3
44025	40.3N	073.2W	733	12.3	11.5	1.0	2.9	18/20	10.5	S	30.1	19/15	1013.8
45001	48.1N	087.8W	738	4.9		0.5	2.6	08/18	8.8	SE	25.3	08/17	1010.5
45002	45.3N	086.4W	737	7.2	5.0	0.4	1.4	04/21	9.1	S	21.0	08/15	1011.6
45003	45.4N	082.8W	737	6.4	4.0	0.4	1.6	25/19	8.8	S	21.0	25/17	1011.9
45004	47.6N	086.5W	695	4.8	3.0	0.5	2.1	09/02	9.8	W	25.8	08/16	1011.4
45005	41.7N	082.4W	736	14.1	12.9	0.4	2.7	19/14	9.7	S	26.8	19/15	1012.6
45006	47.3N	089.9W	732	5.2	3.0	0.3	1.6	08/15	8.8	NE	21.6	13/10	1011.2
45007	42.7N	087.0W	190	10.0	6.7	0.2	0.8	08/19	8.9	S	18.7	09/02	1014.7
45008	44.3N	082.4W	737	7.5	5.0	0.3	1.8	19/10	9.2	S	22.5	19/09	1012.5
46001	56.3N	148.2W	735	5.8	6.1	1.7	3.6	11/00	10.6	Ŵ	22.2	10/21	1011.8
46002	42.5N	130.3W	728	11.0	10.9	2.3	5.5	03/11	12.5	SW	28.0	10/12	1018.5
46005	46.1N	131.0W	728	8.7	9.2	2.3	7.0	03/05	13.3	SW	27.4	03/08	1016.5
46011	34.9N	120.9W	727	11.8	11.0	2.2	5.0	11/02	13.7	NW	30.1	11/02	1015.2
46013	38.2N	123.3W	707	11.6	10.6	2.3	4.8	30/23	16.9	NW	35.0	31/01	1016.1
46014	39.2N	124.0W	724	11.6	11.1	2.2	4.5	04/06	12.8	NW	31.3	31/00	1016.7
46023	34.7N	121.0W	716	12.2	11.6	2.2	4.2	11/05	15.8	NW	33.6	11/02	1015.6



ය. Buoy Climatological Data Summary

Continued from Page 92

BUOY	LAT	LONG	OBS	MEAN AIR TP (C)	MEAN SEA TP (C)	MEAN SIG WAVE HT (M)	MAX SIG WAVE HT (M)	MAX SIG WAVE HT (DA/HR)	SCALAR MEAN WIND SPEED (KNOTS)	PREV WIND (DIR)	MAX WIND (KTS)	MAX WIND (DA/HR)	MEAN PRESS (MB)
46025	33.8N	119.1W	728	15.5	16.5	1.3	3.0	11/05	6.8	W	23.1	11/04	1012.9
46026	37.8N	122.8W	601	11.2	10.9	2.0	3.8	30/06	12.6	NW	28.8	25/23	1016.2
46027	41.8N	124.4W	654	11.4	11.7	1.9	3.9	03/21	10.4	NW	29.3	31/22	1017.7
46028	35.7N	121.9W	726	12.4	12.2	2.5	5.5	30/16	17.0	NW	32.1	30/14	1015.0
46029	46.1N	124.5W	372	11.4	13.2	1.7	3.1	27/11	10.6	NW	23.9	26/09	1019.3
46030	40.4N	124.5W	732	11.8	11.7	2.0	4.5	04/06	13.4	N	24.9	14/20	1018.6
46035	56.9N	177.8W	628	2.2	3.2	1.3	5.5	13/23	11.7	N	30.7	13/12	1018.5
46041 46042	47.3N 36.7N	124.8W 122.4W	689 648	10.5 12.6	11.7 12.7	1.9 2.1	4.6 4.2	03/23 31/08	9.1 14.7	NW NW	19.8 27.2	26/10 18/23	1016.3 1016.5
46047	32.4N	1122.4W	673	13.4	13.7	2.1	5.3	11/14	14.7	NW	28.8	11/10	1010.5
46050	44.6N	124.5W	712	11.3	12.3	2.0	5.6	03/19	10.3	N	25.5	27/09	1018.2
46053	34.2N	119.8W	727	13.8	13.6	1.4	2.7	10/23	10.0	W	29.5	10/22	1013.0
46054	34.3N	120.4W	716	12.3	12.0	2.1	3.8	11/04	19.3	NW	34.4	11/04	1013.5
46059	38.0N	130.0W	727	12.2	12.7	2.1	4.4	14/15	12.5	NW	27.6	13/08	1019.9
46060	60.6N	146.8W	1430	7.5	7.9	0.4	1.2	01/00	7.9	Е	23.1	23/08	1013.0
46061	60.2N	146.8W	1447		7.5	0.9	3.2	01/00	9.8	Е	26.0	01/17	
46062	35.1N	121.0W	706	11.9	11.0	2.1	3.8	30/21	14.3	NW	31.7	11/00	1014.6
46063 46066	34.2N 52.7N	120.7W 155.0W	731 456	12.3 5.2	11.9 5.3	2.3 1.8	4.5 3.4	31/00 15/04	16.0 12.4	NW W	31.3 20.8	11/05 22/22	1014.0 1016.1
51001	23.4N	162.3W	730	24.2	25	1.0	5.4	15/04	12.4		20.0	22/22	1010.1
June	2000												
41001	24.01	072 (1)	(82)	24.5	25.2	1.2	2.1	06/20	11.0	CW	24.7	06/14	1010.0
41001 41004	34.6N 32.5N	072.6W 079.1W	682 720	24.5 25.7	25.2 26.2	1.3 1.0	3.1 2.1	06/20 30/01	11.9 11.4	SW S	24.7 22.2	06/14 06/01	1019.0 1018.9
41004 41008	32.5N 31.4N	079.1W 080.9W	720 718	25.7 26.0	26.2 26.8	0.8	2.1	30/01 07/10	11.4	S	22.2 21.8	06/01 07/10	1018.9
41008	28.5N	080.9W	1438	26.2	26.6	0.8	1.9	01/00	10.0	SE	21.8	23/20	1019.1
41010	28.9N	078.5W	1439	26.5	27.0	1.1	1.8	10/23	9.9	SE	26.4	30/20	1021.2
42001	25.9N	089.7W	715	27.8	28.6	0.7	1.5	17/04	8.8	SE	19.2	09/08	1017.1
42002	25.9N	093.6W	716	27.8	28.5	1.0	2.3	10/07	12.1	SE	24.1	09/14	1015.9
42003	25.9N	085.9W	201	28.0	29.0	0.5	0.8	27/05	5.8	Е	20.8	27/00	1017.2
42007	30.1N	088.8W	702	27.0	28.3	0.5	1.2	01/00	9.6	S	22.7	26/04	1017.8
42019	27.9N	095.4W	174	27.9	28.5	0.8	1.1	23/18	9.8	S	15.7	24/06	1015.7
42035	29.2N	094.4W	719	27.5	28.4	1.0	2.0	17/07	12.4	S	22.5	09/21	1016.2
42036 42039	28.5N 28.8N	084.5W 086.0W	719 720	26.9 27.1	27.8 28.0	0.7	1.9	15/18	8.4 8.6	E E	22.3 23.9	18/04 15/16	1017.6 1018.5
42039	29.2N	080.0W	720	27.1	28.0	0.7	1.9	01/00	9.2	SE	19.0	30/01	1018.5
42041	27.2N	090.4W	720	27.6	28.4	0.7	1.7	10/15	7.9	SE	17.3	10/06	1016.6
44004	38.4N	070.6W	504	22.4	22.2	1.4	3.0	27/11	11.7	SW	22.0	27/04	1017.9
44005	42.9N	068.9W	718	13.1	11.7	1.1	4.7	07/09	10.4	S	32.3	06/23	1015.1
44007	43.5N	070.1W	719	13.9	12.3	0.8	2.9	07/01	8.3	S	28.4	07/05	1014.5
44008	40.5N	069.4W	718	13.6	11.6	1.2	3.4	06/19	10.1	SW	27.2	06/18	1016.5
44009	38.5N	074.7W	706	18.9	18.2	1.0	2.2	07/11	10.6	S	24.5	07/08	1016.8
44011	41.1N	066.6W	720	13.2	11.3	1.4	4.0	06/23	10.0	SW	25.3	06/17	1017.4
44013 44014	42.4N 36.6N	070.7W 074.8W	719 718	15.4 19.7	13.9	0.7 0.9	5.4 2.2	07/04 01/01	8.9 9.2	S S	35.6 19.8	07/02 27/22	1015.1 1017.0
44014	40.3N	074.8W 073.2W	718	19.7	16.3	1.1	2.2	06/10	9.2	S	26.4	07/00	1017.0
45001	48.1N	087.8W	720	5.8	10.5	0.5	2.7	11/03	9.9	sw	25.8	10/21	1013.3
45002	45.3N	086.4W	720	12.2	10.4	0.6	2.9	21/01	10.2	S	30.5	16/10	1013.1
45003	45.4N	082.8W	720	10.8	8.7	0.4	1.7	16/16	8.8	S	23.5	02/17	1013.8
45004	47.6N	086.5W	653	6.1	3.8	0.4	2.7	10/21	9.1	SE	28.0	10/21	1013.2
45005	41.7N	082.4W	696	19.1	18.6	0.4	2.6	05/22	9.6	SW	28.2	06/02	1014.9
45006	47.3N	089.9W	720	7.3	4.5	0.5	2.8	10/17	10.3	SW	28.4	10/16	1012.8
45007	42.7N	087.0W	585	15.2	13.6	0.4	1.4	12/09	10.0	S	21.2	20/17	1013.0
45008	44.3N	082.4W 148.2W	720	13.0	11.1	0.4	1.6	16/14 24/03	9.1 11.4	S S	22.3	14/22	1014.3 1013.1
46001 46002	56.3N 42.5N	148.2W 130.3W	714 715	8.4 12.7	8.9 12.5	1.9 2.0	4.8 4.0	12/06	11.4	s N	30.9 25.5	24/03 16/02	1013.1
46002	42.5N 46.1N	130.5 W 131.0W	713	12.7	12.5	1.7	3.8	12/08	11.6	NW	23.5	11/02	1021.6
46011	34.9N	120.9W	712	13.3	13.7	1.6	3.9	12/02	10.2	NW	28.2	11/01	1014.2
46013	38.2N	123.3W	709	11.6	10.6	1.8	4.4	14/11	10.5	NW	28.8	13/05	1014.2
46014	39.2N	124.0W	705	11.5	11.6	2.0	4.3	23/03	9.3	NW	27.6	19/09	1014.5
46022	40.8N	124.5W	597	11.6	10.9	2.3	6.1	16/05	10.5	Ν	26.2	16/18	1016.0
46023	34.7N	121.0W	710	13.4	13.8	1.6	3.7	11/07	11.9	NW	29.3	11/01	1014.5
46025	33.8N	119.1W	711	17.0	19.0	1.0	2.0	08/07	6.1	W	19.2	08/04	1012.5
46026	37.8N	122.8W	712	11.9	12.0	1.5	3.2	13/22	9.2	NW	25.5	11/04	1014.4
46027	41.8N	124.4W	674	11.1	10.1	2.1	4.8	16/01	13.3	NW	36.5	16/01	1015.1
46028 46029	35.7N 46.1N	121.9W 124.5W	708 701	13.1 12.8	13.5 13.5	1.9 1.8	3.8 4.7	11/09 12/11	11.3 12.1	NW NW	29.9 30.7	13/01 11/18	1013.8 1018.5
46029 46030	40.1N 40.4N	124.5W 124.5W	701	12.8	13.5	2.2	4.7	12/11 16/09	12.1 11.7	NW	30.7 26.6	22/11	1018.5
46030	40.4N 56.9N	124.5 W 177.8W	627	4.7	5.3	1.5	4.7	01/22	11.7	W	26.6	07/00	1016.4
46041	47.3N	177.8W	674	12.3	12.9	1.5	3.4	12/09	9.1	NW	18.7	09/19	1010.9
46042	36.7N	122.4W	709	13.0	12.9	1.8	3.8	14/04	9.2	NW	23.7	13/01	1014.8
46047	32.4N	119.5W	691	14.8	15.8	1.7	3.7	10/10	10.9	NW	24.5	09/12	1013.0
46050	44.6N	124.5W	717	12.6	12.2	1.9	4.5	12/06	13.8	Ν	29.7	11/18	1018.9
46053	34.2N	119.8W	710	15.6	16.8	1.0	2.0	09/12	8.7	W	23.7	09/04	1012.7
46054	34.3N	120.4W	709	13.9	14.3	1.6	3.2	12/04	15.4	NW	29.1	10/02	1012.9
											Contin	uea on .	Page 94

December 2000 93



े. Buoy Climatological Data Summary

Continued from Page 93

BUOY	LAT	LONG	OBS	MEAN AIR TP (C)	MEAN SEA TP (C)	MEAN SIG WAVE HT (M)	MAX SIG WAVE HT (M)	MAX SIG WAVE HT (DA/HR)	SCALAR MEAN WIND SPEED (KNOTS)	PREV WIND (DIR)	MAX WIND (KTS)	MAX WIND (DA/HR)	MEAN PRESS (MB)
46059	38.0N	130.0W	712	14.0	14.4	2.5	6.0	16/14	15.7	N	28.6	15/22	1020.3
46059	58.0N 60.6N	130.0W 146.8W	1384	14.0	14.4	0.5	1.6	19/14	7.1	SW	26.0	15/22 19/19	1020.3
46061	60.2N	146.8W	1422		11.5	1.1	3.1	19/19	8.3	Е	29.0	19/18	1016.3
46062	35.1N	121.0W	710	13.2	13.5	1.6	3.5	12/03	10.7	NW	27.8	11/01	1013.6
46063	34.2N	120.7W	714	13.6	13.7	1.9	3.5	11/07	13.5	NW	25.6	10/08	1013.0
46066	52.6N	155.0W	714	6.8	6.6	2.2	6.8	08/04	13.8	SW	27.2	07/21	1011.9
51001 51002	23.4N 17.2N	162.3W 157.8W	656 221	25.1 25.2	26.0 25.9	1.8 1.9	2.6 2.6	05/14 30/00	12.0 13.8	E E	20.2 19.6	06/02 29/20	1017.5 1013.2
51002	19.2N	160.7W	712	25.3	26.0	1.6	2.6	06/01	10.5	E	19.4	06/03	1015.2
51004	17.4N	152.5W	704	24.4	25.2	1.9	2.9	06/01	12.6	Е	21.0	13/03	1014.7
51028	00.0N	153.8W	707	26.6	26.6	1.9	3.2	04/03	11.2	Е	17.9	28/21	1009.9
ABAN6	44.3N	075.9W	720	16.5	14.0	0.0	1.6	0.5/01	4.9	S	16.6	25/14	1015.1
ALSN6 AUGA2	40.4N 59.4N	073.8W 153.4W	719 1431	19.4 9.5	17.0	0.8	1.6	06/01	13.4 9.7	S SE	32.2 32.9	07/05 07/14	1016.4 1014.7
BLIA2	60.8N	135.4 W 146.9W	1431	10.6					5.7	NW	24.2	19/23	1014.7
BURL1	28.9N	089.4W	719	27.3					10.2	SE	31.5	16/17	1017.3
BUZM3	41.4N	071.0W	720	16.2		0.8	2.0	07/03	13.3	SW	37.9	07/02	1015.7
CARO3	43.3N	124.4W	714	11.5					10.5	Ν	34.2	12/13	1019.0
CDRF1	29.1N	083.0W	720	26.6	20.2	0.0	1.5	05/04	8.4	W	28.6	27/20	1018.6
CHLV2	36.9N	075.7W	720	21.7	20.2	0.8	1.5	06/04	13.8	SW	27.2	19/02	1018.0
CLKN7 CSBF1	34.6N 29.7N	076.5W 085.4W	720 715	24.7 26.6					10.3 7.8	SW S	21.4 20.5	28/22 15/18	1018.9 1018.1
DBLN6	42.5N	079.3W	720	18.0					9.6	SW	26.6	11/14	1015.4
DESW1	47.7N	124.5W	714	12.3					11.3	NW	33.8	09/22	1018.0
DISW3	47.1N	090.7W	717	11.2					11.4	SW	30.7	22/00	1012.7
DPIA1	30.2N	088.1W	718	26.8					8.8	S	23.7	07/06	1018.3
DRFA2	60.5N	152.1W	1428	10.4	29.6				8.0	S	19.2	14/23	1014.2
DRYF1 DSLN7	24.6N 35.2N	082.9W 075.3W	720 239	27.7 24.0	28.6				8.7 14.5	E SW	20.5 28.6	26/05 29/18	1017.7 1018.3
DUCN7	36.2N	075.8W	720	23.5					11.2	SW	24.4	03/18	1018.3
FBIS1	32.7N	079.9W	720	25.8					10.8	SW	22.2	29/04	1019.2
FFIA2	57.3N	133.6W	704	11.1					6.4	S	19.8	04/15	1017.2
FPSN7	33.5N	077.6W	720	25.2		1.0	2.0	30/04	13.4	SW	33.4	06/05	1019.1
FWYF1	25.6N	080.1W	720	27.3	28.2				10.8	E	31.0	30/22	1018.4
GDIL1 GLLN6	29.3N 43.9N	089.9W 076.4W	720 715	27.3 15.2	29.2				7.9 10.9	SE SW	18.6 29.3	07/11 25/15	1017.9 1015.1
IOSN3	43.9N	070.4W	713	16.2					12.0	S	38.7	07/00	1013.1
KTNF1	29.8N	083.6W	720	25.7					8.3	Ē	23.9	05/21	1018.2
LKWF1	26.6N	080.0W	316	27.0	28.1				9.9	SE	18.4	09/15	1019.0
LONF1	24.8N	080.9W	720	27.6	29.4				9.4	Е	27.3	08/23	1018.3
MDRM1	44.0N	068.1W	691	11.9					12.9	S	32.1	07/09	10147
MISM1 MLRF1	43.8N 25.0N	068.8W 080.4W	720 78	12.5 28.0	29.0				13.0	SW SE	30.6 18.4	22/04 27/18	1014.7 1017.9
MRKA2	61.1N	146.7W	1427	28.0	29.0				7.8 6.9	NE	18.4	20/02	1017.9
NWPO3	44.6N	124.1W	717	11.5					11.3	N	34.5	12/08	1018.5
PILA2	59.7N	149.5W	1432	10.0					7.9	Ν	26.6	19/13	1015.1
PILM4	48.2N	088.4W	720	8.0					12.8	W	37.6	20/18	1013.3
POTA2	61.1N	146.7W	1420	10.5					6.6	NE	21.4	11/13	1015.9
PTAC1 PTAT2	39.0N 27.8N	123.7W 097.1W	710 711	11.7 27.4	28.7				9.1 16.3	N SE	24.1 27.0	13/10 09/20	1014.5 1014.2
PTGC1	34.6N	120.6W	717	13.3	20.7				13.5	N	29.1	05/11	1014.2
ROAM4	47.9N	089.3W	234	8.8					13.8	NE	35.0	10/16	1017.7
SANF1	24.4N	081.9W	720	27.5	28.5				9.6	Е	23.5	27/03	1017.3
SAUF1	29.8N	081.3W	720	26.4	27.7				10.0	SE	24.0	15/21	1019.0
SBIO1	41.6N	082.8W	720	20.4					10.7	SW	26.4	22/16	1014.7
SGNW3 SISW1	43.8N 48.3N	087.7W 122.8W	380 717	15.2 12.1					11.5 10.3	S W	27.1 35.4	21/21 12/09	1015.6 1017.5
SMKF1	24.6N	081.1W	720	27.7	29.4				10.5	E	28.9	12/09	1017.5
SPGF1	26.7N	079.0W	720	27.1					7.5	SE	23.0	30/23	1019.4
SRST2	29.7N	094.0W	713	27.5					12.9	S	25.6	17/20	1016.3
STDM4	47.2N	087.2W	720	10.5					14.8	S	33.2	20/18	1012.3
SUPN6	44.5N	075.8W	720	16.3	14.9				8.8	SW	28.0	25/16	1015.1
THIN6	44.3N	076.0W	709	16.4	22.1								
TPLM2	38.9N	076.4W	720	22.3	22.1								
July 2	000												
41001	34.6N	072.6W	560	25.3	26.7	1.5	2.8	17/07	12.3	SW	29.5	23/08	1014.2
41002	32.3N	075.2W	488	26.6	27.1	1.4	2.4	17/18	11.0	SW	28.6	17/06	1014.2
41004	32.5N	079.1W	741	27.1	27.7	1.0	2.1	06/10	10.4	SW	22.0	06/09	1014.9
41008	31.4N	080.9W	742	27.2	27.9	0.8	1.6	30/23	10.7	S	29.3	12/01	1015.3
41009	28.5N	080.2W	1479	27.0	28.0	0.8	2.1	17/04	9.7	SW	27.6	30/12	1015.5
41010	28.9N	078.5W	1481	27.8	28.2	1.2	2.3	17/04	10.8	SW	26.8	30/09	1016.4
42001 42002	25.9N 25.9N	089.7W 093.6W	742 736	28.9 28.8	30.2 29.8	0.4 0.5	1.1 1.0	15/21 10/07	5.8 7.1	SE SE	29.5 18.3	15/21 24/18	1016.2 1015.8
42002	25.9N 25.9N	095.0W	730	28.8	29.8	0.3	1.0	03/22	6.1	NW	21.0	03/15	1015.8
			=										
											Contin	ued on	Page 95



Buoy Climatological Data Summary

Continued from Page 94

BUOY	LAT	LONG	OBS	MEAN AIR TP (C)	MEAN SEA TP (C)	MEAN SIG WAVE HT (M)	MAX SIG WAVE HT (M)	MAX SIG WAVE HT (DA/HR)	SCALAR MEAN WIND SPEED (KNOTS)	PREV WIND (DIR)	MAX WIND (KTS)	MAX WIND (DA/HR)	MEAN PRESS (MB)
42007	30.1N	088.8W	736	29.0	29.8	0.3	1.0	14/11	9.5	W	26.4	21/21	1015.4
42019	27.9N	095.4W	744	28.4	29.0	0.7	1.4	03/08	9.0	S	18.1	24/02	1015.4
42020	26.9N	096.7W	507	28.1	28.4	0.8	1.6	11/11	11.4	SE	21.4	27/19	1015.1
42035	29.2N	094.4W	742	28.4	29.4	0.6	1.1	10/12	9.5	S	19.2	04/06	1015.9
42036 42039	28.5N 28.8N	084.5W 086.0W	742 743	28.4 28.9	29.3 29.7	0.6	1.5	14/19	8.4 8.6	W W	22.9 26.4	24/15 21/09	1014.7 1015.8
42039	29.2N	088.2W	738	29.2	30.3	0.0	1.5	04/19	9.2	W	25.3	30/19	1013.8
42040	27.2N	090.4W	739	28.7	29.9	0.4	1.3	04/15	6.0	w	26.4	31/20	1015.5
44004	38.4N	070.6W	296	23.6	26.9	1.0	1.8	05/09	12.7	N	31.1	10/14	1013.8
44005	42.9N	068.9W	742	17.2	16.5	1.0	2.8	16/15	9.6	S	27.0	16/16	1014.3
44007	43.5N	070.1W	742	16.7	15.7	0.7	2.4	17/01	7.2	S	23.7	17/00	1013.9
44008	40.5N	069.4W	741	17.0	15.8	1.1	2.7	10/18	7.1	Е	13.4	31/19	1015.2
44009	38.5N	074.7W	696	22.0	22.2	1.0	2.2	20/13	10.1	S	27.4	20/09	1015.0
44011	41.1N	066.6W	744	16.9	15.9	1.3	3.4	10/15	8.4	W	27.2	10/11	1015.8
44013	42.4N	070.7W	743	17.8	16.9	0.6	1.8	16/18	8.2	SE	21.6	27/14	1014.4
44014 44025	36.6N 40.3N	074.8W 073.2W	739	23.8	21.1	0.9 0.9	2.1	20/17 09/23	8.6	S S	22.3 22.7	17/02 15/12	1014.3
44023	40.3N 48.1N	075.2W 087.8W	743 741	21.0 12.0	21.1	0.9	2.1 1.7	17/15	9.5 8.1	SE	22.7	13/12	1014.4 1015.2
45002	45.3N	086.4W	742	17.5	17.1	0.5	2.5	08/21	9.4	NE	32.3	02/08	1015.1
45002	45.4N	080.4W	742	16.7	16.1	0.3	2.3	18/02	8.8	NW	26.8	18/02	1015.1
45003	47.6N	086.5W	743	11.9	10.0	0.3	1.9	17/20	8.2	NW	20.8	18/04	1015.8
45005	41.7N	082.4W	645	21.2	22.3	0.3	1.2	07/11	9.0	NE	19.2	09/22	1014.7
45006	47.3N	089.9W	742	13.6	11.8	0.3	1.3	05/23	8.2	NE	22.3	05/22	1015.7
45007	42.7N	087.0W	742	19.4	19.7	0.4	2.0	31/03	9.4	Ν	26.0	18/05	1014.6
45008	44.3N	082.4W	740	17.7	17.6	0.3	2.8	18/04	8.3	Ν	24.5	18/03	1015.2
46001	56.3N	148.2W	741	10.6	11.0	1.4	2.4	06/01	11.1	SW	21.0	21/04	1014.0
46002	42.5N	130.3W	743	15.5	15.3	1.5	2.4	09/13	10.9	NW	23.3	06/17	1022.4
46005	46.1N	131.0W	735	13.8	14.0	1.6	2.9	30/11	11.6	NW	20.0	17/02	1020.8
46011	34.9N	120.9W	741	13.8	14.3	1.8	3.4	20/01	13.8	NW	30.3	19/21	1015.8
46012	37.4N	122.7W	486	13.0	13.4	1.6	2.9	26/04	10.3	NW	19.6	22/05	1016.9
46013 46014	38.2N 39.2N	123.3W 124.0W	743	11.9	10.7	1.8	3.5	03/09 03/03	16.2 12.0	NW	31.1	03/11 03/04	1015.6
46014	40.8N	124.0W 124.5W	731 731	11.9 12.6	11.2 11.9	1.8 1.4	4.0 3.3	10/09	8.0	NW N	27.4 24.3	10/11	1016.2 1018.4
46022	40.8N 34.7N	124.5W	743	12.0	11.5	1.4	3.3	19/23	16.5	NW	30.7	19/19	1016.3
46025	33.8N	121.0W 119.1W	743	14.0	14.7	1.0	1.8	04/04	5.8	W	15.7	13/22	1010.5
46026	37.8N	122.8W	742	12.2	12.4	1.6	3.2	03/10	12.4	NW	26.4	05/04	1015.0
46027	41.8N	124.4W	727	11.8	11.2	1.4	3.5	03/02	7.7	NW	33.2	02/22	1017.4
46028	35.7N	121.9W	739	13.4	13.5	2.0	3.7	26/10	16.9	NW	30.1	20/03	1015.3
46029	46.1N	124.5W	733	14.2	14.4				8.8	Ν	22.0	15/22	1018.8
46030	40.4N	124.5W	740	11.8	10.2	1.5	3.4	10/11	12.7	Ν	22.9	10/10	1018.3
46035	56.9N	177.8W	676	8.1	8.9	1.1	3.1	12/21	10.5	SE	25.3	30/18	1012.5
46041	47.3N	124.8W	735	13.7	13.8	1.2	2.3	17/10					1018.6
46042	36.7N	122.4W	742	13.5	12.8	1.7	3.3	03/15	13.2	NW	25.6	20/02	1016.6
46047	32.4N	119.5W	728	15.7	17.0	2.1	4.0	20/09	15.3	NW	24.7	04/00	1014.2
46050	44.6N	124.5W	739	13.6	12.8	1.4	2.5	11/22	8.4	N	21.6	12/02	1019.5
46053 46054	34.2N 34.3N	119.8W 120.4W	743 724	16.0 13.9	17.0 14.6	1.1 1.7	2.2 3.1	04/00 20/07	10.0 21.3	W NW	23.7 34.4	04/03 20/08	1013.7 1014.0
46059	34.3N 38.0N	120.4 W	724	16.2	14.0	1.7	3.0	07/13	10.7	N	22.3	20/08	1014.0
46060	60.6N	130.0W 146.8W	1443	12.6	13.5	0.4	1.2	22/01	8.3	E	22.3	29/14	1022.3
46061	60.2N	146.8W	1467	12.0	13.4	0.4	3.3	22/04	8.4	E	29.9	22/05	1014.4
46062	35.1N	121.0W	739	13.5	14.3	1.7	3.0	20/03	15.3	NW	27.0	20/02	1015.3
46063	34.2N	120.7W	743	14.1	14.3	1.9	3.4	19/21	18.0	NW	23.1	04/08	1014.4
46066	52.6N	155.0W	739	9.0	8.7	1.5	2.8	06/19	11.1	SW	22.5	01/20	1017.6
48011	67.5N	164.5W	166	6.3	7.4	1.0	2.6	26/12	12.0	W	25.3	26/11	1006.5
51001	23.4N	162.3W	730	25.4	26.2	2.1	3.4	07/14	15.0	Е	23.0	26/16	1017.9
51002	17.2N	157.8W	735	25.6	26.1	2.3	3.3	07/13	17.1	E	25.8	18/19	1014.2
51003	19.2N	160.7W	730	25.9	26.5	1.9	5.0	09/22	12.7	E	21.4	04/21	1016.1
51004	17.4N	152.5W	738	25.1	25.6	2.3	3.4	07/05	15.6	E	22.9	06/13	1014.6
51028	00.0N	153.8W	738	26.2	26.4	1.9	2.8	01/03	11.8	E	19.6	02/17	1009.7
ABAN6	44.3N	075.9W	744	19.1	19.3	0.7	1.7	15/00	3.4	S	12.7	09/23	1015.1
ALSN6 AUGA2	40.4N	073.8W 153.4W	740	21.2	20.9	0.7	1.7	15/22	11.6	S	29.8	15/13	1015.4
	59.4N		1479	11.8					10.4	SE	25.8	27/19	1013.3
BLIA2 BURL1	60.8N 28.9N	146.9W 089.4W	1480 742	11.8 28.9					6.4 9.7	NW W	20.5 37.8	29/05 23/03	1015.3 1015.7
BUZM3	41.4N	039.4W	13	19.2		0.7	0.8	01/01	8.6	NW	16.7	01/00	1013.7
CARO3	43.3N	124.4W	744	13.0		0.7	0.0	01/01	6.0	N	22.4	15/17	1014.1
CDRF1	29.1N	083.0W	740	27.7					8.1	w	21.9	30/22	1015.5
CHLV2	36.9N	075.7W	741	23.1	22.3	0.8	2.4	24/22	11.3	S	36.0	24/21	1016.6
CLKN7	34.6N	076.5W	741	25.7					9.8	SW	23.6	26/00	1015.5
CSBF1	29.7N	085.4W	733	28.5					8.1	W	21.0	14/05	1014.9
DBLN6	42.5N	079.3W	743	20.0					6.7	S	19.7	09/22	1015.4
DESW1	47.7N	124.5W	735	13.1					9.1	NW	28.1	31/03	1018.5
DISW3	47.1N	090.7W	739	16.4					8.9	NE	25.4	06/00	1015.5
DPIA1	30.2N	088.1W	730	28.8					8.0	SW	29.0	21/21	1015.7
DRFA2	60.5N	152.1W	1475	11.6					9.1	S	23.9	17/22	1012.5
DRYF1	24.6N 35.2N	082.9W	743	28.8	30.4				5.4	SE	19.1	27/21	1016.1
DSLN7		075.3W	247	25.4					12.5	SW	34.1	24/18	1015.1



್ರಿ Buoy Climatological Data Summary

Continued from Page 95

BUOY	LAT	LONG	OBS	MEAN AIR TP (C)	MEAN SEA TP (C)	MEAN SIG WAVE HT (M)	MAX SIG WAVE HT (M)	MAX SIG WAVE HT (DA/HR)	SCALAR MEAN WIND SPEED (KNOTS)	PREV WIND (DIR)	MAX WIND (KTS)	MAX WIND (DA/HR)	MEAN PRESS (MB)
DUCN7	36.2N	075.8W	741	24.1					9.3	SE	28.6	15/14	1015.6
FBIS1	32.7N	079.9W	742	27.3					9.3	SW	21.8	22/23	1015.2
FFIA2	57.3N	133.6W	742	12.5					6.2	W	18.9	19/23	1015.6
FPSN7	33.5N	077.6W	743	26.3		1.1	2.1	31/07	12.6	SW	35.1	23/01	1015.3
FWYF1	25.6N	080.1W	743	28.5	29.7				9.0	SE	36.0	17/22	1016.1
GDIL1	29.3N	089.9W	743	28.9	30.2				8.0	W	29.4	23/02	1016.2
GLLN6	43.9N	076.4W	740	19.4					9.1	W	27.4	18/18	1015.0
IOSN3	43.0N	070.6W	693	18.3					10.9	S	25.6	16/07	1013.5
KTNF1	29.8N	083.6W	744	27.3 27.8	20.2				8.4	SW E	22.5	21/20 30/12	1014.9
LKWF1 LONF1	26.6N 24.8N	080.0W 080.9W	173 741	27.8	29.3 31.4				8.3 6.7	SE	20.6 17.4	26/12	1016.3 1016.5
MDRM1	44.0N	068.1W	742	14.5	51.4				12.0	SW	33.2	16/17	1010.5
MISM1	43.8N	068.8W	742	15.1					11.7	SW	39.3	16/20	1014.1
MLRF1	25.0N	080.4W	742	28.5	29.8				7.3	SW	30.4	18/22	1016.1
MRKA2	61.1N	146.7W	1472	10.8					6.8	NE	19.6	08/00	1015.0
NWPO3	44.6N	124.1W	738	11.8					7.1	Ν	24.3	12/03	1019.1
PILA2	59.7N	149.5W	1476	11.9					6.9	Ν	25.1	22/03	1013.4
PILM4	48.2N	088.4W	742	14.1					10.2	W	34.6	17/13	1016.2
POTA2	61.1N	146.7W	1468	11.1					6.5	Ν	18.8	22/08	1014.4
PTAC1	39.0N	123.7W	742	11.9					10.7	Ν	20.9	02/10	1016.3
PTAT2	27.8N	097.1W	742	27.3	29.3				11.0	SE	19.6	03/00	1014.4
PTGC1	34.6N	120.6W	738	13.1	20.1				17.8	N	29.2	20/09	1015.7
SANF1	24.4N	081.9W	743	28.6	30.1				6.3	SE	25.3	01/23	1015.6
SAUF1	29.8N	081.3W	739	27.0	25.7				8.3	SW	21.8	15/20	1015.6
SBIO1 SISW1	41.6N 48.3N	082.8W 122.8W	743 740	21.7 12.8					7.9 9.8	NE W	27.3 29.0	09/22 31/23	1014.4 1017.8
SMKF1	24.6N	081.1W	740	28.8	31.1				7.5	SE	25.0	28/09	1017.3
SPGF1	26.7N	079.0W	576	27.7	51.1				8.2	SW	27.5	16/09	1017.5
SRST2	29.7N	094.0W	736	28.4					10.7	S	27.5	23/21	1015.5
STDM4	47.2N	087.2W	739	15.1					12.9	NW	29.0	17/16	1015.2
SUPN6	44.5N	075.8W	743	19.4	19.8								
Augus	st 2000												
41001	34.8N	072.8W	202	25.4	26.6	1.5	3.3	30/13	11.6	SE	27.2	25/07	1016.4
41002	32.3N	075.2W	743	26.6	27.6	1.3	2.5	30/07	9.4	SW	24.3	05/15	1017.3
41004	32.5N	079.1W	743	27.0	28.1	1.1	2.3	25/02	10.8	SW	28.4	11/20	1017.0
41008	31.4N		742	27.2	28.2	0.9	2.2		10 6	C			
		080.9W						30/08	10.6	S	25.1	30/08	1017.3
41009	28.5N	080.2W	1436	27.7	28.8	0.9	1.9	23/06	9.1	SE	25.8	12/18	1016.9
41010	28.5N 28.9N	080.2W 078.5W	1436 1486	27.7 27.9	28.8 28.8	0.9 1.3	1.9 2.8	23/06 24/15	9.1 10.0	SE SE	25.8 34.2	12/18 12/20	1016.9 1017.4
41010 42001	28.5N 28.9N 25.9N	080.2W 078.5W 089.7W	1436 1486 735	27.7 27.9 28.8	28.8 28.8 29.9	0.9 1.3 0.7	1.9 2.8 1.8	23/06 24/15 14/18	9.1 10.0 9.3	SE SE E	25.8 34.2 24.9	12/18 12/20 30/20	1016.9 1017.4 1016.5
41010 42001 42002	28.5N 28.9N 25.9N 25.9N	080.2W 078.5W 089.7W 093.6W	1436 1486 735 742	27.7 27.9 28.8 28.9	28.8 28.8 29.9 29.9	0.9 1.3 0.7 0.9	1.9 2.8 1.8 2.4	23/06 24/15 14/18 14/08	9.1 10.0 9.3 10.1	SE SE E E	25.8 34.2 24.9 24.7	12/18 12/20 30/20 14/11	1016.9 1017.4 1016.5 1015.9
41010 42001 42002 42003	28.5N 28.9N 25.9N 25.9N 25.9N	080.2W 078.5W 089.7W 093.6W 085.9W	1436 1486 735 742 743	27.7 27.9 28.8 28.9 28.7	28.8 28.8 29.9 29.9 29.4	0.9 1.3 0.7 0.9 0.7	1.9 2.8 1.8 2.4 1.7	23/06 24/15 14/18 14/08 08/17	9.1 10.0 9.3 10.1 8.2	SE SE E E E	25.8 34.2 24.9 24.7 20.8	12/18 12/20 30/20 14/11 12/23	1016.9 1017.4 1016.5 1015.9 1016.4
41010 42001 42002 42003 42007	28.5N 28.9N 25.9N 25.9N 25.9N 30.1N	080.2W 078.5W 089.7W 093.6W 085.9W 088.8W	1436 1486 735 742 743 734	27.7 27.9 28.8 28.9 28.7 29.0	28.8 28.8 29.9 29.9 29.4 30.0	0.9 1.3 0.7 0.9 0.7 0.4	1.9 2.8 1.8 2.4 1.7 0.9	23/06 24/15 14/18 14/08 08/17 08/07	9.1 10.0 9.3 10.1 8.2 8.2	SE SE E E SW	25.8 34.2 24.9 24.7 20.8 23.5	12/18 12/20 30/20 14/11 12/23 11/06	1016.9 1017.4 1016.5 1015.9 1016.4 1016.8
41010 42001 42002 42003 42007 42019	28.5N 28.9N 25.9N 25.9N 25.9N 30.1N 27.9N	080.2W 078.5W 089.7W 093.6W 085.9W 088.8W 095.4W	1436 1486 735 742 743 734 734 744	27.7 27.9 28.8 28.9 28.7 29.0 28.6	28.8 29.9 29.9 29.4 30.0 29.0	0.9 1.3 0.7 0.9 0.7 0.4 0.8	1.9 2.8 1.8 2.4 1.7 0.9 2.6	23/06 24/15 14/18 14/08 08/17 08/07 15/14	9.1 10.0 9.3 10.1 8.2 8.2 8.2	SE SE E E SW SE	25.8 34.2 24.9 24.7 20.8 23.5 20.2	12/18 12/20 30/20 14/11 12/23 11/06 14/20	1016.9 1017.4 1016.5 1015.9 1016.4 1016.8 1016.2
41010 42001 42002 42003 42007	28.5N 28.9N 25.9N 25.9N 25.9N 30.1N	080.2W 078.5W 089.7W 093.6W 085.9W 088.8W	1436 1486 735 742 743 734	27.7 27.9 28.8 28.9 28.7 29.0	28.8 28.8 29.9 29.9 29.4 30.0	0.9 1.3 0.7 0.9 0.7 0.4	1.9 2.8 1.8 2.4 1.7 0.9	23/06 24/15 14/18 14/08 08/17 08/07	9.1 10.0 9.3 10.1 8.2 8.2	SE SE E E SW	25.8 34.2 24.9 24.7 20.8 23.5	12/18 12/20 30/20 14/11 12/23 11/06	1016.9 1017.4 1016.5 1015.9 1016.4 1016.8
41010 42001 42002 42003 42007 42019 42020	28.5N 28.9N 25.9N 25.9N 25.9N 30.1N 27.9N 26.9N	080.2W 078.5W 089.7W 093.6W 085.9W 088.8W 095.4W 096.7W	1436 1486 735 742 743 734 734 744 743	27.7 27.9 28.8 28.9 28.7 29.0 28.6 28.3	28.8 28.8 29.9 29.9 29.4 30.0 29.0 28.7	0.9 1.3 0.7 0.9 0.7 0.4 0.8 0.9	1.9 2.8 1.8 2.4 1.7 0.9 2.6 3.3	23/06 24/15 14/18 14/08 08/17 08/07 15/14 15/10	9.1 10.0 9.3 10.1 8.2 8.2 8.2 9.3	SE SE E E SW SE SE	25.8 34.2 24.9 24.7 20.8 23.5 20.2 20.6	12/18 12/20 30/20 14/11 12/23 11/06 14/20 15/13	1016.9 1017.4 1016.5 1015.9 1016.4 1016.8 1016.2 1015.9
41010 42001 42002 42003 42007 42019 42020 42035 42035 42036 42039	28.5N 28.9N 25.9N 25.9N 30.1N 27.9N 26.9N 29.2N 28.5N 28.8N	080.2W 078.5W 089.7W 093.6W 085.9W 088.8W 095.4W 096.7W 094.4W 084.5W 086.0W	1436 1486 735 742 743 734 744 743 744 720 743	27.7 27.9 28.8 28.9 28.7 29.0 28.6 28.3 28.7 28.6 28.7	28.8 28.8 29.9 29.4 30.0 29.0 28.7 29.9 29.8 29.9 29.8	$\begin{array}{c} 0.9 \\ 1.3 \\ 0.7 \\ 0.9 \\ 0.7 \\ 0.4 \\ 0.8 \\ 0.9 \\ 0.6 \\ 0.6 \\ 0.6 \\ 0.6 \end{array}$	$ 1.9 \\ 2.8 \\ 1.8 \\ 2.4 \\ 1.7 \\ 0.9 \\ 2.6 \\ 3.3 \\ 1.6 \\ 1.3 \\ 1.5 \\ $	23/06 24/15 14/18 14/08 08/17 08/07 15/14 15/10 15/06 29/18 13/05	$\begin{array}{c} 9.1 \\ 10.0 \\ 9.3 \\ 10.1 \\ 8.2 \\ 8.2 \\ 9.3 \\ 8.2 \\ 7.5 \\ 7.5 \end{array}$	SE SE E SW SE SE S W E	25.8 34.2 24.9 24.7 20.8 23.5 20.2 20.6 16.5 20.4 20.2	12/18 12/20 30/20 14/11 12/23 11/06 14/20 15/13 15/08 12/13 01/14	1016.9 1017.4 1016.5 1015.9 1016.4 1016.8 1016.2 1015.9 1017.0 1016.2 1017.3
41010 42001 42002 42003 42007 42019 42020 42035 42035 42036 42039 42040	28.5N 28.9N 25.9N 25.9N 25.9N 25.9N 30.1N 27.9N 26.9N 29.2N 28.5N 28.8N 29.2N	080.2W 078.5W 093.6W 093.6W 085.9W 095.4W 096.7W 094.4W 084.5W 086.0W 088.2W	1436 1486 735 742 743 734 744 744 743 744 720 743 725	27.7 27.9 28.8 28.9 28.7 29.0 28.6 28.3 28.7 28.6 28.7 28.6 28.7 28.8	28.8 28.8 29.9 29.4 30.0 29.0 28.7 29.9 29.8 29.9 30.2	$\begin{array}{c} 0.9\\ 1.3\\ 0.7\\ 0.9\\ 0.7\\ 0.4\\ 0.8\\ 0.9\\ 0.6\\ 0.6\\ 0.6\\ 0.6\\ 0.5\end{array}$	$ 1.9 \\ 2.8 \\ 1.8 \\ 2.4 \\ 1.7 \\ 0.9 \\ 2.6 \\ 3.3 \\ 1.6 \\ 1.3 \\ 1.5 \\ 1.3 \\ 1.5 \\ 1.3 $	23/06 24/15 14/18 14/08 08/17 08/07 15/14 15/10 15/06 29/18 13/05 22/21	$\begin{array}{c} 9.1 \\ 10.0 \\ 9.3 \\ 10.1 \\ 8.2 \\ 8.2 \\ 8.2 \\ 9.3 \\ 8.2 \\ 7.5 \\ 7.5 \\ 7.5 \end{array}$	SE SE E SW SE SE S W E SW	25.8 34.2 24.9 24.7 20.8 23.5 20.2 20.6 16.5 20.4 20.2 23.1	12/18 12/20 30/20 14/11 12/23 11/06 14/20 15/13 15/08 12/13 01/14 20/13	1016.9 1017.4 1016.5 1015.9 1016.4 1016.8 1016.2 1015.9 1017.0 1016.2 1017.3 1016.1
41010 42001 42002 42003 42007 42019 42020 42035 42035 42036 42036 42039 42040 42041	28.5N 28.9N 25.9N 25.9N 25.9N 30.1N 27.9N 26.9N 29.2N 28.5N 28.8N 29.2N 27.2N	080.2W 078.5W 089.7W 093.6W 088.8W 095.4W 096.7W 094.4W 084.5W 086.0W 088.2W 090.4W	1436 1486 735 742 743 734 744 743 744 743 744 720 743 725 744	27.7 27.9 28.8 28.9 28.7 29.0 28.6 28.3 28.7 28.6 28.7 28.8 28.7	28.8 28.8 29.9 29.9 29.4 30.0 29.0 28.7 29.9 29.8 29.9 30.2 29.8	$\begin{array}{c} 0.9\\ 1.3\\ 0.7\\ 0.9\\ 0.7\\ 0.4\\ 0.8\\ 0.9\\ 0.6\\ 0.6\\ 0.6\\ 0.5\\ 0.7\end{array}$	$ 1.9 \\ 2.8 \\ 1.8 \\ 2.4 \\ 1.7 \\ 0.9 \\ 2.6 \\ 3.3 \\ 1.6 \\ 1.3 \\ 1.5 \\ 1.5 \\ 1.3 \\ 1.5 \\ 1.3 \\ 1.5 \\ 1.3 \\ 1.5 \\ $	23/06 24/15 14/18 14/08 08/17 08/07 15/14 15/10 15/06 29/18 13/05 22/21 08/12	$\begin{array}{c} 9.1 \\ 10.0 \\ 9.3 \\ 10.1 \\ 8.2 \\ 8.2 \\ 8.2 \\ 9.3 \\ 8.2 \\ 7.5 \\ 7.5 \\ 7.5 \\ 7.5 \\ 7.5 \\ 7.1 \end{array}$	SE SE E SW SE SE S W E SW E	25.8 34.2 24.9 24.7 20.8 23.5 20.2 20.6 16.5 20.4 20.2 23.1 22.2	12/18 12/20 30/20 14/11 12/23 11/06 14/20 15/13 15/08 12/13 01/14 20/13 20/19	1016.9 1017.4 1016.5 1015.9 1016.4 1016.8 1016.2 1015.9 1017.0 1016.2 1017.3 1016.1
41010 42001 42002 42003 42007 42019 42019 42020 42035 42036 42039 42040 42041 42041	28.5N 28.9N 25.9N 25.9N 30.1N 27.9N 26.9N 29.2N 28.5N 28.8N 29.2N 27.2N 42.9N	080.2W 078.5W 089.7W 093.6W 085.9W 088.8W 096.7W 094.4W 084.5W 086.0W 088.2W 090.4W 090.4W	1436 1486 735 742 743 734 744 743 744 720 743 725 744 743	27.7 27.9 28.8 28.9 28.7 29.0 28.6 28.3 28.7 28.6 28.7 28.8 28.7 18.5	28.8 28.8 29.9 29.9 30.0 28.7 29.9 29.8 29.9 30.2 29.8 18.2	$\begin{array}{c} 0.9\\ 1.3\\ 0.7\\ 0.9\\ 0.7\\ 0.4\\ 0.8\\ 0.9\\ 0.6\\ 0.6\\ 0.6\\ 0.6\\ 0.5\\ 0.7\\ 1.0\\ \end{array}$	$ 1.9 \\ 2.8 \\ 1.8 \\ 2.4 \\ 1.7 \\ 0.9 \\ 2.6 \\ 3.3 \\ 1.6 \\ 1.3 \\ 1.5 \\ 1.3 \\ 1.5 \\ 2.3 \\ $	23/06 24/15 14/18 14/08 08/17 08/07 15/14 15/10 15/06 29/18 13/05 22/21 08/12 12/15	$\begin{array}{c} 9.1 \\ 10.0 \\ 9.3 \\ 10.1 \\ 8.2 \\ 8.2 \\ 9.3 \\ 8.2 \\ 7.5 \\ 7.5 \\ 7.5 \\ 7.5 \\ 7.1 \\ 9.5 \end{array}$	SE SE E SW SE SE SE SW E SW E SW	$\begin{array}{c} 25.8\\ 34.2\\ 24.9\\ 24.7\\ 20.8\\ 23.5\\ 20.2\\ 20.6\\ 16.5\\ 20.4\\ 20.2\\ 23.1\\ 22.2\\ 23.9\end{array}$	12/18 12/20 30/20 14/11 12/23 11/06 14/20 15/13 15/08 12/13 01/14 20/13 20/19 24/05	1016.9 1017.4 1016.5 1015.9 1016.4 1016.8 1016.2 1015.9 1017.0 1016.2 1017.3 1016.1 1016.1
41010 42001 42002 42003 42007 42019 42019 42020 42035 42036 42039 42040 42041 44005 44007	28.5N 28.9N 25.9N 25.9N 25.9N 30.1N 27.9N 26.9N 29.2N 28.5N 28.8N 29.2N 27.2N 42.9N 43.5N	080.2W 078.5W 093.6W 093.6W 085.9W 095.4W 096.7W 094.4W 084.5W 086.0W 088.2W 090.4W 090.4W 090.4W	1436 1486 735 742 743 734 744 743 744 720 743 725 744 743 741	27.7 27.9 28.8 28.9 28.7 29.0 28.6 28.3 28.7 28.6 28.7 28.6 28.7 28.8 28.7 18.5 17.4	28.8 28.8 29.9 29.9 29.4 30.0 29.0 29.7 29.9 29.8 29.9 30.2 29.8 18.2 16.5	$\begin{array}{c} 0.9\\ 1.3\\ 0.7\\ 0.9\\ 0.7\\ 0.4\\ 0.8\\ 0.9\\ 0.6\\ 0.6\\ 0.6\\ 0.6\\ 0.6\\ 0.5\\ 0.7\\ 1.0\\ 0.7\end{array}$	$1.9 \\ 2.8 \\ 1.8 \\ 2.4 \\ 1.7 \\ 0.9 \\ 2.6 \\ 3.3 \\ 1.6 \\ 1.3 \\ 1.5 \\ 1.3 \\ 1.5 \\ 2.3 \\ 2.1 \\ 1.5 \\ 2.3 \\ 2.1 \\ 1.5 \\ 2.3 \\ 2.1 \\ 1.5 \\ 1.5 \\ 2.3 \\ 2.1 \\ 1.5 $	23/06 24/15 14/18 14/08 08/17 08/07 15/14 15/10 15/06 29/18 13/05 22/21 08/12 12/15 24/03	$\begin{array}{c} 9.1\\ 10.0\\ 9.3\\ 10.1\\ 8.2\\ 8.2\\ 9.3\\ 8.2\\ 7.5\\ 7.5\\ 7.5\\ 7.5\\ 7.5\\ 7.1\\ 9.5\\ 7.2\end{array}$	SE SE E SW SE SE S W E SW E SW SW SW S	$\begin{array}{c} 25.8\\ 34.2\\ 24.9\\ 24.7\\ 20.8\\ 23.5\\ 20.2\\ 20.6\\ 16.5\\ 20.4\\ 20.2\\ 23.1\\ 22.2\\ 23.9\\ 23.7\end{array}$	12/18 12/20 30/20 14/11 12/23 11/06 14/20 15/13 15/08 12/13 01/14 20/13 20/19 24/05 24/02	1016.9 1017.4 1016.5 1015.9 1016.4 1016.8 1016.2 1015.9 1017.0 1016.2 1017.3 1016.1 1016.1 1015.6 1015.0
41010 42001 42002 42003 42007 42019 42020 42035 42035 42036 42039 42040 42041 44005 44007 44008	28.5N 28.9N 25.9N 25.9N 25.9N 30.1N 27.9N 26.9N 29.2N 28.5N 29.2N 27.2N 42.9N 43.5N	080.2W 078.5W 089.7W 093.6W 085.9W 088.8W 095.4W 096.7W 094.4W 086.0W 088.2W 090.4W 068.9W 070.1W 069.4W	1436 1486 735 742 743 734 744 743 744 720 743 725 744 743 741 743	27.7 27.9 28.8 28.9 28.7 29.0 28.6 28.3 28.7 28.6 28.7 28.8 28.7 18.5 17.4 19.1	28.8 28.8 29.9 29.9 29.0 29.0 29.0 28.7 29.9 30.2 29.8 18.2 16.5 18.2	$\begin{array}{c} 0.9\\ 1.3\\ 0.7\\ 0.9\\ 0.7\\ 0.4\\ 0.8\\ 0.9\\ 0.6\\ 0.6\\ 0.6\\ 0.5\\ 0.7\\ 1.0\\ 0.7\\ 1.2\\ \end{array}$	$1.9 \\ 2.8 \\ 1.8 \\ 2.4 \\ 1.7 \\ 0.9 \\ 2.6 \\ 3.3 \\ 1.6 \\ 1.3 \\ 1.5 \\ 1.3 \\ 1.5 \\ 2.3 \\ 2.1 \\ 2.6 \\ 1.5 \\ 2.1 \\ 2.6 \\ 1.5 \\ 1.5 \\ 2.1 \\ 2.6 \\ 1.5 \\ 1.5 \\ 1.5 \\ 1.5 \\ 1.5 \\ 2.1 \\ 2.6 \\ 1.5 $	23/06 24/15 14/18 14/08 08/17 08/07 15/14 15/10 15/06 29/18 13/05 22/21 08/12 12/15 24/03 12/16	$\begin{array}{c} 9.1 \\ 10.0 \\ 9.3 \\ 10.1 \\ 8.2 \\ 8.2 \\ 9.3 \\ 8.2 \\ 7.5 \\ 7.5 \\ 7.5 \\ 7.5 \\ 7.5 \\ 7.1 \\ 9.5 \\ 7.2 \\ 8.5 \end{array}$	SE SE E SW SE SW E SW E SW S S S S S S S	25.8 34.2 24.9 24.7 20.8 23.5 20.2 20.6 16.5 20.4 20.2 23.1 22.2 23.9 23.7 21.4	12/18 12/20 30/20 14/11 12/23 11/06 14/20 15/13 15/08 12/13 01/14 20/13 20/19 24/05 24/02 12/16	1016.9 1017.4 1016.5 1015.9 1016.4 1016.2 1015.9 1017.0 1016.2 1017.3 1016.1 1016.1 1016.1 1015.0 1015.0
41010 42001 42002 42003 42007 42019 42020 42035 42035 42036 42039 42040 42040 42041 44005 44007 44008	28.5N 28.9N 25.9N 25.9N 25.9N 30.1N 27.9N 28.5N 28.5N 29.2N 27.2N 42.9N 43.5N 40.5N 38.5N	080.2W 078.5W 089.7W 093.6W 085.9W 088.8W 095.4W 096.7W 094.4W 084.5W 086.0W 088.2W 090.4W 068.9W 070.1W 069.4W 074.7W	1436 1486 735 742 743 734 744 743 744 720 743 725 744 743 741 743 734	27.7 27.9 28.8 28.9 28.7 29.0 28.6 28.3 28.7 28.6 28.7 28.8 28.7 18.5 17.4 19.1 22.8	28.8 28.8 29.9 29.9 29.4 30.0 29.9 29.8 29.9 30.2 29.8 18.2 16.5 18.2 23.1	$\begin{array}{c} 0.9\\ 1.3\\ 0.7\\ 0.9\\ 0.7\\ 0.4\\ 0.8\\ 0.9\\ 0.6\\ 0.6\\ 0.6\\ 0.5\\ 0.7\\ 1.0\\ 0.7\\ 1.2\\ 1.1\\ \end{array}$	$1.9 \\ 2.8 \\ 1.8 \\ 2.4 \\ 1.7 \\ 0.9 \\ 2.6 \\ 3.3 \\ 1.6 \\ 1.3 \\ 1.5 \\ 1.3 \\ 1.5 \\ 2.3 \\ 2.1 \\ 2.6 \\ 3.1 $	23/06 24/15 14/18 14/08 08/17 08/07 15/14 15/10 15/06 29/18 13/05 22/21 08/12 12/15 24/03 12/16 13/15	$\begin{array}{c} 9.1 \\ 10.0 \\ 9.3 \\ 10.1 \\ 8.2 \\ 8.2 \\ 9.3 \\ 8.2 \\ 7.5 \\ 7.5 \\ 7.5 \\ 7.5 \\ 7.5 \\ 7.1 \\ 9.5 \\ 7.2 \\ 8.5 \\ 10.8 \end{array}$	SE SE E E SW SE SE SW E SW E SW S SW	$\begin{array}{c} 25.8\\ 34.2\\ 24.9\\ 24.7\\ 20.8\\ 23.5\\ 20.2\\ 20.6\\ 16.5\\ 20.4\\ 20.2\\ 23.1\\ 22.2\\ 23.9\\ 23.7\\ 21.4\\ 26.4\end{array}$	12/18 12/20 30/20 14/11 12/23 11/06 14/20 15/13 15/08 12/13 20/19 24/05 24/02 12/16 13/20	1016.9 1017.4 1016.5 1015.9 1016.4 1016.2 1015.9 1017.0 1016.2 1017.3 1016.1 1016.1 1016.1 1015.6 1015.0 1016.4 1016.3
41010 42001 42002 42003 42007 42019 42020 42035 42035 42036 42039 42040 42041 44005 44007 44009 44011	28.5N 28.9N 25.9N 25.9N 25.9N 30.1N 27.9N 26.9N 29.2N 28.5N 28.8N 29.2N 27.2N 42.9N 43.5N 40.5N 38.5N 41.1N	080.2W 078.5W 089.7W 093.6W 085.9W 088.8W 096.7W 094.4W 084.5W 086.0W 088.2W 090.4W 068.9W 070.1W 069.4W 074.7W 066.6W	1436 1486 735 742 743 734 744 743 744 720 743 725 744 743 741 743 741 743 741	27.7 27.9 28.8 28.9 28.7 29.0 28.6 28.3 28.7 28.6 28.7 28.6 28.7 18.5 17.4 19.1 22.8 18.5	28.8 28.8 29.9 29.9 29.4 30.0 29.0 29.9 29.8 29.9 30.2 29.8 18.2 16.5 18.2 23.1 17.0	$\begin{array}{c} 0.9\\ 1.3\\ 0.7\\ 0.9\\ 0.7\\ 0.4\\ 0.8\\ 0.9\\ 0.6\\ 0.6\\ 0.6\\ 0.6\\ 0.5\\ 0.7\\ 1.0\\ 0.7\\ 1.2\\ 1.1\\ 1.3\\ \end{array}$	$1.9 \\ 2.8 \\ 1.8 \\ 2.4 \\ 1.7 \\ 0.9 \\ 2.6 \\ 3.3 \\ 1.6 \\ 1.3 \\ 1.5 \\ 1.3 \\ 1.5 \\ 2.3 \\ 2.1 \\ 2.6 \\ 3.1 \\ 3.3 \\ 1.5 \\ 3.1 \\ 3.3 \\ 1.5 $	23/06 24/15 14/18 14/08 08/17 08/07 15/10 15/10 15/06 29/18 13/05 22/21 08/12 12/15 24/03 12/15 12/15	$\begin{array}{c} 9.1\\ 10.0\\ 9.3\\ 10.1\\ 8.2\\ 8.2\\ 9.3\\ 8.2\\ 7.5\\ 7.5\\ 7.5\\ 7.5\\ 7.5\\ 7.1\\ 9.5\\ 7.2\\ 8.5\\ 10.8\\ 8.5\end{array}$	SE SE E E SW SE SW E SW E SW S SW SW	$\begin{array}{c} 25.8\\ 34.2\\ 24.9\\ 24.7\\ 20.8\\ 23.5\\ 20.2\\ 20.6\\ 16.5\\ 20.4\\ 20.2\\ 23.1\\ 22.2\\ 23.9\\ 23.7\\ 21.4\\ 26.4\\ 23.9\end{array}$	12/18 12/20 30/20 14/11 12/23 11/06 14/20 15/13 15/08 12/13 01/14 20/13 20/19 24/05 24/02 12/16 13/20 04/09	1016.9 1017.4 1016.5 1015.9 1016.4 1016.8 1016.2 1017.0 1016.2 1017.0 1016.1 1016.1 1016.1 1015.6 1015.0 1016.4 1016.3 1017.2
41010 42001 42002 42003 42007 42019 42020 42035 42036 42036 42039 42040 42041 44005 44007 44008 44009 44011 44011	28.5N 28.9N 25.9N 25.9N 25.9N 20.1N 27.9N 26.9N 29.2N 28.5N 28.8N 29.2N 27.2N 43.5N 40.5N 38.5N 41.1N 42.4N	080.2W 078.5W 089.7W 093.6W 085.9W 085.9W 095.4W 096.7W 094.4W 086.0W 088.2W 090.4W 068.9W 070.1W 069.4W 070.1W 066.6W 070.7W	1436 1486 735 742 743 744 744 743 744 743 744 743 725 744 743 741 743 741 743 742 743	27.7 27.9 28.8 28.9 28.7 29.0 28.6 28.3 28.7 28.6 28.7 28.8 28.7 18.5 17.4 19.1 22.8 18.5 18.9	28.8 28.8 29.9 29.4 30.0 29.0 29.8 29.9 30.2 29.8 18.2 29.8 18.5 18.2 23.1 17.0 18.5	$\begin{array}{c} 0.9\\ 1.3\\ 0.7\\ 0.9\\ 0.7\\ 0.4\\ 0.8\\ 0.9\\ 0.6\\ 0.6\\ 0.6\\ 0.6\\ 0.5\\ 0.7\\ 1.0\\ 0.7\\ 1.2\\ 1.1\\ 1.3\\ 0.6\\ \end{array}$	$1.9 \\ 2.8 \\ 1.8 \\ 2.4 \\ 1.7 \\ 0.9 \\ 2.6 \\ 3.3 \\ 1.6 \\ 1.3 \\ 1.5 \\ 1.3 \\ 1.5 \\ 2.3 \\ 2.1 \\ 2.6 \\ 3.1 \\ 3.3 \\ 2.1 \\ 3.3 \\ 2.1 \\ 3.3 \\ 2.1 \\ 3.3 \\ 2.1 \\ 3.3 $	23/06 24/15 14/18 14/08 08/17 08/07 15/14 15/10 15/06 29/18 13/05 22/21 08/12 12/15 24/03 12/16 13/15 12/15 12/15	$\begin{array}{c} 9.1\\ 10.0\\ 9.3\\ 10.1\\ 8.2\\ 8.2\\ 9.3\\ 8.2\\ 7.5\\ 7.5\\ 7.5\\ 7.5\\ 7.5\\ 7.5\\ 7.2\\ 8.5\\ 10.8\\ 8.5\\ 8.6\end{array}$	SE SE E E SW SE SE SW E SW SW SW SW S S SW S S	$\begin{array}{c} 25.8\\ 34.2\\ 24.9\\ 24.7\\ 20.8\\ 23.5\\ 20.2\\ 20.6\\ 16.5\\ 20.4\\ 20.2\\ 23.1\\ 22.2\\ 23.9\\ 23.7\\ 21.4\\ 26.4\\ 23.9\\ 21.2\\ \end{array}$	12/18 12/20 30/20 14/11 12/23 11/06 14/20 15/13 15/08 12/13 01/14 20/13 20/19 24/02 12/16 13/20 04/09 24/02	1016.9 1017.4 1016.5 1015.9 1016.4 1016.8 1016.2 1017.9 1017.0 1016.2 1017.3 1016.1 1016.1 1015.6 1015.0 1016.4 1016.3 1017.2 1015.7
41010 42001 42002 42003 42007 42019 42020 42035 42035 42036 42039 42040 42041 44005 44007 44009 44011	28.5N 28.9N 25.9N 25.9N 25.9N 30.1N 27.9N 26.9N 29.2N 28.5N 28.8N 29.2N 27.2N 42.9N 43.5N 40.5N 38.5N 41.1N	080.2W 078.5W 089.7W 093.6W 085.9W 088.8W 096.7W 094.4W 084.5W 086.0W 088.2W 090.4W 068.9W 070.1W 069.4W 074.7W 066.6W	1436 1486 735 742 743 734 744 743 744 720 743 725 744 743 741 743 741 743 741	27.7 27.9 28.8 28.9 28.7 29.0 28.6 28.3 28.7 28.6 28.7 28.6 28.7 18.5 17.4 19.1 22.8 18.5	28.8 28.8 29.9 29.9 29.4 30.0 29.0 29.9 29.8 29.9 30.2 29.8 18.2 16.5 18.2 23.1 17.0	$\begin{array}{c} 0.9\\ 1.3\\ 0.7\\ 0.9\\ 0.7\\ 0.4\\ 0.8\\ 0.9\\ 0.6\\ 0.6\\ 0.6\\ 0.6\\ 0.5\\ 0.7\\ 1.0\\ 0.7\\ 1.2\\ 1.1\\ 1.3\\ 0.6\\ 1.1 \end{array}$	$1.9 \\ 2.8 \\ 1.8 \\ 2.4 \\ 1.7 \\ 0.9 \\ 2.6 \\ 3.3 \\ 1.6 \\ 1.3 \\ 1.5 \\ 1.3 \\ 1.5 \\ 2.3 \\ 2.1 \\ 2.6 \\ 3.1 \\ 3.3 \\ 2.1 \\ 3.1 $	23/06 24/15 14/18 14/08 08/17 08/07 15/14 15/10 15/06 29/18 13/05 22/21 08/12 12/15 24/03 12/16 13/15 12/15 14/15 31/02	$\begin{array}{c} 9.1\\ 10.0\\ 9.3\\ 10.1\\ 8.2\\ 8.2\\ 9.3\\ 8.2\\ 7.5\\ 7.5\\ 7.5\\ 7.5\\ 7.5\\ 7.1\\ 9.5\\ 7.2\\ 8.5\\ 10.8\\ 8.5\end{array}$	SE SE E E SW SE SW E SW E SW S SW SW	$\begin{array}{c} 25.8\\ 34.2\\ 24.9\\ 24.7\\ 20.8\\ 23.5\\ 20.2\\ 20.6\\ 16.5\\ 20.4\\ 20.2\\ 23.1\\ 22.2\\ 23.9\\ 23.7\\ 21.4\\ 26.4\\ 23.9\end{array}$	12/18 12/20 30/20 14/11 12/23 11/06 14/20 15/13 15/08 12/13 01/14 20/13 20/19 24/05 24/02 12/16 13/20 04/09	1016.9 1017.4 1016.5 1015.9 1016.4 1016.8 1016.2 1017.0 1016.2 1017.0 1016.1 1016.1 1016.1 1015.6 1015.0 1016.4 1016.3 1017.2
41010 42001 42002 42003 42007 42019 42019 42020 42035 42036 42039 42034 42040 42041 44005 44009 44001 44011 44014	28.5N 28.9N 25.9N 25.9N 25.9N 26.9N 29.2N 28.5N 29.2N 27.2N 42.9N 42.9N 40.5N 38.5N 40.1N 38.5N 41.1N 42.4N 36.6N	080.2W 078.5W 089.7W 093.6W 085.9W 088.8W 095.4W 096.7W 094.4W 086.0W 088.2W 090.4W 068.9W 070.1W 066.4W 074.7W 066.6W 070.7W	1436 1486 735 742 743 734 744 743 744 720 743 725 744 743 741 743 734 742 743 734	27.7 27.9 28.8 28.9 28.7 29.0 28.6 28.3 28.7 28.6 28.7 28.8 28.7 18.5 17.4 19.1 22.8 18.5 18.9 23.7	28.8 28.8 29.9 29.4 30.0 29.9 29.4 30.0 29.9 29.9 30.2 29.8 18.2 16.5 5 18.2 23.1 17.0 18.5 23.8	$\begin{array}{c} 0.9\\ 1.3\\ 0.7\\ 0.9\\ 0.7\\ 0.4\\ 0.8\\ 0.9\\ 0.6\\ 0.6\\ 0.6\\ 0.6\\ 0.5\\ 0.7\\ 1.0\\ 0.7\\ 1.2\\ 1.1\\ 1.3\\ 0.6\\ \end{array}$	$1.9 \\ 2.8 \\ 1.8 \\ 2.4 \\ 1.7 \\ 0.9 \\ 2.6 \\ 3.3 \\ 1.6 \\ 1.3 \\ 1.5 \\ 1.3 \\ 1.5 \\ 2.3 \\ 2.1 \\ 2.6 \\ 3.1 \\ 3.3 \\ 2.1 \\ 3.3 \\ 2.1 \\ 3.3 \\ 2.1 \\ 3.3 \\ 2.1 \\ 3.3 $	23/06 24/15 14/18 14/08 08/17 08/07 15/14 15/10 15/06 29/18 13/05 22/21 08/12 12/15 24/03 12/16 13/15 12/15 12/15	$\begin{array}{c} 9.1\\ 10.0\\ 9.3\\ 10.1\\ 8.2\\ 8.2\\ 9.3\\ 8.2\\ 7.5\\ 7.5\\ 7.5\\ 7.5\\ 7.5\\ 7.5\\ 7.5\\ 7.5$	SE SE E SW SE SE SW E SW SW SW SW SW SW SW	$\begin{array}{c} 25.8\\ 34.2\\ 24.9\\ 24.7\\ 20.8\\ 23.5\\ 20.2\\ 20.6\\ 16.5\\ 20.4\\ 20.2\\ 23.1\\ 22.2\\ 23.9\\ 23.7\\ 21.4\\ 26.4\\ 23.9\\ 21.2\\ 29.5\\ \end{array}$	12/18 12/20 30/20 14/11 12/23 11/06 14/20 15/13 15/08 12/13 01/14 20/13 20/19 24/05 24/02 12/16 13/20 04/09 24/02 14/11	1016.9 1017.4 1016.5 1015.9 1016.4 1016.8 1016.2 1015.9 1017.0 1016.2 1017.3 1016.1 1016.1 1016.1 1015.0 1016.4 1016.3 1017.2 1015.7 1015.8
41010 42001 42002 42003 42007 42019 42020 42035 42036 42039 42040 42040 42041 44005 44007 44008 44009 44011 44013	28.5N 28.9N 25.9N 25.9N 30.1N 27.9N 26.9N 29.2N 28.5N 28.5N 28.8N 29.2N 27.2N 42.9N 43.5N 40.5N 38.5N 41.1N 42.4N 36.6N	080.2W 078.5W 089.7W 093.6W 085.9W 095.4W 096.7W 094.4W 084.5W 086.0W 088.2W 090.4W 068.9W 070.1W 068.9W 070.1W 066.6W 074.7W 066.6W 074.8W 073.2W	1436 1486 735 742 743 734 744 743 744 720 743 725 744 743 744 743 734 742 743 734 742 743	27.7 27.9 28.8 28.9 28.7 29.0 28.6 28.3 28.7 28.6 28.7 28.8 28.7 18.5 17.4 19.1 22.8 18.5 18.9 23.7 21.2	28.8 28.8 29.9 29.4 30.0 29.9 29.8 29.9 20.8 29.9 30.2 29.8 18.2 16.5 18.2 23.1 17.0 18.5 23.8 21.2	$\begin{array}{c} 0.9\\ 1.3\\ 0.7\\ 0.9\\ 0.7\\ 0.4\\ 0.8\\ 0.9\\ 0.6\\ 0.6\\ 0.6\\ 0.6\\ 0.5\\ 0.7\\ 1.0\\ 0.7\\ 1.2\\ 1.1\\ 1.3\\ 0.6\\ 1.1\\ 1.0\\ \end{array}$	$\begin{array}{c} 1.9\\ 2.8\\ 1.8\\ 2.4\\ 1.7\\ 0.9\\ 2.6\\ 3.3\\ 1.6\\ 1.3\\ 1.5\\ 1.3\\ 1.5\\ 2.3\\ 2.1\\ 2.6\\ 3.1\\ 3.3\\ 2.1\\ 3.1\\ 2.8 \end{array}$	23/06 24/15 14/18 14/08 08/17 08/07 15/14 15/10 15/06 29/18 13/05 22/21 08/12 12/15 24/03 12/16 13/15 12/15 14/15 31/02	$\begin{array}{c} 9.1\\ 10.0\\ 9.3\\ 10.1\\ 8.2\\ 8.2\\ 9.3\\ 8.2\\ 7.5\\ 7.5\\ 7.5\\ 7.5\\ 7.5\\ 7.5\\ 7.5\\ 7.5$	SE SE E SW SE SE SW E SW E SW SW SW SW SW SW S SW S SW S SW S SW	$\begin{array}{c} 25.8\\ 34.2\\ 24.9\\ 24.7\\ 20.8\\ 23.5\\ 20.2\\ 20.6\\ 16.5\\ 20.4\\ 20.2\\ 23.1\\ 22.2\\ 23.9\\ 23.7\\ 21.4\\ 26.4\\ 23.9\\ 21.2\\ 29.5\\ 24.3\\ \end{array}$	12/18 12/20 30/20 14/11 12/23 11/06 14/20 15/13 15/08 12/13 01/14 20/19 24/05 24/02 12/16 13/20 04/09 24/02 14/11 14/00	1016.9 1017.4 1016.5 1015.9 1016.4 1016.2 1015.9 1017.0 1016.2 1017.3 1016.1 1016.1 1016.1 1015.6 1015.0 1016.4 1016.3 1017.2 1015.7
41010 42001 42002 42003 42007 42019 42020 42035 42036 42035 42036 42039 42040 42041 44005 44007 44008 44009 44011 44013 44013 44013	28.5N 28.9N 25.9N 25.9N 25.9N 30.1N 27.9N 26.9N 29.2N 28.5N 28.5N 28.5N 42.9N 43.5N 42.9N 43.5N 41.1N 42.4N 38.5N 41.1N 42.4N 36.6N 40.3N 48.1N	080.2W 078.5W 089.7W 093.6W 085.9W 088.8W 095.4W 096.7W 094.4W 084.5W 086.0W 088.2W 090.4W 068.9W 070.1W 069.4W 070.1W 066.6W 070.7W 074.8W 073.2W 087.8W	1436 1486 735 742 743 734 744 743 744 743 744 743 744 743 744 743 744 743 744 743 734 742 743 744 742	27.7 27.9 28.8 28.9 28.7 29.0 28.6 28.3 28.7 28.6 28.7 28.6 28.7 18.5 17.4 19.1 22.8 18.5 18.9 23.7 21.2 16.0	28.8 28.8 29.9 29.4 30.0 29.0 29.9 29.8 29.9 30.2 29.8 18.2 16.5 18.2 23.1 17.0 18.5 23.8 21.2 2.5.5	$\begin{array}{c} 0.9\\ 1.3\\ 0.7\\ 0.9\\ 0.7\\ 0.4\\ 0.8\\ 0.9\\ 0.6\\ 0.6\\ 0.6\\ 0.6\\ 0.5\\ 0.7\\ 1.0\\ 0.7\\ 1.2\\ 1.1\\ 1.3\\ 0.6\\ 1.1\\ 1.0\\ 0.5\\ \end{array}$	$\begin{array}{c} 1.9\\ 2.8\\ 1.8\\ 2.4\\ 1.7\\ 0.9\\ 2.6\\ 3.3\\ 1.6\\ 1.3\\ 1.5\\ 1.3\\ 1.5\\ 2.3\\ 2.1\\ 2.6\\ 3.1\\ 3.3\\ 2.1\\ 3.3\\ 2.1\\ 3.1\\ 2.8\\ 2.1\\ \end{array}$	23/06 24/15 14/18 14/08 08/17 08/07 15/10 15/10 15/06 29/18 13/05 22/21 08/12 12/15 24/03 12/15 12/15 14/15 31/02 13/02 16/05	$\begin{array}{c} 9.1\\ 10.0\\ 9.3\\ 10.1\\ 8.2\\ 8.2\\ 9.3\\ 8.2\\ 7.5\\ 7.5\\ 7.5\\ 7.5\\ 7.5\\ 7.5\\ 7.5\\ 7.5$	SE SE E SW SE SW E SW E SW SW SW SW SW SW SSW S	$\begin{array}{c} 25.8\\ 34.2\\ 24.9\\ 24.7\\ 20.8\\ 23.5\\ 20.2\\ 20.6\\ 16.5\\ 20.4\\ 20.2\\ 23.1\\ 22.2\\ 23.9\\ 23.7\\ 21.4\\ 26.4\\ 23.9\\ 21.2\\ 29.5\\ 24.3\\ 26.8\end{array}$	12/18 12/20 30/20 14/11 12/23 11/06 14/20 15/13 15/08 12/13 01/14 20/13 20/19 24/05 24/02 12/16 13/20 04/09 24/02 14/11 14/00 16/01	1016.9 1017.4 1016.5 1015.9 1016.4 1016.8 1016.2 1015.9 1017.0 1016.2 1017.3 1016.1 1016.1 1016.4 1016.3 1017.2 1015.7 1015.8 1015.7 1015.1
41010 42001 42002 42003 42007 42019 42020 42035 42036 42039 42040 42040 44005 44007 44008 44009 44011 44013 44004 44014 44025 45001 45001 45002 45001 45001 45002 45003 45003 45004 45004 45004 45004 45005 45	28.5N 28.9N 25.9N 25.9N 25.9N 25.9N 26.9N 29.2N 28.5N 28.5N 28.8N 29.2N 27.2N 42.9N 43.5N 40.5N 38.5N 41.1N 40.3N 48.1N 45.3N 45.4N	080.2W 078.5W 089.7W 093.6W 095.4W 096.7W 094.4W 084.5W 086.0W 088.2W 090.4W 068.9W 070.1W 066.6W 074.7W 066.6W 074.7W 066.6W 074.8W 073.2W 087.8W 088.4W 088.4W 088.4W	1436 1486 735 742 743 734 744 743 744 743 744 743 744 743 744 743 734 742 744 741 742	27.7 27.9 28.8 28.9 28.7 29.0 28.6 28.3 28.7 28.6 28.7 28.8 28.7 18.5 17.4 19.1 22.8 18.5 18.9 23.7 21.2 16.0 19.2 17.9 15.6	28.8 28.8 29.9 29.4 30.0 29.9 29.8 29.9 29.8 18.2 29.9 30.2 29.8 18.2 23.1 17.0 18.5 23.8 21.2 15.5 19.8 21.2 15.5	$\begin{array}{c} 0.9\\ 1.3\\ 0.7\\ 0.9\\ 0.7\\ 0.4\\ 0.8\\ 0.9\\ 0.6\\ 0.6\\ 0.6\\ 0.6\\ 0.5\\ 0.7\\ 1.0\\ 0.7\\ 1.2\\ 1.1\\ 1.3\\ 0.6\\ 1.1\\ 1.0\\ 0.5\\ 0.5\\ 0.5\\ 0.5\\ 0.5\\ 0.5\\ 0.5\\ 0$	$1.9 \\ 2.8 \\ 1.8 \\ 2.4 \\ 1.7 \\ 0.9 \\ 2.6 \\ 3.3 \\ 1.6 \\ 1.3 \\ 1.5 \\ 1.3 \\ 1.5 \\ 2.3 \\ 2.1 \\ 2.6 \\ 3.1 \\ 3.3 \\ 2.1 \\ 3.1 \\ 2.8 \\ 2.1 \\ 2.2 \\ 2.2 \\ 2.6 \\ 3.1 \\ 3.1 \\ 2.8 \\ 2.1 \\ 2.2 \\ 2.2 \\ 2.6 \\ 3.1 $	23/06 24/15 14/18 14/08 08/17 08/07 15/14 15/10 15/06 29/18 13/05 22/21 08/12 12/15 24/03 12/16 13/15 12/15 14/15 31/02 13/02 16/05	$\begin{array}{c} 9.1\\ 10.0\\ 9.3\\ 10.1\\ 8.2\\ 8.2\\ 9.3\\ 8.2\\ 7.5\\ 7.5\\ 7.5\\ 7.5\\ 7.5\\ 7.5\\ 7.5\\ 7.1\\ 9.5\\ 7.2\\ 8.5\\ 10.8\\ 8.5\\ 8.6\\ 10.4\\ 10.4\\ 9.5\\ 9.9\\ 10.2\\ 9.5\\ \end{array}$	SE SE E SW SE SE SW E SW E SW SW SW SW SW SW SW SW SW SE SW	$\begin{array}{c} 25.8\\ 34.2\\ 24.9\\ 24.7\\ 20.8\\ 23.5\\ 20.2\\ 20.6\\ 16.5\\ 20.4\\ 20.2\\ 23.1\\ 22.2\\ 23.9\\ 23.7\\ 21.4\\ 26.4\\ 23.9\\ 21.2\\ 29.5\\ 24.3\\ 26.8\\ 28.6\\ 28.4\\ 26.8\\ \end{array}$	12/18 12/20 30/20 14/11 12/23 11/06 14/20 15/13 15/08 12/13 20/19 24/05 24/02 12/16 13/20 04/09 24/02 14/11 14/00 16/01 15/06 03/01 02/16	1016.9 1017.4 1016.5 1015.9 1016.4 1016.2 1015.9 1017.0 1016.2 1017.0 1016.2 1017.3 1016.1 1016.1 1016.1 1015.6 1015.0 1016.4 1016.3 1017.2 1015.7 1015.8 1015.7 1015.1 1016.0 1016.9
41010 42001 42002 42003 42007 42019 42035 42036 42035 42036 42039 42040 42041 44005 44007 44007 44008 44007 44008 44009 44011 44013 44013 44013 44025 45001 45002 45002 45001 45002 45002 45001 45002 45	28.5N 28.9N 25.9N 25.9N 25.9N 26.9N 27.9N 26.9N 29.2N 28.5N 28.8N 29.2N 27.2N 42.5N 43.5N 40.5N 38.5N 40.5N 38.5N 41.1N 42.4N 36.6N 40.3N 45.3N 45.3N 45.3N	080.2W 078.5W 089.7W 093.6W 095.6W 095.4W 096.7W 094.4W 086.0W 088.2W 090.4W 088.2W 090.4W 068.9W 070.1W 069.4W 074.7W 066.6W 070.7W 074.7W 066.6W 070.7W 074.8W 086.4W 088.28W 086.5W 088.24W	1436 1486 735 742 743 744 744 743 744 743 744 743 744 743 744 743 744 743 744 742 743 744 744 744 744 744	27.7 27.9 28.8 28.9 28.7 29.0 28.6 28.3 28.7 28.6 28.7 28.8 28.7 18.5 17.4 19.1 22.8 18.5 18.9 23.7 21.2 16.0 19.2 17.9 15.6 21.7	28.8 28.8 29.9 29.4 30.0 29.0 29.9 29.8 29.8 29.8 29.8 30.2 29.8 18.2 23.1 17.0 18.5 23.8 21.5 19.8 17.9 15.0 23.1	$\begin{array}{c} 0.9\\ 1.3\\ 0.7\\ 0.9\\ 0.7\\ 0.4\\ 0.8\\ 0.9\\ 0.6\\ 0.6\\ 0.6\\ 0.6\\ 0.5\\ 0.7\\ 1.0\\ 0.7\\ 1.2\\ 1.1\\ 1.3\\ 0.6\\ 1.1\\ 1.0\\ 0.5\\ 0.5\\ 0.5\\ 0.5\\ 0.5\\ 0.4\\ \end{array}$	$\begin{array}{c} 1.9\\ 2.8\\ 1.8\\ 2.4\\ 1.7\\ 0.9\\ 2.6\\ 3.3\\ 1.6\\ 1.3\\ 1.5\\ 1.3\\ 1.5\\ 2.3\\ 2.1\\ 2.6\\ 3.1\\ 3.3\\ 2.1\\ 3.3\\ 2.1\\ 3.3\\ 2.1\\ 3.3\\ 2.1\\ 3.3\\ 2.1\\ 3.1\\ 2.8\\ 2.1\\ 2.2\\ 2.2\\ 2.6\\ 1.1\\ \end{array}$	23/06 24/15 14/18 14/08 08/17 08/07 15/14 15/10 15/06 29/18 13/05 22/21 08/12 12/15 24/03 12/16 13/15 12/15 14/15 31/02 13/02 16/05 15/08 03/02 16/07 12/02	$\begin{array}{c} 9.1\\ 10.0\\ 9.3\\ 10.1\\ 8.2\\ 8.2\\ 9.3\\ 8.2\\ 7.5\\ 7.5\\ 7.5\\ 7.5\\ 7.5\\ 7.5\\ 7.5\\ 7.5$	SE SE E SW SE SE SW E SW SW SW SW SW SW SW SW SW SW SW SE SW SE SW	$\begin{array}{c} 25.8\\ 34.2\\ 24.9\\ 24.7\\ 20.8\\ 23.5\\ 20.2\\ 20.6\\ 16.5\\ 20.4\\ 20.2\\ 23.1\\ 22.2\\ 23.9\\ 23.7\\ 21.4\\ 26.4\\ 23.9\\ 21.2\\ 29.5\\ 24.3\\ 26.8\\ 28.6\\ 28.4\\ 26.8\\ 28.6\\ 28.4\\ 26.8\\ 21.8\\ \end{array}$	12/18 12/20 30/20 14/11 12/23 11/06 14/20 15/13 15/08 12/13 01/14 20/13 20/19 24/02 12/16 13/20 04/09 24/02 14/11 14/00 16/01 15/06 03/01 02/16 27/00	1016.9 1017.4 1016.5 1015.9 1016.4 1016.2 1017.0 1016.2 1017.3 1016.1 1016.1 1015.6 1015.0 1016.4 1016.3 1017.2 1015.7 1015.7 1015.7 1015.7 1015.1 1016.1 1016.0 1015.9 1016.6
41010 42001 42002 42003 42007 42019 42035 42035 42036 42039 42040 42041 44005 44007 44005 44007 44009 44011 44013 44011 44013 44011 44013 44014 44025 45001 45002 45003 45005 45005 45006	28.5N 28.9N 25.9N 25.9N 25.9N 26.9N 26.9N 29.2N 28.5N 29.2N 27.2N 42.9N 43.5N 40.5N 38.5N 40.5N 38.5N 40.5N 38.5N 40.5N 38.5N 40.5N 38.5N 40.5N 38.5N 40.5N 38.5N 40.5N 38.5N 40.5N 38.5N 41.7N 47.3N	080.2W 078.5W 089.7W 093.6W 095.4W 096.7W 094.4W 084.5W 086.0W 088.2W 090.4W 078.7W 069.4W 070.1W 069.4W 070.1W 069.4W 071.7W 066.6W 070.7W 074.8W 070.7W 074.8W 073.2W 087.8W 088.4W 082.8W 086.5W 082.4W	1436 1486 735 742 743 734 744 743 744 743 744 743 744 743 744 743 734 744 74	27.7 27.9 28.8 28.9 28.7 29.0 28.6 28.3 28.7 28.6 28.7 28.8 28.7 18.5 17.4 19.1 22.8 18.5 18.9 23.7 21.2 16.0 19.2 17.9 15.6 21.7 18.3	28.8 28.8 29.9 29.9 29.4 30.0 29.0 29.9 29.8 29.9 29.8 29.9 30.2 29.8 18.2 16.5 18.2 23.1 17.0 18.5 23.8 21.2 15.5 23.8 21.2 15.5 19.8 17.9 15.0 13.1 18.0	$\begin{array}{c} 0.9\\ 1.3\\ 0.7\\ 0.9\\ 0.7\\ 0.4\\ 0.8\\ 0.9\\ 0.6\\ 0.6\\ 0.6\\ 0.6\\ 0.5\\ 0.7\\ 1.0\\ 0.7\\ 1.2\\ 1.1\\ 1.3\\ 0.6\\ 1.1\\ 1.0\\ 0.5\\ 0.5\\ 0.5\\ 0.5\\ 0.5\\ 0.5\\ 0.4\\ 0.4\\ 0.4 \end{array}$	$\begin{array}{c} 1.9\\ 2.8\\ 1.8\\ 2.4\\ 1.7\\ 0.9\\ 2.6\\ 3.3\\ 1.6\\ 1.3\\ 1.5\\ 1.3\\ 1.5\\ 2.3\\ 2.1\\ 2.6\\ 3.1\\ 3.3\\ 2.1\\ 3.3\\ 2.1\\ 3.3\\ 2.1\\ 3.3\\ 2.1\\ 3.3\\ 2.1\\ 3.3\\ 2.1\\ 3.3\\ 1.5\\ 2.2\\ 2.6\\ 1.1\\ 1.8\end{array}$	23/06 24/15 14/18 14/08 08/17 08/07 15/14 15/10 15/06 29/18 13/05 22/21 08/12 12/15 24/03 12/16 13/15 12/15 31/02 13/02 13/02 13/02 13/02 16/05 15/08 03/02 16/07 12/02 15/01	$\begin{array}{c} 9.1\\ 10.0\\ 9.3\\ 10.1\\ 8.2\\ 8.2\\ 9.3\\ 8.2\\ 7.5\\ 7.5\\ 7.5\\ 7.5\\ 7.5\\ 7.5\\ 7.5\\ 7.2\\ 8.5\\ 10.8\\ 8.5\\ 8.6\\ 10.4\\ 10.4\\ 9.5\\ 9.9\\ 10.2\\ 9.5\\ 9.4\\ 9.4\end{array}$	SE SE E SW SE SS SW E SW E SW S SW S SW	$\begin{array}{c} 25.8\\ 34.2\\ 24.9\\ 24.7\\ 20.8\\ 23.5\\ 20.2\\ 20.6\\ 16.5\\ 20.4\\ 20.2\\ 23.1\\ 22.2\\ 23.9\\ 23.7\\ 21.4\\ 26.4\\ 23.9\\ 21.2\\ 29.5\\ 24.3\\ 32.6.8\\ 28.6\\ 28.4\\ 26.8\\ 28.6\\ 28.4\\ 26.8\\ 21.8\\ 26.0\end{array}$	12/18 12/20 30/20 14/11 12/23 11/06 14/20 15/13 15/08 12/13 01/14 20/13 20/19 24/05 24/02 12/16 13/20 04/09 24/02 14/11 14/00 16/01 15/06 03/01 02/16 27/00 15/01	1016.9 1017.4 1016.5 1015.9 1016.4 1016.2 1017.0 1016.2 1017.3 1016.1 1016.1 1016.1 1015.0 1016.4 1015.7 1015.8 1015.7 1015.8 1015.7 1015.1 1016.1 1016.0 1015.9 1016.6
41010 42001 42002 42003 42007 42019 42020 42035 42036 42036 42039 42040 42041 44005 44007 44008 44009 44011 44013 44013 44013 44014 44025 45001 45002 45003 45004 45005 45005 45005 45005 45007 45005 45	28.5N 28.9N 25.9N 25.9N 25.9N 26.9N 29.2N 28.5N 29.2N 27.2N 42.9N 42.9N 42.9N 40.5N 38.5N 41.1N 42.4N 36.6N 40.3N 45.3N 45.4N 45.3N 45.4N 47.6N 41.7N 42.7N	080.2W 078.5W 089.7W 093.6W 095.4W 096.7W 096.7W 094.4W 086.5W 088.2W 090.4W 068.9W 070.1W 066.4W 070.1W 066.6W 070.7W 074.8W 077.2W 086.6W 073.2W 086.4W 088.5W 086.5W	1436 1486 735 742 743 734 744 743 744 743 744 743 744 743 744 741 742 744 741 744 744 744 744 744	27.7 27.9 28.8 28.9 28.7 29.0 28.6 28.3 28.7 28.6 28.7 28.8 28.7 18.5 17.4 19.1 22.8 18.5 18.9 23.7 21.2 16.0 19.2 17.9 15.6 21.7 18.3 20.5	28.8 28.8 29.9 29.4 30.0 29.9 29.8 29.9 30.2 29.8 18.2 16.5 18.2 23.1 17.0 18.5 23.8 21.2 15.5 19.8 21.2 15.5 19.9 23.1 18.0 20.3 11.8 0 20.4	$\begin{array}{c} 0.9\\ 1.3\\ 0.7\\ 0.9\\ 0.7\\ 0.4\\ 0.8\\ 0.9\\ 0.6\\ 0.6\\ 0.6\\ 0.5\\ 0.7\\ 1.0\\ 0.7\\ 1.2\\ 1.1\\ 1.3\\ 0.6\\ 1.1\\ 1.0\\ 0.5\\ 0.5\\ 0.5\\ 0.5\\ 0.5\\ 0.5\\ 0.5\\ 0$	$\begin{array}{c} 1.9\\ 2.8\\ 1.8\\ 2.4\\ 1.7\\ 0.9\\ 2.6\\ 3.3\\ 1.6\\ 1.3\\ 1.5\\ 1.3\\ 1.5\\ 2.3\\ 2.1\\ 2.6\\ 3.1\\ 3.3\\ 2.1\\ 2.8\\ 2.1\\ 2.2\\ 2.2\\ 2.6\\ 1.1\\ 1.8\\ 2.4 \end{array}$	23/06 24/15 14/18 14/08 08/17 08/07 15/14 15/10 15/06 29/18 13/05 22/21 08/12 12/15 24/03 12/16 13/15 12/15 14/15 31/02 13/02 16/05 15/08 03/02 16/07 12/02	$\begin{array}{c} 9.1\\ 10.0\\ 9.3\\ 10.1\\ 8.2\\ 8.2\\ 9.3\\ 8.2\\ 7.5\\ 7.5\\ 7.5\\ 7.5\\ 7.5\\ 7.5\\ 7.5\\ 7.5$	SE SE E SW SE SS SW SW SW SW SW SW SW SW SW SW SS SW SS SW SS SS	$\begin{array}{c} 25.8\\ 34.2\\ 24.9\\ 24.7\\ 20.8\\ 23.5\\ 20.2\\ 20.6\\ 16.5\\ 20.4\\ 20.2\\ 23.1\\ 22.2\\ 23.9\\ 23.7\\ 21.4\\ 26.4\\ 23.9\\ 21.2\\ 29.5\\ 24.3\\ 26.8\\ 28.6\\ 28.4\\ 26.8\\ 28.6\\ 28.4\\ 26.8\\ 21.8\\ 26.0\\ 26.4\\ \end{array}$	12/18 12/20 30/20 14/11 12/23 11/06 14/20 15/13 15/08 12/13 20/19 24/05 24/02 12/16 13/20 04/09 24/02 14/11 14/00 16/01 15/06 03/01 02/16 27/00 15/01 03/00	1016.9 1017.4 1016.5 1015.9 1016.4 1016.2 1015.9 1017.0 1016.2 1017.0 1016.2 1017.3 1016.1 1016.1 1016.1 1016.4 1016.3 1017.2 1015.7 1015.8 1015.7 1015.8 1015.7 1015.1 1016.1 1016.0 1015.9
41010 42001 42002 42003 42007 42019 42020 42035 42036 42039 42040 42040 44005 44007 44008 44007 44009 44011 44013 44003 44007 44008 44007 44008 44007 45001 45005 45005 45007 45	28.5N 28.9N 25.9N 25.9N 25.9N 25.9N 26.9N 29.2N 28.5N 28.5N 29.2N 27.2N 42.9N 42.9N 43.5N 40.5N 38.5N 41.1N 42.4N 36.6N 41.7N 45.3N 45.3N 45.3N 45.3N 45.3N 45.3N 45.3N	080.2W 078.5W 089.7W 093.6W 095.4W 096.7W 094.4W 084.5W 086.0W 088.2W 090.4W 068.9W 070.1W 066.6W 070.7W 074.7W 066.6W 074.7W 066.6W 074.8W 073.2W 087.8W 084.4W 082.4W	1436 1486 735 742 743 734 744 743 744 743 744 743 744 743 744 743 744 741 742 744 741 742 744 741 742 744 741 743	27.7 27.9 28.8 28.9 28.7 29.0 28.6 28.3 28.7 28.6 28.7 28.8 28.7 18.5 17.4 19.1 22.8 18.5 18.9 23.7 21.2 16.0 19.2 17.9 15.6 21.7 18.3 20.5 18.9	28.8 28.8 29.9 29.4 30.0 29.9 29.8 29.9 29.8 29.9 30.2 29.8 18.2 16.5 18.2 23.1 17.0 18.5 23.8 21.2 15.5 19.8 71.9 15.0 23.1 18.0 20.3 11.0 20.4 23.1 18.0 20.4 23.1 23.1 23.1 23.1 23.1 23.1 23.1 23.1	$\begin{array}{c} 0.9\\ 1.3\\ 0.7\\ 0.9\\ 0.7\\ 0.4\\ 0.8\\ 0.9\\ 0.6\\ 0.6\\ 0.6\\ 0.6\\ 0.5\\ 0.7\\ 1.0\\ 0.7\\ 1.2\\ 1.1\\ 1.3\\ 0.6\\ 1.1\\ 1.0\\ 0.5\\ 0.5\\ 0.5\\ 0.5\\ 0.5\\ 0.4\\ 0.4\\ 0.5\\ 0.5\\ 0.5\\ 0.5\\ 0.5\\ 0.5\\ 0.5\\ 0.5$	$\begin{array}{c} 1.9\\ 2.8\\ 1.8\\ 2.4\\ 1.7\\ 0.9\\ 2.6\\ 3.3\\ 1.6\\ 1.3\\ 1.5\\ 1.3\\ 1.5\\ 2.3\\ 2.1\\ 2.6\\ 3.1\\ 3.3\\ 2.1\\ 3.3\\ 2.1\\ 3.1\\ 2.8\\ 2.1\\ 2.2\\ 2.2\\ 2.6\\ 1.1\\ 1.8\\ 2.4\\ 2.0\\ \end{array}$	23/06 24/15 14/18 14/08 08/17 08/07 15/14 15/10 15/06 29/18 13/05 22/21 08/12 12/15 24/03 12/16 13/15 12/15 14/15 31/02 16/05 15/08 03/02 16/07 12/02 15/01 03/00 03/04	$\begin{array}{c} 9.1\\ 10.0\\ 9.3\\ 10.1\\ 8.2\\ 8.2\\ 9.3\\ 8.2\\ 7.5\\ 7.5\\ 7.5\\ 7.5\\ 7.5\\ 7.5\\ 7.5\\ 7.5$	SE SE E SW SE SE SW E SW SW SW SW SW SW SSW S	$\begin{array}{c} 25.8\\ 34.2\\ 24.9\\ 24.7\\ 20.8\\ 23.5\\ 20.2\\ 20.6\\ 16.5\\ 20.4\\ 20.2\\ 23.1\\ 22.2\\ 23.9\\ 23.7\\ 21.4\\ 26.4\\ 23.9\\ 21.2\\ 29.5\\ 24.3\\ 26.8\\ 28.6\\ 28.4\\ 26.8\\ 21.8\\ 26.6\\ 28.4\\ 26.8\\ 21.8\\ 26.0\\ 26.4\\ 25.5\\ \end{array}$	12/18 12/20 30/20 14/11 12/23 11/06 14/20 15/13 15/08 12/13 20/19 24/05 24/02 12/16 13/20 04/09 24/02 12/16 13/20 04/09 24/02 14/11 14/00 16/01 15/06 03/01 02/16 27/00 15/01 03/03	1016.9 1017.4 1016.5 1015.9 1016.4 1016.2 1015.9 1017.0 1016.2 1017.3 1016.1 1016.1 1016.1 1016.1 1015.0 1016.4 1015.0 1015.7 1015.8 1015.7 1015.1 1016.1 1016.0 1015.9 1016.6 1015.9 1016.3
41010 42001 42002 42003 42007 42019 42035 42036 42035 42036 42039 42040 42041 44005 44007 44008 44007 44008 44009 44011 44013 44014 44025 45001 45002 45003 45004 45005 45006 45006 45007 45008 46001	28.5N 28.9N 25.9N 25.9N 25.9N 26.9N 27.9N 26.9N 29.2N 28.5N 29.2N 27.2N 42.5N 40.5N 43.5N 40.5N 38.5N 41.1N 42.4N 36.6N 40.3N 45.3N	080.2W 078.5W 089.7W 093.6W 095.6W 095.4W 096.7W 094.4W 086.0W 088.2W 090.4W 068.9W 070.1W 069.4W 070.1W 069.4W 070.7W 074.7W 074.7W 074.7W 074.7W 074.7W 074.8W 070.2W 087.8W 086.4W 088.4W 088.5W 088.5W 088.4W 088.5W 082.4W 089.9W 082.4W	1436 1486 735 742 743 744 744 743 744 743 744 743 744 743 744 743 744 743 744 744	27.7 27.9 28.8 28.9 28.7 29.0 28.6 28.3 28.7 28.6 28.7 28.8 28.7 28.8 28.7 18.5 17.4 19.1 22.8 18.5 18.9 23.7 21.2 16.0 19.2 17.9 15.6 21.7 18.3 20.5 18.9 12.7	28.8 28.8 29.9 29.4 30.0 29.0 29.8 29.8 29.8 29.8 29.8 18.2 29.8 18.2 23.1 17.0 18.5 23.8 21.2 15.5 19.8 17.9 15.0 23.1 18.0 23.1 18.0 20.8 19.2 21.2 15.2 15.2 23.1 23.1 23.1 23.1 23.1 23.1 23.1 23	$\begin{array}{c} 0.9\\ 1.3\\ 0.7\\ 0.9\\ 0.7\\ 0.4\\ 0.8\\ 0.9\\ 0.6\\ 0.6\\ 0.6\\ 0.6\\ 0.5\\ 0.7\\ 1.0\\ 0.7\\ 1.2\\ 1.1\\ 1.3\\ 0.6\\ 1.1\\ 1.0\\ 0.5\\ 0.5\\ 0.5\\ 0.5\\ 0.5\\ 0.5\\ 0.4\\ 0.4\\ 0.5\\ 0.5\\ 1.8\\ \end{array}$	$\begin{array}{c} 1.9\\ 2.8\\ 1.8\\ 2.4\\ 1.7\\ 0.9\\ 2.6\\ 3.3\\ 1.6\\ 1.3\\ 1.5\\ 1.3\\ 1.5\\ 2.3\\ 2.1\\ 2.6\\ 3.1\\ 3.3\\ 2.1\\ 3.1\\ 2.8\\ 2.1\\ 2.2\\ 2.2\\ 2.6\\ 1.1\\ 1.8\\ 2.4\\ 2.0\\ 4.6 \end{array}$	23/06 24/15 14/18 14/08 08/17 08/07 15/14 15/10 15/06 29/18 13/05 22/21 08/12 12/15 24/03 12/16 13/15 12/15 14/15 31/02 13/02 16/05 15/08 03/02 16/07 12/02 15/01 03/00 03/04 30/14	$\begin{array}{c} 9.1\\ 10.0\\ 9.3\\ 10.1\\ 8.2\\ 8.2\\ 9.3\\ 8.2\\ 7.5\\ 7.5\\ 7.5\\ 7.5\\ 7.5\\ 7.5\\ 7.5\\ 7.2\\ 8.5\\ 10.8\\ 8.5\\ 8.6\\ 10.4\\ 10.4\\ 9.5\\ 9.9\\ 9.5\\ 9.9\\ 10.2\\ 9.5\\ 9.4\\ 9.4\\ 10.0\\ 10.0\\ 10.0\\ 12.2\\ \end{array}$	SE SE E SW SE SS SW E SW SW SW SW SW SW SS SW SS SW SS SE SW SE SW S S SW SE SW S S S S	$\begin{array}{c} 25.8\\ 34.2\\ 24.9\\ 24.7\\ 20.8\\ 23.5\\ 20.2\\ 20.6\\ 16.5\\ 20.4\\ 20.2\\ 23.1\\ 22.2\\ 23.9\\ 23.7\\ 21.4\\ 26.4\\ 23.9\\ 21.2\\ 29.5\\ 24.3\\ 26.8\\ 28.6\\ 28.4\\ 26.8\\ 21.8\\ 26.0\\ 26.4\\ 21.8\\ 26.0\\ 26.4\\ 25.5\\ 27.6\end{array}$	12/18 12/20 30/20 14/11 12/23 11/06 14/20 15/13 15/08 12/13 01/14 20/13 20/19 24/02 12/16 13/20 04/09 24/02 14/11 15/06 03/01 02/16 27/00 15/01 03/00 03/03 30/12	1016.9 1017.4 1016.5 1015.9 1016.4 1016.2 1017.0 1016.2 1017.3 1016.1 1016.1 1016.6 1015.0 1016.4 1015.7 1015.7 1015.7 1015.7 1015.7 1015.7 1015.1 1016.1 1016.0 1015.9 1016.6 1015.9 1016.6 1015.9
41010 42001 42002 42003 42007 42019 42020 42035 42036 42039 42040 42041 44005 44007 44007 44007 44007 44007 44007 44003 44011 44025 45002 45003 45004 45005 45005 45007 45008 46001 46001 46002	28.5N 28.9N 25.9N 25.9N 25.9N 26.9N 27.9N 26.9N 29.2N 29.2N 29.2N 27.2N 42.9N 43.5N 40.5N 38.5N 41.1N 42.4N 36.6N 40.3N 45.3N 45.3N 45.4N 47.6N 41.7N 41.7N 42.7N 42.7N 42.5N	080.2W 078.5W 089.7W 093.6W 095.4W 095.4W 096.7W 094.4W 086.0W 086.0W 088.2W 090.4W 070.1W 069.4W 070.1W 069.4W 070.1W 066.6W 070.7W 074.8W 073.2W 086.6W 070.7W 084.8W 085.8W 086.5W 082.4W 082.4W 089.9W 087.0W 082.4W 148.2W 148.2W	1436 1486 735 742 743 734 744 743 744 743 744 743 744 743 744 743 744 744	27.7 27.9 28.8 28.9 28.7 29.0 28.6 28.3 28.7 28.6 28.7 28.8 28.7 28.8 28.7 18.5 17.4 19.1 22.8 18.5 18.9 23.7 21.2 16.0 19.2 17.9 15.6 21.7 18.3 20.5 18.9 23.7 21.7 17.2	28.8 28.8 29.9 29.4 30.0 29.0 29.8 29.9 29.8 29.9 29.8 29.9 30.2 29.8 18.2 16.5 18.2 23.1 17.0 18.5 23.8 21.2 15.5 19.8 17.9 15.0 23.1 18.0 20.8 19.9 21.1 18.0 20.1 21.1 18.0 20.8 19.9 21.1 21.1 21.1 21.1 21.1 21.1 21.1	$\begin{array}{c} 0.9\\ 1.3\\ 0.7\\ 0.9\\ 0.7\\ 0.4\\ 0.8\\ 0.9\\ 0.6\\ 0.6\\ 0.6\\ 0.6\\ 0.5\\ 0.7\\ 1.0\\ 0.7\\ 1.2\\ 1.1\\ 1.3\\ 0.6\\ 1.1\\ 1.0\\ 0.5\\ 0.5\\ 0.5\\ 0.5\\ 0.5\\ 0.5\\ 0.5\\ 0$	$\begin{array}{c} 1.9\\ 2.8\\ 1.8\\ 2.4\\ 1.7\\ 0.9\\ 2.6\\ 3.3\\ 1.6\\ 1.3\\ 1.5\\ 1.3\\ 1.5\\ 2.3\\ 2.1\\ 2.6\\ 3.1\\ 3.3\\ 2.1\\ 3.3\\ 2.1\\ 3.3\\ 2.1\\ 3.3\\ 2.1\\ 3.3\\ 2.1\\ 3.3\\ 2.1\\ 3.3\\ 2.1\\ 3.3\\ 2.1\\ 3.3\\ 2.1\\ 3.3\\ 2.1\\ 3.3\\ 2.1\\ 3.3\\ 2.1\\ 3.3\\ 3.3\\ 3.3\\ 3.3\\ 3.3\\ 3.3\\ 3.3\\ 3$	23/06 24/15 14/18 14/08 08/17 08/07 15/14 15/10 15/06 29/18 13/05 22/21 08/12 12/15 24/03 12/16 13/15 12/15 14/15 31/02 13/02 16/05 15/08 03/02 16/07 12/02 15/01 03/00 03/04 30/14 28/19	$\begin{array}{c} 9.1\\ 10.0\\ 9.3\\ 10.1\\ 8.2\\ 8.2\\ 9.3\\ 8.2\\ 7.5\\ 7.5\\ 7.5\\ 7.5\\ 7.5\\ 7.5\\ 7.5\\ 7.5$	SE SE E SW SE SW E SW E SW E SW SW SW SS SW SS SW SS SW SS SS SW SS SS	$\begin{array}{c} 25.8\\ 34.2\\ 24.9\\ 24.7\\ 20.8\\ 23.5\\ 20.2\\ 20.6\\ 16.5\\ 20.4\\ 20.2\\ 23.1\\ 22.2\\ 23.9\\ 23.7\\ 21.4\\ 26.4\\ 23.9\\ 21.2\\ 29.5\\ 24.3\\ 26.8\\ 28.6\\ 28.4\\ 26.8\\ 28.6\\ 28.4\\ 26.8\\ 21.8\\ 26.0\\ 26.4\\ 25.5\\ 27.6\\ 22.0\\ \end{array}$	12/18 12/20 30/20 14/11 12/23 11/06 14/20 15/13 15/08 12/13 01/14 20/13 20/19 24/05 24/02 12/16 13/20 04/09 24/02 14/11 14/00 16/01 15/06 03/01 02/16 27/00 15/01 03/03 30/12 29/05	1016.9 1017.4 1016.5 1015.9 1016.4 1016.2 1015.9 1017.0 1016.2 1017.3 1016.1 1016.1 1016.1 1015.0 1016.4 1015.0 1016.4 1015.7 1015.8 1015.7 1015.1 1016.1 1016.1 1016.0 1015.9 1016.6 1015.6 1015.9 1016.3 1015.8
41010 42001 42002 42003 42007 42019 42020 42035 42036 42039 42040 42041 44005 44007 44008 44009 44011 44013 44014 44025 45001 45002 45003 45004 45005 45007 45008 46002 46002 46005	28.5N 28.9N 25.9N 25.9N 25.9N 26.9N 29.2N 28.5N 29.2N 29.2N 27.2N 42.9N 42.9N 42.9N 40.5N 38.5N 41.1N 42.4N 36.6N 40.3N 45.4N 45.3N 45.4N 47.6N 41.7N 42.7N 44.3N 56.3N 42.5N 46.1N	080.2W 078.5W 089.7W 093.6W 095.4W 096.7W 094.4W 084.5W 090.4W 086.0W 088.2W 090.4W 068.9W 070.1W 066.6W 070.1W 066.6W 070.1W 066.6W 070.7W 074.8W 073.2W 086.4W 088.2W 086.5W 088.2W 086.5W 088.2W 088.5W 088.2W 088.5W 088.2W 088.2W 088.5W 088.2W 088.5W 088.2W 088.5W 088.2W 088.5W 088.2W 088.5W 088.2W 088.5W 088.5W 088.2W 088.5W 088.2W 088.5W 088.2W 088.5W 088.2W 088.5W 088.2W 088.5W 088.2W 088.5W 088.2W 088.5W 088.5W 088.2W 088.5W 073.2W 088.2W 088.5W 088.5W 088.5W 088.5W 088.5W 088.5W 088.5W 088.5W 073.2W 073.2W 073.2W 073.2W 074.2W 074.2W 074.2W 074.2W 074.2W 074.2W 074.2W 074.2W 075.2W 07	1436 1486 735 742 743 734 744 743 744 743 744 743 744 743 744 743 744 741 742 744 741 744 741 744 744 744 744 743 744 743 744 743	27.7 27.9 28.8 28.9 28.7 29.0 28.6 28.3 28.7 28.6 28.7 28.8 28.7 18.5 17.4 19.1 22.8 18.5 18.9 23.7 21.2 16.0 19.2 17.9 15.6 21.7 18.3 20.5 18.9 23.7 21.2 15.3	28.8 28.8 29.9 29.4 30.0 29.9 29.8 29.9 29.8 29.9 30.2 29.8 18.2 16.5 18.2 23.1 17.0 18.5 23.8 21.2 15.5 19.8 21.2 15.5 19.9 23.1 18.0 20.8 17.9 15.0 23.1 18.0 20.8 19.2 13.5 16.0	$\begin{array}{c} 0.9\\ 1.3\\ 0.7\\ 0.9\\ 0.7\\ 0.4\\ 0.8\\ 0.9\\ 0.6\\ 0.6\\ 0.6\\ 0.6\\ 0.5\\ 0.7\\ 1.0\\ 0.7\\ 1.2\\ 1.1\\ 1.3\\ 0.6\\ 1.1\\ 1.0\\ 0.5\\ 0.5\\ 0.5\\ 0.5\\ 0.5\\ 0.5\\ 0.5\\ 0$	$\begin{array}{c} 1.9\\ 2.8\\ 1.8\\ 2.4\\ 1.7\\ 0.9\\ 2.6\\ 3.3\\ 1.6\\ 1.3\\ 1.5\\ 1.3\\ 1.5\\ 2.3\\ 2.1\\ 2.6\\ 3.1\\ 3.3\\ 2.1\\ 2.6\\ 3.1\\ 3.3\\ 2.1\\ 2.2\\ 2.2\\ 2.6\\ 1.1\\ 1.8\\ 2.4\\ 2.0\\ 4.6\\ 3.0\\ 3.3\end{array}$	23/06 24/15 14/18 14/08 08/17 08/07 15/14 15/10 15/06 29/18 13/05 22/21 08/12 12/15 24/03 12/16 13/15 12/15 14/15 31/02 13/02 16/05 15/08 03/02 16/07 12/02 15/01 03/00 03/04 30/14 28/19 19/07	$\begin{array}{c} 9.1\\ 10.0\\ 9.3\\ 10.1\\ 8.2\\ 8.2\\ 9.3\\ 8.2\\ 7.5\\ 7.5\\ 7.5\\ 7.5\\ 7.5\\ 7.5\\ 7.5\\ 7.5$	SE SE E SW SE SW SW SW SW SW SW SW SW SW SW SSW S	$\begin{array}{c} 25.8\\ 34.2\\ 24.9\\ 24.7\\ 20.8\\ 23.5\\ 20.2\\ 20.6\\ 16.5\\ 20.4\\ 20.2\\ 23.1\\ 22.2\\ 23.9\\ 23.7\\ 21.4\\ 26.4\\ 23.9\\ 21.2\\ 29.5\\ 24.3\\ 26.8\\ 28.6\\ 28.4\\ 26.8\\ 21.8\\ 26.0\\ 26.4\\ 25.5\\ 27.6\\ 22.0\\ 24.3\\ \end{array}$	12/18 12/20 30/20 14/11 12/23 11/06 14/20 15/13 15/08 12/13 20/19 24/05 24/02 12/16 13/20 04/09 24/02 12/16 13/20 04/09 24/02 14/11 14/00 16/01 15/06 03/01 02/16 27/00 15/01 03/00 03/03 30/12 29/05 19/10	1016.9 1017.4 1016.5 1015.9 1016.4 1016.2 1015.9 1017.0 1016.2 1017.3 1016.1 1016.1 1016.1 1016.4 1016.3 1017.2 1015.7 1015.8 1015.7 1015.8 1015.7 1015.8 1015.7 1015.6 1016.6 1015.6 1015.6 1015.9 1016.3 1015.8
41010 42001 42002 42003 42007 42019 42035 42036 42036 42039 42040 42040 44005 44007 44008 44007 44009 44011 44013 44009 44011 44013 44005 44007 45005 45006 45007 45008 46005 46005 46005 46006	28.5N 28.9N 25.9N 25.9N 25.9N 26.9N 29.2N 29.2N 28.5N 29.2N 27.2N 42.9N 42.9N 43.5N 40.5N 38.5N 41.1N 42.4N 36.6N 41.7N 45.3N	080.2W 078.5W 089.7W 093.6W 095.4W 096.7W 094.4W 084.5W 086.0W 088.2W 090.4W 068.9W 070.1W 066.6W 070.7W 074.7W 066.6W 074.7W 066.6W 077.2W 087.8W 087.8W 084.4W 082.4W 082.4W 082.4W 082.4W 148.2W 130.3W 131.0W	1436 1486 735 742 743 734 744 743 744 743 744 743 744 743 744 743 744 741 742 744 741 742 744 741 681 744 743 744 743 743 744 743	27.7 27.9 28.8 28.9 28.7 29.0 28.6 28.3 28.7 28.6 28.7 28.8 28.7 18.5 17.4 19.1 22.8 18.5 18.9 23.7 21.2 16.0 19.2 17.9 15.6 21.7 18.3 20.5 18.9 22.7 21.2 15.3 20.5 317.7	28.8 28.8 29.9 29.4 30.0 29.9 29.8 29.9 29.8 29.9 30.2 29.8 18.2 23.1 17.0 18.5 23.8 21.2 15.5 19.8 21.2 15.5 19.8 17.9 15.0 23.1 18.0 20.3 11.0 20.3 11.0 20.4 21.2 15.5 19.8 21.2 15.5 23.8 21.2 23.1 17.0 23.1 23.1 23.1 23.1 23.1 23.1 23.1 23.1	$\begin{array}{c} 0.9\\ 1.3\\ 0.7\\ 0.9\\ 0.7\\ 0.4\\ 0.8\\ 0.9\\ 0.6\\ 0.6\\ 0.6\\ 0.6\\ 0.5\\ 0.7\\ 1.0\\ 0.7\\ 1.2\\ 1.1\\ 1.3\\ 0.6\\ 1.1\\ 1.0\\ 0.5\\ 0.5\\ 0.5\\ 0.5\\ 0.5\\ 0.5\\ 0.5\\ 0$	$\begin{array}{c} 1.9\\ 2.8\\ 1.8\\ 2.4\\ 1.7\\ 0.9\\ 2.6\\ 3.3\\ 1.6\\ 1.3\\ 1.5\\ 1.3\\ 1.5\\ 2.3\\ 2.1\\ 2.6\\ 3.1\\ 3.3\\ 2.1\\ 3.1\\ 2.8\\ 2.1\\ 2.2\\ 2.2\\ 2.6\\ 1.1\\ 1.8\\ 2.4\\ 2.0\\ 4.6\\ 3.0\\ 3.3\\ 3.0\end{array}$	23/06 24/15 14/18 14/08 08/17 08/07 15/14 15/10 15/06 29/18 13/05 22/21 08/12 12/15 24/03 12/16 13/15 12/15 14/15 31/02 16/05 15/08 03/02 16/07 12/02 15/01 03/00 03/04 30/14 28/19 19/07 30/16	$\begin{array}{c} 9.1\\ 10.0\\ 9.3\\ 10.1\\ 8.2\\ 8.2\\ 9.3\\ 8.2\\ 7.5\\ 7.5\\ 7.5\\ 7.5\\ 7.5\\ 7.5\\ 7.5\\ 7.5$	SE SE E SW SE SW E SW E SW SW SW SW SW SSW S	$\begin{array}{c} 25.8\\ 34.2\\ 24.9\\ 24.7\\ 20.8\\ 23.5\\ 20.2\\ 20.6\\ 16.5\\ 20.4\\ 20.2\\ 23.1\\ 22.2\\ 23.9\\ 23.7\\ 21.4\\ 26.4\\ 23.9\\ 21.2\\ 29.5\\ 24.3\\ 26.8\\ 28.6\\ 28.4\\ 26.8\\ 21.8\\ 26.6\\ 28.4\\ 26.8\\ 21.8\\ 26.0\\ 26.4\\ 25.5\\ 27.6\\ 22.0\\ 24.3\\ 23.5\\ \end{array}$	12/18 12/20 30/20 14/11 12/23 11/06 14/20 15/13 15/08 12/13 20/19 24/05 24/02 12/16 13/20 04/09 24/02 12/16 13/20 04/09 24/02 14/11 14/00 16/01 15/01 03/01 03/03 30/12 29/05 19/10 30/13	1016.9 1017.4 1016.5 1015.9 1016.4 1016.2 1015.9 1017.0 1016.2 1017.3 1016.1 1016.1 1016.1 1016.1 1016.1 1015.0 1016.4 1016.3 1017.2 1015.7 1015.8 1015.7 1015.1 1016.0 1015.9 1016.6 1015.9 1016.3 1015.8 1015.9
41010 42001 42002 42003 42007 42019 42035 42036 42035 42036 42039 42040 42041 44005 44007 44008 44007 44008 44009 44011 44013 44014 44025 45001 45002 45003 45004 45005 45006 45007 45008 46001 46002 46005 46006 46001	28.5N 28.9N 25.9N 25.9N 25.9N 26.9N 26.9N 20.2N 20.2N 20.2N 20.2N 20.2N 20.2N 20.2N 20.2N 20.2N 20.2N 20.2N 20.2N 20.2N 20.2N 40.5N 38.5N 40.5N 38.5N 40.5N 38.5N 41.1N 45.3N 45.4N 45.3N 45.3N 45.3N 45.3N 45.3N 45.3N 45.3N 45.3N 45.3N 45.3N 45.3N 45.3N 45.3N 45.3N 45.3N 40.3N 45.3N 40.3N 40.3N 40.3N 45.3N 40.3N	080.2W 078.5W 089.7W 093.6W 095.4W 096.7W 094.4W 086.5W 086.0W 088.2W 090.4W 070.1W 069.4W 070.1W 069.4W 070.1W 069.4W 070.7W 074.7W 074.7W 074.7W 074.7W 074.7W 074.8W 070.7W 074.8W 070.2W 087.8W 086.5W 082.8W 086.5W 082.4W 082.4W 082.4W 130.3W 131.0W 137.5W 120.9W	1436 1486 735 742 743 734 744 743 744 743 744 743 744 743 744 743 744 744	27.7 27.9 28.8 28.9 28.7 29.0 28.6 28.3 28.7 28.6 28.7 28.8 28.7 28.8 28.7 18.5 17.4 19.1 22.8 18.5 18.9 23.7 21.2 16.0 19.2 17.9 15.6 21.7 18.3 20.5 18.9 22.7 17.2 15.3 20.5 18.9	28.8 28.8 29.9 29.4 30.0 29.0 29.8 29.8 29.8 29.8 29.8 18.2 16.5 18.2 23.1 17.0 18.5 23.8 21.2 15.5 19.8 17.9 15.0 23.1 18.0 23.1 18.0 20.8 19.2 13.0 17.5 16.0 18.9 18.2	0.9 1.3 0.7 0.9 0.7 0.4 0.8 0.9 0.6 0.6 0.6 0.6 0.5 0.7 1.0 0.7 1.2 1.1 1.3 0.6 1.1 1.3 0.6 1.1 1.0 0.5 1.8 1.7 1.7 1.7 1.7 1.7	$\begin{array}{c} 1.9\\ 2.8\\ 1.8\\ 2.4\\ 1.7\\ 0.9\\ 2.6\\ 3.3\\ 1.6\\ 1.3\\ 1.5\\ 1.3\\ 1.5\\ 2.3\\ 2.1\\ 2.6\\ 3.1\\ 3.3\\ 2.1\\ 3.3\\ 2.1\\ 3.3\\ 2.1\\ 3.3\\ 2.1\\ 3.1\\ 2.8\\ 2.1\\ 2.2\\ 2.2\\ 2.6\\ 1.1\\ 1.8\\ 2.4\\ 2.0\\ 4.6\\ 3.0\\ 3.3\\ 3.0\\ 3.2\end{array}$	23/06 24/15 14/18 14/08 08/17 08/07 15/14 15/10 15/06 29/18 13/05 22/21 08/12 12/15 24/03 12/16 13/15 12/15 31/02 16/05 15/08 03/02 16/07 12/02 15/01 03/00 03/04 30/14 28/19 19/07	$\begin{array}{c} 9.1\\ 10.0\\ 9.3\\ 10.1\\ 8.2\\ 8.2\\ 9.3\\ 8.2\\ 7.5\\ 7.5\\ 7.5\\ 7.5\\ 7.5\\ 7.5\\ 7.5\\ 7.2\\ 8.5\\ 10.8\\ 8.5\\ 8.6\\ 10.4\\ 10.4\\ 9.5\\ 9.9\\ 10.2\\ 9.5\\ 9.4\\ 9.4\\ 10.0\\ 10.0\\ 12.2\\ 12.1\\ 12.7\\ 12.7\\ 10.4\\ \end{array}$	SE SE E SW SE SS SW E SW SW SW SW SW SS SW SS SW SS SW SS SW S S SW S S SW S	$\begin{array}{c} 25.8\\ 34.2\\ 24.9\\ 24.7\\ 20.8\\ 23.5\\ 20.2\\ 20.6\\ 16.5\\ 20.4\\ 20.2\\ 23.1\\ 22.2\\ 23.9\\ 23.7\\ 21.4\\ 26.4\\ 23.9\\ 21.2\\ 29.5\\ 24.3\\ 26.8\\ 28.6\\ 28.4\\ 26.8\\ 21.8\\ 26.0\\ 26.4\\ 25.5\\ 27.6\\ 22.0\\ 24.3\\ 25.5\\ 27.6\\ 22.0\\ 24.3\\ 23.5\\ 25.8\\ \end{array}$	12/18 12/20 30/20 14/11 12/23 11/06 14/20 15/13 15/08 12/13 01/14 20/13 20/19 24/05 24/02 12/16 13/20 04/09 24/02 14/11 15/06 03/01 02/16 27/00 15/01 03/00 03/02 29/05 19/10 30/13 19/00	1016.9 1017.4 1016.5 1015.9 1016.4 1016.2 1017.0 1016.2 1017.3 1016.1 1016.1 1016.1 1015.0 1016.4 1015.0 1016.4 1015.7 1015.7 1015.7 1015.7 1015.1 1016.1 1016.0 1015.9 1016.6 1015.9 1016.6 1015.9 1016.3 1015.8 1022.0 1021.2 1022.3 1014.5
41010 42001 42002 42003 42007 42019 42035 42036 42036 42039 42040 42040 44005 44007 44008 44007 44009 44011 44013 44009 44011 44013 44005 44007 45005 45006 45007 45008 46005 46005 46005 46006	28.5N 28.9N 25.9N 25.9N 25.9N 26.9N 29.2N 29.2N 28.5N 29.2N 27.2N 42.9N 42.9N 43.5N 40.5N 38.5N 41.1N 42.4N 36.6N 41.7N 45.3N 40.3N	080.2W 078.5W 089.7W 093.6W 095.4W 096.7W 094.4W 084.5W 086.0W 088.2W 090.4W 068.9W 070.1W 066.6W 070.7W 074.7W 066.6W 074.7W 066.6W 077.2W 087.8W 087.8W 084.4W 082.4W 082.4W 082.4W 082.4W 148.2W 130.3W 131.0W	1436 1486 735 742 743 734 744 743 744 743 744 743 744 743 744 743 744 741 742 744 741 742 744 741 681 744 743 744 743 743 744 743	27.7 27.9 28.8 28.9 28.7 29.0 28.6 28.3 28.7 28.6 28.7 28.8 28.7 18.5 17.4 19.1 22.8 18.5 18.9 23.7 21.2 16.0 19.2 17.9 15.6 21.7 18.3 20.5 18.9 22.7 21.2 15.3 20.5 317.7	28.8 28.8 29.9 29.4 30.0 29.9 29.8 29.9 29.8 29.9 30.2 29.8 18.2 23.1 17.0 18.5 23.8 21.2 15.5 19.8 21.2 15.5 19.8 17.9 15.0 23.1 18.0 20.3 11.0 20.3 11.0 20.4 21.2 15.5 19.8 21.2 15.5 23.8 21.2 23.1 17.0 23.1 23.1 23.1 23.1 23.1 23.1 23.1 23.1	$\begin{array}{c} 0.9\\ 1.3\\ 0.7\\ 0.9\\ 0.7\\ 0.4\\ 0.8\\ 0.9\\ 0.6\\ 0.6\\ 0.6\\ 0.6\\ 0.5\\ 0.7\\ 1.0\\ 0.7\\ 1.2\\ 1.1\\ 1.3\\ 0.6\\ 1.1\\ 1.0\\ 0.5\\ 0.5\\ 0.5\\ 0.5\\ 0.5\\ 0.5\\ 0.5\\ 0$	$\begin{array}{c} 1.9\\ 2.8\\ 1.8\\ 2.4\\ 1.7\\ 0.9\\ 2.6\\ 3.3\\ 1.6\\ 1.3\\ 1.5\\ 1.3\\ 1.5\\ 2.3\\ 2.1\\ 2.6\\ 3.1\\ 3.3\\ 2.1\\ 3.1\\ 2.8\\ 2.1\\ 2.2\\ 2.2\\ 2.6\\ 1.1\\ 1.8\\ 2.4\\ 2.0\\ 4.6\\ 3.0\\ 3.3\\ 3.0\end{array}$	23/06 24/15 14/18 14/08 08/17 08/07 15/14 15/10 15/06 29/18 13/05 22/21 08/12 12/15 24/03 12/16 13/15 12/15 14/15 31/02 16/05 15/08 03/02 16/07 12/02 15/01 03/00 03/04 30/14 28/19 19/07 30/16	$\begin{array}{c} 9.1\\ 10.0\\ 9.3\\ 10.1\\ 8.2\\ 8.2\\ 9.3\\ 8.2\\ 7.5\\ 7.5\\ 7.5\\ 7.5\\ 7.5\\ 7.5\\ 7.5\\ 7.5$	SE SE E SW SE SW E SW E SW SW SW SW SW SSW S	$\begin{array}{c} 25.8\\ 34.2\\ 24.9\\ 24.7\\ 20.8\\ 23.5\\ 20.2\\ 20.6\\ 16.5\\ 20.4\\ 20.2\\ 23.1\\ 22.2\\ 23.9\\ 23.7\\ 21.4\\ 26.4\\ 23.9\\ 21.2\\ 29.5\\ 24.3\\ 26.8\\ 28.6\\ 28.4\\ 26.8\\ 21.8\\ 26.6\\ 28.4\\ 26.8\\ 21.8\\ 26.0\\ 26.4\\ 25.5\\ 27.6\\ 22.0\\ 24.3\\ 23.5\\ \end{array}$	12/18 12/20 30/20 14/11 12/23 11/06 14/20 15/13 15/08 12/13 20/19 24/05 24/02 12/16 13/20 04/09 24/02 12/16 13/20 04/09 24/02 14/11 14/00 16/01 15/01 03/01 03/03 30/12 29/05 19/10 30/13	1016.9 1017.4 1016.5 1015.9 1016.4 1016.2 1015.9 1017.0 1016.2 1017.3 1016.1 1016.1 1016.1 1016.1 1016.1 1015.0 1016.4 1016.3 1017.2 1015.7 1015.8 1015.7 1015.1 1016.0 1015.9 1016.6 1015.9 1016.3 1015.8 1015.9



Buoy Climatological Data Summary

Continued from Page 96

BUOY	LAT	LONG	OBS	MEAN AIR TP (C)	MEAN SEA TP (C)	MEAN SIG WAVE HT (M)	MAX SIG WAVE HT (M)	MAX SIG WAVE HT (DA/HR)	SCALAR MEAN WIND SPEED (KNOTS)	PREV WIND (DIR)	MAX WIND (KTS)	MAX WIND (DA/HR)	MEAN PRESS (MB)
46022	40.8N	124.5W	736	12.8	12.2	1.7	3.8	03/04	8.2	Ν	22.2	16/10	1017.1
46023	34.7N	121.0W	743	14.3	15.0	1.7	2.9	21/00	13.0	NW	28.4	20/10	1014.9
46025	33.8N	119.1W	743	18.5	20.6	1.1	1.7	01/13	5.3	W	16.1	11/00	1012.6
46026	37.8N	122.8W	741	12.5	12.6	1.5	3.0	17/05	10.3	NW	24.1	17/23	1014.6
46027	41.8N	124.4W	738	11.8	10.9	1.7	4.0	28/00	7.5	NW	29.7	15/23	1016.2
46028	35.7N	121.9W	742	13.8	13.6	2.0	3.9	15/08	14.0	NW	27.8	18/01	1013.9
46029	46.1N	124.5W	741	15.2	15.7	1.6	2.6	31/21	9.7	N	21.4	22/13	1018.7
46030	40.4N	124.5W	741	11.9	10.2	1.8	3.7	02/15	12.0	N	23.3	02/10	1017.1
46035	56.9N	177.8W	656	9.0	9.4	1.9	6.5	29/06	16.6	S	40.2	29/01	1014.3
46041	47.3N	124.8W	688	14.0	14.0	1.5	2.8	19/22	7.7	NW	17.3	28/01	1018.1
46042	36.7N	122.4W	742	13.7	12.9	1.7	3.1	15/20	10.4	NW	23.5	16/00	1015.2
46047 46050	32.4N 44.6N	119.5W 124.5W	727 742	16.3 14.0	17.8 12.7	2.0	3.2 2.9	21/09 20/02	12.3 8.8	NW N	22.3	20/20 01/20	1013.0 1019.1
46053	34.2N	124.5W	742	16.3	12.7	1.6 0.9	2.9	07/01	9.2	SW	25.8 21.6	07/02	1019.1
46055	34.2N 34.3N	119.8W 120.4W	739	14.2	17.9	1.6	3.0	20/18	9.2	NW	32.1	06/22	1012.8
46059	38.0N	120.4 W 130.0W	743	14.2	14.7	1.0	3.0	02/15	12.3	N	24.3	02/15	1012.9
46060	60.6N	146.8W	1467	13.3	13.7	0.4	1.6	30/01	7.8	NW	24.3	30/02	1014.5
46061	60.2N	146.8W	1480	15.5	13.8	0.9	2.4	03/06	9.6	E	29.9	03/07	1014.5
46062	35.1N	121.0W	743	13.9	14.3	1.6	2.6	14/06	11.8	NW	24.9	20/19	1013.9
46063	34.2N	120.7W	743	14.4	14.5	1.8	2.8	18/11	11.0	14.07	24.9	20/17	1013.0
46066	52.6N	155.0W	742	11.7	11.3	1.7	4.7	02/16	11.9	W	25.6	02/11	1022.3
48011	67.5N	164.5W	741	7.9	8.5	1.0	2.5	28/02	14.0	SW	27.0	29/15	1011.3
51001	23.4N	162.3W	740	25.8	26.6	2.0	3.7	21/15	14.0	E	20.8	23/14	1017.1
51002	17.2N	157.8W	735	26.1	26.5	2.4	3.8	21/18	17.6	Е	26.2	31/15	1013.2
51003	19.2N	160.7W	737	26.3	27.0	2.0	3.0	22/00	12.4	Е	19.0	31/23	1015.1
51004	17.4N	152.5W	724	25.5	26.2	2.4	3.4	20/22	16.9	NE	23.1	30/15	1013.5
51028	00.0N	153.8W	740	26.3	26.5	2.2	3.1	19/09	13.7	Е	23.3	14/19	1009.3
ABAN6	44.3N	075.9W	743	19.5	21.4				3.4	S	12.8	06/17	1016.3
ALSN6	40.4N	073.8W	743	21.8	21.9	0.8	2.4	12/20	12.6	S	27.8	13/01	1016.8
AUGA2	59.4N	153.4W	1482	12.9					15.3	W	35.8	02/11	1015.9
BLIA2	60.8N	146.9W	1486	12.3					7.3	NW	28.7	15/10	1015.5
BURL1	28.9N	089.4W	744	29.0					7.7	W	25.1	30/12	1017.0
BUZM3	41.4N	071.0W	626	19.8	19.4	0.8	1.8	07/11	12.3	SW	29.8	14/12	1016.5
CARO3	43.3N	124.4W	742	12.7					6.5	NE	25.7	02/18	1019.0
CDRF1	29.1N	083.0W	744	28.0					6.9	W	28.5	06/23	1017.0
CHLV2	36.9N	075.7W	744	23.8	24.0	0.9	2.2	14/04	12.0	S	33.2	14/14	1016.9
CLKN7	34.6N	076.5W	744	25.7					10.6	SW	30.1	30/10	1017.3
CSBF1	29.7N	085.4W	743	28.2					6.4	W	19.5	29/12	1016.7
DBLN6 DESW1	42.5N 47.7N	079.3W 124.5W	744 742	20.5 13.3					7.7	SW NW	27.0	09/08 23/02	1016.8 1018.2
DESW1 DISW3	47.1N 47.1N	090.7W	742	15.5					7.5 8.6	SW	24.6 29.2	08/22	1018.2
DISW5 DPIA1	30.2N	090.7W	744	28.8					7.5	SW	29.2	10/07	1015.5
DRFA2	60.5N	152.1W	1481	12.3					6.7	S	28.4	30/20	1017.0
DRYF1	24.6N	082.9W	744	28.7	30.1				9.2	E	23.9	08/22	1016.5
DSLN7	35.2N	075.3W	686	25.2		1.1	2.6	30/23	14.6	SW	42.1	19/01	1016.6
DUCN7	36.2N	075.8W	743	24.5					10.7	SW	25.9	30/16	1017.3
FBIS1	32.7N	079.9W	743	26.7					9.3	SW	23.0	04/20	1017.4
FFIA2	57.3N	133.6W	717	12.0					7.7	SE	27.7	31/20	1015.6
FPSN7	33.5N	077.6W	744	26.3		1.1	2.3	30/00	13.1	SW	29.4	30/12	1017.2
FWYF1	25.6N	080.1W	744	28.2	29.5				11.0	Е	32.7	27/04	1016.9
GDIL1	29.3N	089.9W	653	28.8	30.5				6.3	SW	20.8	02/13	1017.3
GLLN6	43.9N	076.4W	743	20.3					10.5	S	32.9	09/13	1016.2
IOSN3	43.0N	070.6W	743	19.2					11.1	S	26.2	24/03	1015.2
KTNF1	29.8N	083.6W	743	27.1					6.6	SW	25.7	12/13	1016.6
LKWF1	26.6N	080.0W	744	27.8	29.1				8.5	E	19.3	30/16	1017.2
LONF1	24.8N	080.9W	743	28.5	30.0				9.7	Е	28.7	27/04	1017.3
MDRM1	44.0N	068.1W	744	15.5					11.5	SW	24.7	24/05	
MISM1	43.8N	068.8W	744	15.9					10.9	SW	23.6	04/02	1015.4
MLRF1	25.0N	080.4W	739	28.4	29.8				10.0	E	30.0	26/21	1016.7
MRKA2	61.1N	146.7W	1483	11.5					8.2	NE	31.4	15/04	1015.2
NWPO3	44.6N	124.1W	743	12.0					8.0	N	26.1	02/05	1018.5
PILA2	59.7N	149.5W	1486	13.3					10.1	N	38.6	15/11	1014.3
PILM4	48.2N	088.4W	744	16.7					11.1	W	36.1	16/03	1016.3
POTA2 PTAC1	61.1N 39.0N	146.7W 123.7W	1484	11.6					9.2 10.4	NE	36.4	15/14 17/15	1014.5
PTACI PTAT2	39.0N 27.8N	125.7W 097.1W	742 742	12.4 28.2	29.9				10.4	N SE	24.7 24.0	15/10	1015.1 1015.4
PTGC1	34.6N	120.6W	742	13.5	27.7				15.4	N	24.0	21/05	1013.4
ROAM4	47.9N	089.3W	72	13.5					8.7	S	18.5	05/12	1014.4
SANF1	24.4N	089.5 W 081.9W	744	28.9	29.9				8.7 9.9	E	23.2	27/08	1012.3
SAUF1	24.4N 29.8N	081.3W	744	28.9	25.5				7.5	SW	20.7	22/08	1010.0
SBI01	41.6N	081.5W	744	21.9	20.0				8.2	SW	31.7	02/21	1017.2
SGNW3	43.8N	082.3W	410	20.4	20.6				10.2	S	26.7	05/22	1017.0
SISW1	48.3N	122.8W	743	12.7	20.0				8.7	W	25.5	01/00	1017.5
SMKF1	24.6N	081.1W	743	28.6	30.2				10.8	E	26.5	27/09	1017.8
SPGF1	26.7N	079.0W	744	28.0	2012				9.4	E	34.2	14/22	1017.8
SRST2	29.7N	094.0W	743	28.6									



Meteorological Services—Observations

U.S. Port Meteorological Officers

Headquarters

Vincent Zegowitz Voluntary Observing Ships Program Leader National Weather Service, NOAA 1325 East-West Hwy., Room 14112 Silver Spring, MD 20910 Tel: 301-713-1677 Ext. 129 Fax: 301-713-1598 E-mail: vincent.zegowitz@noaa.gov

Martin S. Baron VOS Assistant Program Leader National Weather Service, NOAA 1325 East-West Hwy., Room 14108 Silver Spring, MD 20910 Tel: 301-713-1677 Ext. 134 Fax: 301-713-1598 E-mail: martin.baron@noaa.gov

Tim Rulon Communications Program Manager National Weather Service, NOAA 1325 East-West Hwy., Room 14114 Silver Spring, MD 20910 Tel: 301-713-1677 Ext. 128 Fax: 301-713-1598 E-mail: timothy.rulon@noaa.gov marine.weather@noaa.gov

Mary Ann Burke, Editor Mariners Weather Log 6959 Exeter Court, #101 Frederick, MD 21703 Tel and Fax: 301-663-7835 E-mail: wvrs@earthlink.net

Atlantic Ports

Robert Drummond, PMO National Weather Service, NOAA 2550 Eisenhower Blvd, No. 312 P.O. Box 165504 Port Everglades, FL 33316 Tel: 954-463-4271 Fax: 954-462-8963 E-mail: robert.drummond@noaa.gov

Lawrence Cain, PMO National Weather Service, NOAA 13701 Fang Rd. Jacksonville, FL 32218 Tel: 904-741-5186 E-mail: larry.cain@noaa.gov Peter Gibino, PMO, Norfolk NWS-NOAA 200 World Trade Center Norfolk, VA 23510 Tel: 757-441-3415 Fax: 757-441-6051 E-mail: peter.gibino@noaa.gov

James Saunders, PMO National Weather Service, NOAA Maritime Center I, Suite 287 2200 Broening Hwy. Baltimore, MD 21224-6623 Tel: 410-633-4709 Fax: 410-633-4713 E-mail: james.saunders@noaa.gov

PMO, New Jersey National Weather Service, NOAA 110 Lower Main Street, Suite 201 South Amboy, NJ 08879-1367 Tel: 732-316-5409 Fax: 732-316-6543

Tim Kenefick, PMO, New York National Weather Service, NOAA 110 Lower Main Street, Suite 201 South Amboy, NJ 08879-1367 Tel: 732-316-5409 Fax: 732-316-7643 E-mail: timothy.kenefick@noaa.gov

Great Lakes Ports

Amy Seeley, PMO National Weather Service, NOAA 333 West University Dr. Romeoville, IL 60441 Tel: 815-834-0600 Ext. 269 Fax: 815-834-0645 E-mail: amy.seeley@noaa.gov

George Smith, PMO National Weather Service, NOAA Hopkins International Airport Federal Facilities Bldg. Cleveland, OH 44135 Tel: 216-265-2374 Fax: 216-265-2371 E-mail: George.E.Smith@noaa.gov

Gulf of Mexico Ports

John Warrelmann, PMO National Weather Service, NOAA Int'l Airport, Moisant Field Box 20026 New Orleans, LA 70141 Tel: 504-589-4839 E-mail: john.warrelmann@noaa.gov James Nelson, PMO National Weather Service, NOAA Houston Area Weather Office 1620 Gill Road Dickinson, TX 77539 Tel: 281-534-2640 x.277 Fax: 281-337-3798 E-mail: jim.nelson@noaa.gov

Pacific Ports

Derek Lee Loy Ocean Services Program Coordinator NWS Pacific Region HQ Grosvenor Center, Mauka Tower 737 Bishop Street, Suite 2200 Honolulu, HI 96813-3213 Tel: 808-532-6439 Fax: 808-532-5569 E-mail: derek.leeloy@noaa.gov

Robert Webster, PMO National Weather Service, NOAA 501 West Ocean Blvd., Room 4480 Long Beach, CA 90802-4213 Tel: 562-980-4090 Fax: 562-980-4089 Telex: 7402731/BOBW UC E-mail: bob.webster@noaa.gov

Robert Novak, PMO National Weather Service, NOAA 1301 Clay St., Suite 1190N Oakland, CA 94612-5217 Tel: 510-637-2960 Fax: 510-637-2961 Telex: 7402795/WPMO UC E-mail: bob.novak@noaa.gov

Patrick Brandow, PMO National Weather Service, NOAA 7600 Sand Point Way, N.E. Seattle, WA 98115-0070 Tel: 206-526-6100 Fax: 206-526-4571 or 6094 Telex: 7608403/SEA UC E-mail: pat.brandow@noaa.gov

Gary Ennen National Weather Service, NOAA 600 Sandy Hook St., Suite 1 Kodiak, AK 99615 Tel: 907-487-2102 Fax: 907-487-9730 E-mail: w-ar-adq@noaa.gov

Lynn Chrystal, OIC National Weather Service, NOAA



Meteorological Services

Continued from Page 98

Box 427 Valdez, AK 99686 Tel: 907-835-4505 Fax: 907-835-4598 E-mail: w-ar-adz@noaa.gov

Greg Matzen, Marine Program Mgr. W/AR1x2 Alaska Region National Weather Service 222 West 7th Avenue #23 Anchorage, AK 99513-7575 Tel: 907-271-3507 E-mail: greg.matzen@noaa.gov

SEAS Field Representatives

Mr. Robert Decker Seas Logistics 7600 Sand Point Way N.E. Seattle, WA 98115 Tel: 206-526-4280 Fax: 206-525-4281 E-mail: bob.decker@noaa.gov

Mr. Gregg Thomas NOAA-AOML GOOS Center 4301 Rickenbacker Causeway Miami, FL 33149 Tel: 305-361-4348 Fax: 305-361-4366 E-mail: thomas@aoml.noaa.gov

Mr. Robert Benway National Marine Fisheries Service 28 Tarzwell Dr. Narragansett, RI 02882 Tel: 401-782-3295 Fax: 401-782-3201 E-mail: rbenway@whsun1.wh.whoi.edu

Mr. Jim Farrington SEAS Logistics/ A.M.C. 439 WestWork St. Norfolk, VA 23510 Tel: 757-441-3062 Fax: 757-441-6495 E-mail: farrington@aoml.noaa.gov

Mr. Craig Engler Atlantic Oceanographic & Met. Lab. 4301 Rickenbacker Causeway Miami, FL 33149 Tel: 305-361-4439 Fax: 305-361-4366 Telex: 744 7600 MCI E-mail: engler@aoml.noaa.gov

NIMA Fleet Liaisons

Joe Schruender, East Coast Fleet Liaison Christopher G. Janus, West Coast Fleet Liaison ATTN: GIMM (MS D-44) 4600 Sangamore Road Bethesda, MD 20816-5003 Tel: 301-227-3120 Fax: 301-227-4211 E-mail: schruendj@nima.mil, janusc@nima.mil

U.S. Coast Guard AMVER Center

Richard T. Kenney AMVER Maritime Relations Officer United States Coast Guard Battery Park Building New York, NY 10004 Tel: 212-668-7764 Fax: 212-668-7684 Telex: 127594 AMVERNYK E-mail: rkenney@batteryny.uscg.mil

Other Port Meteorological Officers

Australia

Head Office

Marine Observations Unit Bureau of Meteorology 150 Lonsdale Street, 7th Floor Melbourne, VIC 3000 Tel: +613 9669 4651 Fax: +613 9669 4168 E-mail: marine_obs@bom.gov.au

Melbourne

Michael J. Hills, Port Meteorological Agent Victoria Regional Office Bureau of Meteorology 150 Lonsdale Street, 26th Floor Melbourne, VIC 3000 Tel: +613 9669 4982 Fax: +613 9663 4957 E-mail: m.hills@bom.gov.au

Fremantle Malcolm Young, Port Meteorological Agent MalMet Services Pty Ltd Unit 3/76 Gardner Street COMO WA 6152 Tel: +618 9474 1974 Fax: +618 9260 8475 E-mail: malyoung@iinet.net.au

Sydney Captain Einion E. (Taffy) Rowlands, PMA NSW Regional Office Bureau of Meteorology, Level 15 300 Elizabeth Street Sydney NSW 2000 Tel:+612 9296 1547 Fax: +612 9296 1648 E-mail: e.rowlands@bom.gov.au

Canada

Randy Sheppard, PMO Environment Canada 45 Alderney Drive, 16th Floor Dartmouth, Nova Scotia B2Y 2N6 902-426-6703 E-mail: randy.sheppard@ec.gc.ca

Jack Cossar, PMO Environment Canada Bldg. 303, Pleasantville P.O. Box 21130, Postal Station "B" St. John's, Newfoundland A1A 5B2 Tel: 709-772-4798 E-mail: jack.cossar@ec.gc.ca

Michael Riley, PMO Environment Canada Pacific and Yukon Region Suite 700, 1200 W. 73rd Avenue Vancouver, British Columbia V6P 6H9 Tel: 604-664-9136 Fax: 604-664-9195 E-mail: Mike.Riley@ec.gc.ca

Ron Fordyce, Supt. Marine Data Unit Rick Shukster, PMO Roland Kleer, PMO Environment Canada Port Meteorological Office 100 East Port Blvd. Hamilton, Ontario L8H 7S4 Tel: 905-312-0900 Fax: 905-312-0730 E-mail: ron.fordyce@ec.gc.ca

China

YU Zhaoguo Shanghai Meteorological Bureau 166 Puxi Road Shanghai, China

Denmark

Commander Lutz O. R. Niegsch PMO, Danish Meteorological Inst. Lyngbyvej 100, DK-2100 Copenhagen, Denmark Tel: +45 39157500 Fax: +45 39157300

United Kingdom

Headquarters Capt. E. J. O'Sullivan Marine Observations Manager Met. Office - Observations Voluntary (Marine) Scott Building Eastern Road

Continued from Page 99

Bracknell, Berkshire RG12 2PW Tel: +44-1344 855654 Fax: +44-1344 855921 Telex: 849801 WEABKA G

Bristol Channel Captain Austin P. Maytham, PMO P.O. Box 278, Companies House CrownWay, Cardiff CF14 3UZ Tel: + 44 029 2202 142223 Fax: +44 029 2022 5295

East England Captain John Steel, PMO Customs Building, Albert Dock Hull HU1 2DP Tel: +44 01482 320158 Fax: +44 01482 328957

Northeast England Captain Gordon Young, PMO Able House, Billingham Reach Ind. Estate Billingham, Cleveland TS23 IPX Tel: +44 0642 560993 Fax:+44 0642 562170

Northwest England Colin B. Attfield, PMO Room 331, Royal Liver Building Liverpool L3 1JH Tel:+44 0151 236 6565 Fax: +44 0151 227 4762

Scotland and Northern Ireland Captain Peter J. Barratt, PMO Navy Buildings, Eldon Street Greenock, Strathclyde PA16 7SL Tel: +44 01475 724700 Fax: +44 01475 892879

Southeast England Captain Harry H. Gale, PMO Trident House, 21 Berth, Tilbury Dock Tilbury, Essex RM18 7HL Tel: +44 01385 859970 Fax: +44 01375 859972

Southwest England Captain James M. Roe, PMO 8 Viceroy House, Mountbatten Business Centre Millbrook Road East Southampton SO15 IHY Tel: +44 023 8022 0632 Fax: +44 023 8033 7341

France

Yann Prigent, PMO Station Mét., Noveau Semaphore Quai des Abeilles, Le Havre Tel: +33 35422106 Fax: +33 35413119



Meteorological Services

P. Coulon Station Météorologique de Marseille-Port 12 rue Sainte Cassien 13002 Marseille Tel: +33 91914651 Ext. 336

Germany

Volker Weidner, PMO Deutscher Wetterdienst Met. Hafendienst Postfach 70 04 21 22004 Hamburg Tel: 040 3190 8826

Volker Weidner, PMO Peter Gollnow, PMO Horst von Bargen, PMO Deutscher Wetterdienst Jenfelder Allee 70a 22043 Hamburg Tel: +49 40 66901411 Fax: +49 40 66901496 E-mail: pmo@dwd.de

Henning Hesse, PMO Deutscher Wetterdienst An de Neuen Schleuse 27570 Bremerhaven Tel: +49 471 7004018 Fax: +49 471 7004017 E-mail: pmo@dwd.de

Ulrich Ranke, PMO Deutscher Wetterdienst Flughafendamm 45 28199 Bremen Tel: +49 421 5372163 Fax: +49 421 5372166 E-mail: pmo@dwd.de

Christel Heidner, OMP Christine Bergs, PMO Deutscher Wetterdienst Seestr. 15a 18119 Rostock Tel: +49 381 5438830 Fax: +49 381 5438863 E-mail: pmo@dwd.de

Greece

George E. Kassimidis, PMO Port Office, Piraeus Tel: +301 921116 Fax: +3019628952

Hong Kong

C. F. Wong, PMO Hong Kong Observatory 134A Nathan Road Kowloon, Hong Kong Tel: +852 2926 3113 Fax: +852 2311 9448 E-mail: hkopmo@hko.gcn.gov.hk

Israel

Hani Arbel, PMO Haifa Port Tel: 972 4 8664427

Aharon Ofir, PMO Marine Department Ashdod Port Tel: 972 8 8524956

Japan

Headquarters

Marine Met. Div., Marine Dept. Japan Meteorological Agency 1-34 Otemachi, Chiyoda-ku Tokyo, 100 Japan Fax: 03-3211-6908

Port Meteorological Officer Kobe Marine Observatory 14-1, Nakayamatedori-7-chome Chuo-ku, Kobe, 650 Japan Fax: 078-361-4472

Port Meteorological Officer Nagoya Local Meteorological Obs. 2-18, Hiyori-cho, Chikusa-ku Nagoya, 464 Japan Fax: 052-762-1242

Port Meteorological Officer Yokohama Local Met. Observatory 99 Yamate-cho, Naka-ku, Yokohama, 231 Japan Fax: 045-622-3520

Kenya

Ali J. Mafimbo, PMO PO Box 98512 Mombasa, Kenya Tel: +254 1125685 Fax: +254 11433440

Malaysia

NG Kim Lai Assistant Meteorological Officer Malaysian Meteorological Service Jalan Sultan, 46667 Petaling Selangor, Malaysia

Mauritius

Mr. S Ragoonaden Meteorological Services St. Paul Road, Vacoas, Mauritius Tel: +230 6861031 Fax: +230 6861033



Meteorological Services

Continued from Page 100

Netherlands

Jan Schaap, PMO KNMI, Afd. WM/OW Port Meteorological Office Postbus 201 3730 AE De Bilt, Netherlands Tel: +3130-2206391 Fax: +3130-2210849 E-mail: jan.schaap@knmi.nl

New Zealand

Julie Fletcher, MMO MetService New Zealand Ltd. P.O. Box 722 Wellington, New Zealand Tel: +644 4700789 Fax: +644 4700772

Norway

Tor Inge Mathiesen, PMO Norwegian Meteorological Institute Allegaten 70, N-5007 Bergen, Norway Tel: +475 55236600 Fax: +475 55236703

Poland

Jozef Kowalewski,PMO Institute of Meteorology and Water Mgt. Maritime Branch ul.Waszyngtona 42, 81-342 Gdynia Poland Tel: +4858 6205221 Fax: +4858 6207101 E-mail: kowalews@stratus/imgw.gdynia.pl

Saudi Arabia

Mahmud Rajkhan, PMO National Met. Environment Centre Eddah Tel:+ 9662 6834444 Ext. 325

Singapore

Edmund Lee Mun San, PMO Meteorological Service, PO Box 8 Singapore Changi Airport Singapore 9181

Tel: +65 5457198 Fax: +65 5457192

South Africa

C. Sydney Marais, PMO c/o Weather Office Capt Town International Airport 7525 Tel: + 2721-934-0450 Ext. 213 Fax: +2721-934-3296

Gus McKay, PMO Meteorological Office Durban International Airpot 4029 Tel: +2731-422960 Fax: +2731-426830

Mnikeli Ndabambi Assistant Director, Meteorological Training South African Weather Bureau Tel: +2712-309-3090 Fax: +2712-323-4518 E-mail: mnikeli@weathersa.co.za

Sweden

Morgan Zinderland SMHI S-601 76 Norrköping, Sweden

Meteorological Services - Forecasts

Headquarters

Marine Weather Services Program Manager National Weather Service 1325 East-West Highway, Room 14126 Silver Spring, MD 20910 Tel: 301-713-1677 x. 126 Fax: 301-713-1598 E-mail: laura.cook@noaa.gov

Richard May Assistant Marine Weather Services Program Manager National Weather Service 1325 East-West Highway, Room 14124 Silver Spring, MD 20910 Tel: 301-713-1677 x. 127 Fax: 301-713-1598 E-mail: richard.may@noaa.gov

U.S. NWS Offices

Atlantic & Eastern Pacific Offshore & High Seas

David Feit National Centers for Environmental Prediction Marine Prediction Center Washington, DC 20233 Tel: 301-763-8442 Fax: 301-763-8085

Tropics

Chris Burr National Centers for Environmental Prediction Tropical Prediction Center 11691 Southwest 17th Street Miami, FL 33165 Tel: 305-229-4433 Fax: 305-553-1264 E-mail: burr@nhc.noaa.gov

Central Pacific High Seas

Tim Craig National Weather Service Forecast Office 2525 Correa Road, Suite 250 Honolulu, HI 96822-2219 Tel: 808-973-5280 Fax: 808-973-5281 E-mail: timothy.craig@noaa.gov

Alaska High Seas

Dave Percy National Weather Service 6930 Sand Lake Road Anchorage, AK 99502-1845 Tel: 907-266-5106 Fax: 907-266-5188

Coastal Atlantic

John W. Cannon National Weather Service Forecast Office P.O. Box 1208 Gray, ME 04039 Tel: 207-688-3216 E-mail: john.w.cannon@noaa.gov

Mike Fitzsimmons National Weather Service Office 810 Maine Street Caribou, ME 04736 Tel: 207-498-2869 Fax: 207-498-6378 E-mail: mikefitzsimmons@noaa.gov

Tom Fair/Frank Nocera National Weather Service Forecast Office

Meteorological Services

Continued from Page 101

445 Myles Standish Blvd. Taunton, MA 02780 Tel: 508-823-1900 E-mail: thomas.fair@noaa.gov; frank.nocera@noaa.gov

Ingrid Amberger National Weather Service Forecast Office 175 Brookhaven Avenue Building NWS #1 Upton, NY 11973 Tel: 516-924-0499 (0227) E-mail: ingrid.amberger@noaa.gov

James A. Eberwine National Weather Service Forecast Office Philadelphia 732 Woodlane Road Mount Holly, NJ 08060 Tel: 609-261-6600 ext. 238 E-mail: james.eberwine@noaa.gov

Dewey Walston National Weather Service Forecast Office 44087 Weather Service Road Sterling, VA 20166 Tel: 703-260-0107 E-mail: dewey.walston@noaa.gov

Brian Cullen National Weather Service Office 10009 General Mahone Hwy. Wakefield, VA 23888-2742 Tel: 804-899-4200 ext. 231 E-mail: brian.cullen@noaa.gov

Mike Colby National Weather Service Office 53 Roberts Road Newport, NC 28570 Tel: 919-223-5737 E-mail: michael.colby@noaa.gov

Doug Hoehler National Weather Service Forecast Office 2015 Gardner Road Wilmington, NC 28405 Tel: 910-762-4289 E-mail: douglas.hoehler@noaa.gov

Stephanie Fauver National Weather Service Office 5777 South Aviation Avenue Charleston, SC 29406-6162 Tel: 843-744-0303 ext. 6 E-mail: stephanie.fauver@noaa.gov

Andrew Shashy National Weather Service Forecast Office 13701 Fang Road Jacksonville, FL 32218 Tel: 904-741-5186



Randy Lascody National Weather Service Office 421 Croton Road Melbourne, FL 32935 Tel: 407-254-6083

Michael O'Brien National Weather Service Forecast Office 11691 Southwest 17 Street Miami, FL 33165-2149 Tel: 305-229-4525

Great Lakes

Daron Boyce, Senior Marine Forecaster National Weather Service Forecast Office Hopkins International Airport Cleveland, OH 44135 Tel: 216-265-2370 Fax: 216-265-2371

Tom Paone National Weather Service Forecast Office 587 Aero Drive Buffalo, NY 14225 Tel: 716-565-0204 (M-F 7am-5pm)

Tracy Packingham National Weather Service Office 5027 Miller Trunk Hwy. Duluth, MN 55811-1442 Tel: 218-729-0651 E-mail: tracy.packingham@noaa.gov

Dave Guenther National Weather Service Office 112 Airport Drive S. Negaunee, MI 49866 Tel: 906-475-5782 ext. 676 E-mail: dave.gunther@noaa.gov

Terry Egger National Weather Service Office 2485 S. Pointe Road Green Bay, WI 54313-5522 Tel: 920-494-5845 E-mail: teriegger@noaa.gov

Robert McMahon National Weather Service Forecast Office Milwaukee N3533 Hardscrabble Road Dousman, WI 53118-9409 Tel: 414-297-3243 Fax: 414-965-4296 E-mail: robert.mcmahon@noaa.gov

Tim Seeley National Weather Service Forecast Office 333 West University Drive Romeoville, IL 60446 Tel: 815-834-0673 ext. 269 E-mail: tim.seeley@noaa.gov Bob Dukesherer National Weather Service Office 4899 S. Complex Drive, S.E. Grand Rapids, MI 49512-4034 Tel: 616-956-7180 or 949-0643 E-mail: bob.dukesherer@noaa.gov

John Boris National Weather Service Office 8800 Passenheim Hill Road Gaylord, MI 49735-9454 Tel: 517-731-3384 E-mail: john.boris@noaa.gov

Bill Hosman National Weather Service Forecast Office 9200 White Lake Road White Lake, MI 48386-1126 Tel: 248-625-3309 Fax: 248-625-4834 E-mail: jeff.boyne@noaa.gov

Coastal Gulf of Mexico

Constantine Pashos National Weather Service Forecast Office 2090 Airport Road New Braunfels, TX 78130 Tel: 210-606-3600

Len Bucklin National Weather Service Forecast Office 62300 Airport Road Slidell, LA 70460-5243 Tel: 504-522-7330

Steve Pfaff, Marine Focal Point National Weather Service Forecast Office 300 Pinson Drive Corpus Christi, TX 78406 Tel: 512-289-0959 Fax: 512-289-7823

Rick Gravitt National Weather Service Office 500 Airport Blvd., #115 Lake Charles, LA 70607 Tel: 318-477-3422 Fax: 318-474-8705 E-mail: richard.gravitt@noaa.gov

Eric Esbensen National Weather Service Office 8400 Airport Blvd., Building 11 Mobile, AL 36608 Tel: 334-633-6443 Fax: 334-607-9773

Paul Yura National Weather Service Office 20 South Vermillion Brownsville, TX 78521

Brian Kyle National Weather Service Office



Meteorological Services

Continued from Page 102

Houston 1620 Gill Road Dickenson, TX 77539 Tel: 281-337-5074 Fax: 281-337-3798

Greg Mollere, Marine Focal Point National Weather Service Forecast Office 3300 Capital Circle SW, Suite 227 Tallahassee, FL 32310 Tel: 904-942-8999 Fax: 904-942-9396

Dan Sobien National Weather Service Office Tampa Bay 2525 14th Avenue SE Ruskin, FL 33570 Tel: 813-645-2323 Fax: 813-641-2619

Scott Stripling, Marine Focal Point National Weather Service Office Carr. 190 #4000 Carolina, Puerto Rico 00979 Tel: 787-253-4586 Fax: 787-253-7802 E-mail: scott.stripling@noaa.gov

Coastal Pacific

William D. Burton National Weather Service Forecast Office Bin C15700 7600 Sand Point Way NE Seattle, WA 98115 Tel: 206-526-6095 ext. 231 Fax: 206-526-6094

Stephen R. Starmer National Weather Service Forecast Office 5241 NE 122nd Avenue Portland, OR 97230-1089 Tel: 503-326 2340 ext. 231 Fax: 503-326-2598

Rick Holtz National Weather Service Office 4003 Cirrus Drive Medford, OR 97504 Tel: 503-776-4303 Fax: 503-776-4344 E-mail: rick.holtz@noaa.gov

John Lovegrove National Weather Service Office 300 Startare Drive Eureka, CA 95501 Tel: 707-443-5610 Fax: 707-443-6195

Jeff Kopps National Weather Service Forecast Office 21 Grace Hopper Avenue, Stop 5 Monterey, CA 93943-5505 Tel: 408-656-1717 Fax: 408-656-1747

Chris Jacobsen National Weather Service Forecast Office 520 North Elevar Street Oxnard, CA 93030 Tel: 805-988-6615 Fax: 805-988-6613

Don Whitlow National Weather Service Office 11440 West Bernardo Ct., Suite 230 San Diego, CA 92127-1643 Tel: 619-675-8700 Fax: 619-675-8712

Andrew Brewington National Weather Service Forecast Office 6930 Sand Lake Road Anchorage, AK 95502-1845 Tel: 907-266-5105

Dave Hefner National Weather Service Forecast Office Intl. Arctic Research Ctr. Bldg./UAF P.O. Box 757345 Fairbanks, AK 99701-6266 Tel: 907-458-3700 Fax: 907-450-3737

Aimee Devaris National Weather Service Forecast Office 8500 Mendenhall Loop Road Juneau, AK 99801 Tel and Fax: 907-790-6827

Tom Tarlton Guam Tel: 011-671-632-1010 E-mail: thomas.tarlton@noaa.gov&

United States Government INFORMATION	Credit card orders are welcome!
Order Processing Code:	Fax your orders (202) 512-2250
* 5862	Phone your orders (202) 512-1800
YES, please send subscriptions	s to:
Mariners Weather Lo	og (MWL) at \$14.00 (\$17.50 foreign) per year (3 issues).
The total cost of my order is \$	For privacy protection, check the box below:
Price includes regular shipping & handling and is subject to change.	Do not make my name available to other mailers
	Check method of payment:
Name or title (Please type or print)	Check payable to: Superintendent of Documents
Company name Room, floor, suite	
Street address	
/ /	VISA MasterCard Discover
City State Zip code+4	
Daytime phone including area code	(expiration date)
Purchase order number (optional)	Authorizing signature 12/97
Mail to: Superintendent of Documents, PC	

Important: Please include this completed order form with your remittance. Thank you for your order!

U.S. Department of Commerce National Oceanic and Atmospheric Administration 1315 East-West Highway Distribution Unit Silver Spring, MD 20910

Attn: Mariners Weather Log

Address Correction Requested OFFICIAL BUSINESS PENALTY FOR PRIVATE USE \$300 Special Standard Rate

In this Issue:

Our Earth and Our Sky—NOAA Celebrates 30 Years of Service 4
Idaho Was the Worst Loss of 1897 20
Marine Effects of the Memorial Day 2000 Storm in Virginia and the Northern Outer Banks of North Carolina